


Mt Gilead Biodiversity Certification Assessment Report & Biocertification Strategy

Final Report to Minister

Prepared for Mt Gilead Pty Ltd and Mr & Mrs Dzwonnik

2 July 2018



DOCUMENT TRACKING

Item	Detail				
Project Name	Mt Gilead – Biodiversity Certification Assessment and Biodiversity Strategy				
Project Number	14SUTPLA-0013				
Project Manager	Robert Humphries 8536 8620 Suite 2, 668-672 Old Princes Highway, Sutherland NSW 2232				
Prepared by	Enhua Lee, Bruce Mullins, Joanne Daly, Deanne Hickey, Robert Humphries				
Reviewed by	Robert Humphries				
Approved by	Robert Humphries				
Status	Final Report to Minister				
Version Number	11				
Last saved on	2 July 2018				
Cover photos	Mt Gilead from a hill in the north west of the BCAA looking to the south east. Photo by ELA May 2015				

This report should be cited as 'Eco Logical Australia ELA 2018. *Mt Gilead – Biodiversity Certification Assessment Report and Biocertification Strategy, Final Report to Minister, July 2018.* Prepared for Mt Gilead Pty Ltd and Mr & Mrs Dzwonnik.

ACKNOWLEDGEMENTS

This document has been prepared by Eco Logical Australia Pty Ltd with support from Darryl Kite of Old Mill Properties Pty. Ltd and Mark Anderson and Daniel Nay of Lendlease Communities (Mt Gilead) Pty Ltd

Disclaimer

Eco Logical Australia Pty Ltd accepts no liability or responsibility whatsoever for or in respect of any use of or reliance upon this report and its supporting material by any third party. Information provided is not intended to be a substitute for site specific assessment or legal advice in relation to any matter. Unauthorised use of this report in any form is prohibited.

This document may only be used for the purpose for which it was commissioned and in accordance with the contract between Ecc Logical Australia Pty Ltd, Mt Gilead Pty Ltd and S. And A. Dzwonnik. The scope of services was defined in consultation with Mi Gilead Pty Ltd, by time and budgetary constraints imposed by the client, and the availability of reports and other data on the subject area. Changes to available information, legislation and schedules are made on an ongoing basis and readers should obtain up tc date information.

Contents

List of	f figures	iv
Execu	itive Summary	xi
1	Preamble	1
1.1	Project background	1
1.2	Description of project timelines, management and governance	2
1.3	Community Consultation and Stakeholder Engagement	2
1.4	Biodiversity certification assessment area and proposal	2
1.5	Biocertification Assessment Process and Implications	5
1.6	Assessment Methodology/Consultation with the OEH	6
2	Biodiversity Values Assessment Report– methodology and results	12
2.1	Methods	12
2.1.1	Literature and data review	12
2.1.2	Biometric vegetation types, condition and threatened status	21
2.1.3	Determination of species credit species requiring survey	23
2.1.4	Field assessment	25
2.2	Results	33
2.2.1	Vegetation types and condition	33
2.2.2	Flora species	33
2.2.3	Fauna species	33
2.2.4	Red flags	34
3	More Appropriate Local Data used in the Biocertification Assessment	
4	Biocertification Credit Assessment	
4.1	Biodiversity certification assessment area	38
4.2	Vegetation mapping and zones	
4.3	Transect/Plot data and site value scores	42
4.4	Landscape Score	43
4.4.1	Percent Native Vegetation Cover Score	
4.4.2	Connectivity Value	44
4.4.3	Adjacent Remnant Area	45
4.5	Red Flags	48
4.6	Indirect Impacts	49
4.7	Buffers on Red flag areas	50
4.8	Credit Calculations	53
4.8.1	Ecosystem Credits	53

4.8.2	Species credits	53
5	Red Flag Variation Request	55
5.1	Impact on Red Flagged Areas	55
5.2	Red Flag Variation Criteria	58
5.2.1	Avoiding and Minimising Impacts on Red Flags (Criteria 2.4.1 of the BCAM)	58
5.2.2	Assessment criteria for red flag areas that contain CEECs (Criteria 2.4.2 of the BCAM).	59
5.2.3 signific	Additional Assessment criteria for areas with regional or state biodiversity cons cance (Criteria 2.4.4)	
6	Biocertification Strategy	
6.1	Land proposed for biodiversity certification	
6.2	Land proposed for biodiversity conservation	
6.3	Proposed conservation measures	
6.4	Existing management obligations	74
6.5	Any person or body proposed as a 'party' to the biodiversity certification	74
6.5.1	Timing of credit retirement	75
6.6	Is an Improve or Maintain Outcome Achieved?	
6.7	Statement of commitments	
Refere	ences	81
Apper	ndix A: Project Staff CVs	83
Apper	ndix B: Planning proposal application	
Apper	ndix C: Response to submissions report	
Apper	ndix D: Threatened species likelihood tables and assessment of candidate species	100
	ndix E: Supplementary Green and Golden Bell Frog and Myotis breeding ys	
Apper	ndix F: Vegetation type profiles	116
Apper	ndix G: Flora species recorded in Biometric plots	120
Apper	ndix H: Fauna species recorded in BCAA	121
Apper	ndix I: 2013 Anabat results	124
Apper	ndix J: Transect/plot data	136
Apper	ndix K: Macarthur Onslow – Mt Gilead Biobank Site Credit Assessment Report	139
Apper	ndix L: Noorumba – Mt Gilead Biobank Site Credit Assessment Report	143

List of figures

Figure 1: Regional location of the Mt Gilead Biodiversity Certification Assessment Area
Figure 2: Land Zoning Map (Source CCC 2015)9
Figure 3: Mt Gilead Biodiversity Certification Assessment Area and location of existing conservation areas (two proposed Biobank sites within the BCAA), and potential Biobank sites outside the BCAA
Figure 4: Proposed development / land use within the BCAA11
Figure 5: Threatened flora records within 5km of the BCAA (Source Atlas of NSW Wildlife and ELA, unpublished)
Figure 6: Threatened species credit fauna records within 5km of the BCAA (Source Atlas of NSW Wildlife and ELA, unpublished)
Figure 7: Threatened ecosystem credit fauna records within 5km of the BCAA (Source Atlas of NSW Wildlife and ELA, unpublished)
Figure 8: Previous flora and fauna species survey effort in the BCAA as part of rezoning process (ELA 2014)
Figure 9: Indicative Biometric vegetation types in the BCAA based on ELA (2014)22
Figure 10: Regional records of Koala and potential movement corridors around the BCAA28
Figure 11: Assumed Koala habitat and records within the BCAA29
Figure 12: Validated Biometric Vegetation Types in BCAA and location of plots used in credit calculations
Figure 13: Combined threatened flora survey effort and plots for rezoning, biocertification and EPBC Act assessments
Figure 14: Combined threatened fauna survey effort for rezoning, biocertification and EPBC Act assessments
Figure 15: Red flag vegetation within the BCAA
Figure 16: Assessment circle46
Figure 17: Connectivity47
Figure 18: Impacted Red Flag vegetation51
Figure 19: Buffers to areas of conserved red flag vegetation52
Figure 20: Impacted, conserved and retained red flag vegetation57
Figure 21: 'Region' derived from adjacent CMA subregions
Figure 22: Regional distribution of red flag vegetation/CEECs67

Figure 23: Native vegetation extent	70
Figure 24: Management actions within land proposed for conservation measures	76
Figure 25: Development stages for certified land	78

List of tables

Table 1: Biometric vegetation types and their conservation status in the BCAA 5
Table 2: Proposed biocertification land uses in the BCAA
Table 3: Previous survey effort and results for validating vegetation communities present and for threatened flora and fauna species 15
Table 4: Vegetation communities and equivalent Biometric vegetation types in the BCAA and relationship to threatened ecological communities 21
Table 5: Vegetation zones in the BCAA, plot requirements, and plots completed
Table 6: Land use breakdown
Table 7: Area of vegetation within the BCAA 39
Table 8: Area of vegetation zones assessed within the BCAA 40
Table 9: Site value scores allocated to each vegetation zone 42
Table 10: Native vegetation cover in assessment circle 44
Table 11: Connectivity scores allocated for the assessment
Table 12: Impacts to red flagged vegetation49
Table 13: Final ecosystem credit results 54
Table 14: Final species credit results
Table 15: Impacted red flag vegetation
Table 16: Criteria satisfied by CEEC red flag areas60
Table 17: Red Flagged CEECs on development and conservation land and proportion of red flagged CEECs impacted relative to conserved
Table 18: Relative abundance of red flag vegetation/CEECs in surrounding regions
Table 19: Percent remaining of each vegetation type/CEEC68
Table 20: Native vegetation cover of CMA subregions 69
Table 21: Summary of ecosystem credit surplus/deficit
Table 22: Summary of species credit surplus/deficit
Table 23: Staging of development and retirement of ecosystem credits 77
Table 24: Staging of development and retirement of species credits

Abbreviations

Abbreviation	Description
ARA	Adjacent Remnant Area
APZ	Asset Protection Zone
AW	Alluvial Woodland
BAR	Biodiversity Assessment Report
BCAA	Biodiversity Certification Assessment Area
BBAM 2014	Biobanking Assessment Methodology 2014
BCAM	Biodiversity Certification Assessment Methodology
BCS	Biodiversity Certification Strategy
BVT	Biometric vegetation type
CCC	Campbelltown City Council
CCPD	Canopy cover projection density
CEEC	Critically Endangered Ecological Community
CMA	Catchment Management Authority
CPSWSGTF	Cumberland Plain Shale Woodlands and Shale-Gravel Transition Forest
CPW	Cumberland Plain Woodland
DEC	NSW Department of Environment and Conservation (now OEH)
DECC	NSW Department of Environment and Climate Change (now OEH)
DECCW	NSW Department of Environment, Climate Change and Water (now OEH)
DoTEE	Commonwealth Department of the Environment and Energy
DPE	NSW Department of Planning and Environment (formerly NSW Department of Planning)
EEC	Endangered Ecological Community
ELA	Eco Logical Australia Pty Ltd
EP&A Act	NSW Environmental Planning and Assessment Act 1979
EPBC Act	Commonwealth Environment Protection and Biodiversity Conservation Act 1999
IoM	Improve or Maintain
JBA	JBA Urban Planning Consultants
LEP	Local Environment Plan
LGA	Local Government Area
LG Act	NSW Local Government Act 1993

Abbreviation	Description
Lendlease Communities	Lendlease Communities (Mt Gilead) Pty Ltd
MALD	More appropriate local data
MDP	Metropolitan Development Program
MNES	Matters of National Environmental Significance (EPBC Act)
Mt Gilead	Mt Gilead Pty Ltd
NPW Act	NSW National Parks and Wildlife Act 1974
NPWS	NSW National Parks and Wildlife Service (now part of OEH)
NSW	New South Wales
OEH	NSW Office of Environment and Heritage (formerly DECCW, DECC, DEC)
Old Mill Properties	Old Mill Properties Pty Ltd
PCL	Priority Conservation Lands
RF	Riparian Forest
RFEF	River Flat Eucalypt Forest
SCKHCS	South Campbelltown Koala Habitat Connectivity Study
SEPP 44	State Environmental Planning Policy No 44 – Koala Habitat Protection
SSTF	Shale Sandstone Transition Forest
TSC Act	NSW Threatened Species Conservation Act 1995

Definitions

The following table provides definitions for the terminology used in biocertification assessments. Where these terms have been used in the report they have been included in 'quotation marks'.

For this assessment, an additional term, 'retained land – existing conservation measures' has been included. This is to distinguish areas of retained land where two Biobank sites will be registered prior to this application for biodiversity certification being determined.

Definition	Description
Area of High Biodiversity Conservation Value	As described under Section 2.3 of the BCAM. Areas include critically endangered and endangered ecological communities (CEEC and EEC) not in low condition, threatened species that cannot withstand further loss, areas of vegetation that have regional or state conservation significance, and state and regional biodiversity corridors. Also termed Red Flags.
Biodiversity Certification Assessment Area	As described in the BCAM, it includes land where certification is proposed to be conferred and any surrounding or adjacent land. Surrounding and adjacent land may be proposed for biodiversity conservation, or neither certification or development (Retained Land).
Conservation Area	Land that is proposed for conservation measures.
Conservation Measures	The range of measures identified in Section 126L of the TSC Act
Credit Discounting	Applies where there are existing legal obligations to undertake conservation management actions on land.
Development Area	Land within the Biodiversity Certification area that is proposed for development
Ecosystems Credit	As described under the BCAM, the class of credit for biodiversity certification that are generated for conservation measures or required for the land proposed for certification. Ecosystem credits are also generated for some threatened species that are assumed to be present based on the location of the site and the vegetation types present.
Low Condition	As described in Section 2.3 of the BCAM. To meet the 'low condition' threshold a number of criteria described in the method must be met, including <50% of the lower benchmark value of over-story percent cover for the relevant vegetation type or native vegetation with a site value score of less than 34 (Site value score is described in Section 3.6.2 of the BCAM).
Managed and Funded Conservation Measure	As described under Section 8.1.1 of the BCAM. Examples include entering into a Biodiversity Banking Agreement with respect to the land under Part 7A of the TSC Act and the reservation of land under the <i>National Parks and Wildlife Act 1974</i> (NPW Act).
Managed Conservation Measure	As described under Section 8.1.2 of the BCAM. Examples include entering into a conservation agreement under Division 12, Part 4 of the NPW Act and entering into a planning agreement under the EP&A Act that makes provision for development contributions to be used for or applied towards the conservation or enhancement of the natural environment.
Moderate-Good Condition	As described in Section 2.3 of the BCAM. Any vegetation that is not in 'low condition' is in 'moderate to good' condition

Definition	Description
More appropriate local data	As described in 3.4 of the BCAM, the Director General may certify that more appropriate local data can be used instead of the data in the Vegetation Benchmark Database, where local data more accurately reflects local environmental conditions.
Planning Instrument Conservation Measure	As described under 8.1.3 of the BCAM. Application of this measure requires a number of conditions to be met that are described under the relevant Section of the method.
Biometric vegetation type	A plant community classification system used in BioMetric Tools, including the BioBanking Tool, Biodiversity Certification Tool and Property Vegetation Planning Tool
Red Flags	As described in Section 2.3 of the BCAM. See 'Areas of High Biodiversity Conservation Value above.
Retained Land	Land within the Biodiversity Certification Assessment Area that is not land proposed for biodiversity certification or subject to proposed conservation measures.
Retained Land – existing conservation measures	Land within the Biodiversity Certification Assessment Area that is not land proposed for biodiversity certification or subject to proposed conservation measures, but which overlaps with the two Biobank sites that will be registered prior to this application for biodiversity certification being determined.
Species credit	As described in the BCAM, the class of credits for biodiversity certification that are generated for a conservation measure or are required for the land proposed for certification

Executive Summary

Eco Logical Australia Pty Ltd (ELA) was commissioned by Old Mill Properties Pty Ltd (Old Mill Properties), on behalf of Mt Gilead Pty Ltd (Mt Gilead) and Lendlease Communities (Mt Gilead) Pty Ltd (Lendlease Communities) on behalf of S. and A. Dzwonnik to undertake a Biodiversity Certification Assessment and prepare a Biodiversity Certification Strategy (BCS) for a proposed residential development at Appin Road, Gilead. The purpose of the assessment is to obtain '*biodiversity certification*' of land proposed for residential development and associated infrastructure from the Minister for the Environment. Biocertification is conferred by the Minister if the '*conservation measures*' proposed in the biocertification application result in an overall '*improvement or maintenance*' in biodiversity values.

The 'Biodiversity Certification Assessment Area' (BCAA) defined for the study encompasses a total area of 208.89 ha and includes 29.64 ha of native vegetation communities comprising three Biometric vegetation types (BVTs). These BVTs form components of the vegetation communities, Cumberland Plain Woodland (CPW) and Shale Sandstone Transition Forest (SSTF), which are listed as critically endangered ecological communities (CEECs) under the NSW *Threatened Species Conservation Act 1995* (TSC Act) and *Commonwealth Environment Protection and Biodiversity Conservation Act* (EPBC Act) 1999, and River-Flat Eucalypt Forest (RFEF) which is listed as an endangered ecological community (EEC) under the TSC Act. The remaining 179.25 ha of the assessment area is exotic vegetation and cleared land.

Whilst a number of threatened flora and fauna species have been recorded near or within the assessment area, only one vulnerable species, *Phascolarctos cinereus* (Koala), requires specific assessment under the BCAM for impacts to habitat. Koala is classified as a '*species credit*' species and impacts to these species cannot be assessed by the vegetation types. Koala has been 'assumed' to be present for impact assessment purposes based on the presence of suitable browse species and records within and adjacent to the assessment area. Similarly, '*expert reports*' have been prepared stating that Koala is also is likely to occur in the two proposed Biobank sites that have been submitted to the Office of Environment and Heritage (OEH) for registration as 'existing conservation measures'. For the purposes of this assessment, these biobank sites are located within '*retained land – existing conservation measures*' in the BCAA.

The BCAA and proposed impacts are described in **Section 1**. The biodiversity values of the BCAA are described in the Biodiversity Assessment Report (BAR) in **Section 2**. Explanation for data used in the assessment is provided in **Section 3**. The credit calculations and strategy for achieving an 'improve or maintain' outcome are provided in **Sections 4** and **6** respectively.

The application for Biodiversity Certification was publicly exhibited by Campbelltown City Council (CCC or Council) between 12 December 2017 and 31 January 2018 in accordance with s126N of the TSC Act. Nineteen (19) submissions were received. This assessment report and credit calculations have been updated in light of these submissions and minor amendments to the proposed development layout.

The application proposes to directly impact 165.55 ha of the assessment area of which 10.79 ha is mapped as native vegetation and threatened species habitat, and includes 1.37 ha of a CEEC (SSTF) in moderate to good condition and 0.12 ha of CPW within a riparian buffer which are categorised as a '*red flag area*' or '*area of high biodiversity conservation value*' by the BCAM.

Impacts to red flag areas that cannot be avoided require a 'variation' approval from the Minister that addresses specific red flag viability criteria before Biocertification can be conferred. A request for a red

flag variation is included in **Section 5**. The remaining areas to be impacted are not 'areas of high biodiversity conservation value', or are cleared of native vegetation.

The application proposes to permanently protect and manage for conservation, 3.61 ha of lands in the BCAA (2.67 ha of which will generate credits, the remaining area being a red flag vegetation conservation area buffer) which are proposed to be conserved as a Council Bushland Reserve registered as a biobank site. These lands will be transferred to Campbelltown City Council (CCC) by 2025. This land will be categorised as 'Community Land - Natural Areas' under the *Local Government Act* 1993 and will be subject to a Plan of Management and the management requirements of a registered Biobank site. In addition to this proposed conservation measure, 18.88 ha of land within the BCAA will be protected and managed for conservation in two Biobank sites (the Noorumba-Mt Gilead and Macarthur-Onslow Mt Gilead Biobank Sites). Mt Gilead will initially manage both biobank sites, with the Noorumba-Mt Gilead Biobank site proposed to be transferred to CCC by 2025 as an addition to the recently registered Noorumba Reserve Biobank site. These Biobank sites are located in *'retained land – existing conservation measures*'. The Biobank sites together include 4.65 ha of CPW (and restoration of a further 1.64 ha), 8.16 ha of SSTF (and restoration of a further 3.8 ha), and 0.44 ha of RFEF, as well as 18.69 ha of existing (13.25 ha) and restored (5.44 ha) habitat for Koala. Conservation management (removal of grazing and initial weed control), commenced in these areas in June 2016).

Similarly, S&S Dzwonnik will manage the proposed 3.61 ha Council Reserve Biobank site for conservation until the land is transferred to Council, expected to be by 2025. Once the land has been transferred, Council will register this land as an addition to the combined Noorumba and Noorumba-Mt Gilead Biobank sites.

Separate assessments for these areas as Biobank Sites have already been completed and submitted to OEH who have now completed the audit and assessment process. Draft Biobank Agreements have been prepared by OEH and they are now ready to be registered. Biobanking Agreements are recognised as '100% permanently managed and funded' conservation measures under s.126L (i) of the TSC Act and Section 8.1.1 of the BCAM, and will provide in-perpetuity conservation protection and management on the land title.

The Biodiversity Certification Assessment has found that **132** biocertification 'ecosystem credits' are required for direct impacts to two BVTs (28 credits for CPW and 104 for SSTF) and **284** 'species credits' are required for impacts to Koala. The proposed Biobank site in 'land subject to conservation measures' is a 100% conservation measure and will generate **20** of the credits required for SSTF (resulting in a deficit of **84** ecosystem credits for SSTF, **28** ecosystem credits for CPW and **284** Koala species credits). In addition to the proposed on-site conservation measure, a further **198** ecosystem credits and **133** Koala species credits will be generated by the two already submitted Biobank sites, Noorumba-Mt Gilead and Macarthur-Onslow Mt Gilead Biobank Sites, within the BCAA. Some of these credits purchased from the Noorumba Biobank site. Not all ecosystem credits that will be generated by the two Biobank sites will be retired; there will be a surplus of 46 CPW and 36 SSTF ecosystem credits respectively that can be used to offset impacts from other developments.

Indirect impacts have been considered in accordance with the BCAM and have been determined to be negligible on the basis that all direct impacts have been assessed on the assumption of complete loss of all biodiversity values, even where impacts are only partial loss as a result of establishing Bushfire Asset Protection Zones and all proposed conservation areas are buffered by perimeter roads and red flagged vegetation buffers.

Subject to the Minister's approval of the request for a red flag variation, the proposal can meet an '*improve* or maintain' outcome and is eligible for biodiversity certification. If the Minister confers biocertification on the requested land, CCC as the consent authority for future development applications is no longer required to assess impacts to biodiversity values as these have already been addressed by the Minister and '*conservation areas*' will be required to be managed in perpetuity for conservation.

1 Preamble

1.1 Project background

Eco Logical Australia Pty Ltd (ELA) was commissioned by Old Mill Properties Pty Ltd (Old Mill Properties), on behalf of Mt Gilead Pty Ltd (Mt Gilead) and Lendlease Communities (Mt Gilead) Pty Ltd (Lendlease Communities) on behalf of Mr and Mrs Dzwonnik to undertake a Biodiversity Certification Assessment and to prepare a Biocertification Certification Strategy (BCS) in accordance with the Biocertification Assessment Methodology (BCAM) (Department of Environment, Climate Change and Water [DECCW] 2011) for proposed residential development at Appin Road, Gilead.

The land is located on three lots (Lot 61 DP 752042, Part Lot 2 DP1218887 and Lots 1, 2, 3, 4 and 5 DP 1240836 (previously Lot 3 DP 1218887 which was formerly part of Lot 1 and Lot 2 DP 807555 and Lots 59 DP 752042)) on Appin Road within the Campbelltown Local Government Area (LGA), approximately 5 km south of Campbelltown city centre (**Figure 1**). The lands are proposed to be developed following the rezoning of these lands from a 'deferred matter' to residential in 2017.

An application for biocertification must follow the Biodiversity Certification Assessment Methodology (BCAM) (Department of Environment, Climate Change and Water [DECCW] 2011) and meet the requirements of Section 126K of the *Threatened Species Conservation Act* 1995 (TSC Act), i.e. be accompanied by a BCS.

The BCAM was developed by the New South Wales (NSW) Office of Environment and Heritage (OEH) and was gazetted by the NSW government in February 2011. The methodology may be applied to land for which 'biocertification is sought', and is conferred by the Minister for the Environment if the 'conservation measures' proposed in the biocertification application result in an overall 'improvement or maintenance' in biodiversity values. This is referred to under the methodology as satisfying the 'improve or maintain test' (IoM test).

The methodology provides an equitable, transparent and scientifically robust framework with which to address the often competing demands of urban development and biodiversity conservation. If the Minister for the Environment is satisfied that an IoM outcome has been achieved, he/she may confer biocertification on 'land'. If the Minister confers biocertification on land, a consent/approval authority does not have to take biodiversity issues into consideration when assessing development applications, i.e. for the purpose of s.5A of the NSW *Environmental Planning and Assessment Act 1979* (EP&A Act), the development or activity is not subject to an Assessment of Significance for threatened species, populations or ecological communities.

Only a '*Planning Authority*' as defined by section 126G of the TSC Act may apply to the Minister for biocertification. Campbelltown City Council (CCC) is a Planning Authority as defined by section 126G. CCC is seeking biocertification of the land identified in this assessment report.

This Biocertification Strategy and the associated credit calculations were undertaken by accredited assessors Bruce Mullins (Accreditation Number 0156) and Enhua Lee (Accreditation Number 0176), who was supported by other ELA staff (Joanne Daly and Robert Humphries), and field ecologists who undertook ecological investigations of the Biodiversity Certification Assessment Area (BCAA) as part of previous investigations for rezoning of lands in the BCAA from 'deferred matter' to new zoning (ELA 2014) (Belinda Failes, Rodney Armistead and Mitchell Palmer). Brief cvs for the project team members are provided in **Appendix A**.

1.2 Description of project timelines, management and governance

The BCAA was rezoned in accordance with the Standard Instrument – Principal Local Environmental Plan and consistent with the Campbelltown LEP 2014 to a predominantly R2 residential zone including roads with a neighbourhood centre (151.3 ha), along with areas for public open space (21.2 ha) and conservation (18.88 ha). A total of 17.5 ha is proposed to be retained as rural land.

Rezoning will facilitate development of up to 1,700 new dwellings in a low density environment. The dwellings are proposed in a range of lot sizes, with 600 m2 the average lot size, and will expand the type and choice of dwellings available in the Campbelltown LGA. This outcome is consistent with local and regional strategies and objectives to promote housing diversity.

The planning proposal was placed on exhibition by CCC between 28 April and 30 June 2015 (**Appendix B**) and was rezoned in September 2017. Preliminary subdivision plans are expected to be submitted in 2018. Subject to all approval being in place, construction is proposed to commence in two stages starting with Stage 1 in 2018/19 and subject to demand for lots, be completed by 2022/23.

1.3 Community Consultation and Stakeholder Engagement

The planning proposal to rezone the subject land at Gilead has undergone extensive community and stakeholder consultation, including with the DPE and the OEH, since 2010 (refer to **Figure 2** and **Appendix B**). The planning proposal was placed on public exhibition between 28 April and 30 June 2015 by CCC.

This application for Biodiversity Certification was publicly exhibited by Campbelltown City Council (CCC or Council) between 12 December 2017 and 31 January 2018 in accordance with s126N of the TSC Act. Nineteen (19) submissions were received. A response to submission report has been prepared (**Appendix C**). This assessment report and credit calculations have been updated in light of these submissions and minor amendments to the proposed development layout.

Further, as there are Matters of National Environmental Significance (MNES)(listed communities and species on the schedules of the Environment Protection and Biodiversity Conservation Act 1999 (EPBC Act)) to be impacted in the study area, the proposal was also referred to the Commonwealth Department of the Environment and Energy (DoTEE) and was subsequently declared a 'controlled action' under the EPBC Act). A Preliminary Documentation Environmental Assessment Report was prepared and also placed on public exhibition between 20 December 2017 to 2 February 2018.

1.4 Biodiversity certification assessment area and proposal

The Biodiversity Certification Assessment Area (BCAA) encompasses a total area of 208.89 ha. The site is accessed off Appin Road and includes land proposed for biodiversity certification (and therefore proposed for development; '*land to be certified*'), '*conservation areas*' i.e. land subject to conservation measures, and '*retained land*' i.e. land that is not proposed for development or subject to conservation measures. However, portions of the 'retained land' within the BCAA overlap with the two Biobank sites that have been submitted for registration prior to this application for biodiversity certification being determined and are therefore referred to as '*retained land – existing conservation measures*'.

The BCAA includes approximately 29.64 ha of native vegetation. Vegetation within the BCAA includes three Biometric vegetation types (BVT), two of which are listed as Critically Endangered Ecological Communities (CEECs) under the TSC Act and Commonwealth *Environment Protection and Biodiversity Conservation Act 1999* (EPBC Act), and one of which is listed as an Endangered Ecological Community (EEC) under the TSC Act (**Table 1**). The remaining areas comprise exotic pasture which fits the definition

of 'cleared land' as defined by the BCAM (DECCW 2011a) i.e. areas where there is no canopy or shrub layer and the ground cover is greater than 50% exotic cover.

The regional location of the BCAA is shown in **Figure 1**. The areas proposed to be impacted through urban development (land to be certified or '*development areas*'), land subject to conservation measures or '*conservation areas*', and '*retained land*' in the BCAA are shown in **Figure 2** and **Figure 3**. Details of the proposed land uses within the BCAA are shown in **Figure 4** and **Table 2** and comprise urban development and associated infrastructure (roads, water, sewage, utilities), asset protection zones (APZs), recreational facilities within passive and active open space areas (playing fields etc) and land proposed for conservation of biodiversity values. It is noted that the land proposed for biocertification is consistent with the planning outcome for the area (**Figure 2**) and includes bushfire asset protection zones (APZ) which are generally fully accommodated within the permitter roads and building setbacks and do not impact on the land proposed for conservation measures or the submitted biobank sites (**Figure 4**).

Also shown in **Figures 3** and **4** are the locations of two existing Biobank site (Beulah Biobank Site and Council's Noorumba Reserve Biobank Site), the two Biobank sites that will be registered prior to this application for biodiversity certification being determined (overlapping '*retained land – existing conservation measures*'), and potential future Biobank sites adjacent to the BCAA. Noorumba Reserve has been included as a Western Sydney Priority Area lying on 'Priority Conservation Lands' (PCLs) (also referred to as Priority Areas) for the protection of the CEEC, Cumberland Plain Woodland (CPW), in the CPW Recovery Plan (DECCW 2011b) and updates to the layer. As such, it has been identified by the OEH as a priority site for registration of a Biobank site (OEH 2014b).

Lendlease is proposing a residential development with an indicative yield of up to 1,700 lots in two stages as shown in **Figure 4**. It is intended that development of the site will deliver a broad range of lot sizes consistent with the natural features of the site, environmental conservation areas, and a suitable street and community layout.

The key concepts of the development will be to:

- incorporate and maximise the existing landscape and topographical characteristics of the site
- retain existing native vegetation which is in good condition, and protect and enhance biodiversity and sensitive habitats
- enhance the existing riparian corridors
- protect visually prominent features such as ridgelines
- enhance visual links to distant views, heritage features and open space
- encourage passive surveillance and increase safety
- facilitate sustainable transport access
- maximise solar access for future lots and sustainable design outcomes
- provide a walkable neighbourhood
- increase the supply of housing within the Campbelltown LGA with the addition of 1,700 new dwellings

The development will be predominantly urban and consist of residential constructions and associated infrastructure. More specifically, the proposal will involve:

- the delivery of new housing in proximity to existing residential urban land with access to public transport
- water and sewer infrastructure
- a community centre and small kiosk/store

Details of the development include:

- <u>General residential</u>: The Campbelltown LGA has a forecast population projection of 64,000 between 2011 and 2031. An additional 24,846 homes will be required in the Campbelltown area by 2031 to meet this population growth (Department of Planning and Environment 2014). The Mt Gilead development will deliver approximately 1,700 lots with a range of lot sizes consistent with the natural features of the site. This will enhance and expand housing supply close to the Campbelltown-Macarthur Major Centre.
- <u>Recreation and active open space areas</u>: will be provided including an oval and recreation areas with some landscaping consistent with the local native vegetation. These areas will be classified as Community Land under the Local Government Act and will have a Plan of Management prepared and adopted under the Act.
- <u>Open space passive:</u> natural areas maintained in their existing rural character as open space, retaining ecological value but not for use as a formal conservation areas/offsets. Where possible, trees will be retained in these areas, and enhanced by landscape plantings of species consistent with the existing environment, resulting in structured restoration and regeneration of these areas. These areas will include management under the Local Government Act, and will include fencing, assisted regeneration, and surrounding paths/cycleways to discourage access into the vegetated areas by controlling and formalising movement patterns. Under this management, these areas will have a positive contribution to the environmental outcome of the project through management as native vegetated areas.
- <u>Services:</u> The development will be serviced by the required infrastructure, including water, sewer and electricity for the proposed development. Infrastructure relating to traffic, stormwater, sewerage, telecommunications and electricity will, where possible, be located onsite. Subsequent rehabilitation works will be carried out in accordance with a site specific management plan
- <u>Detention basins</u>: the development has been designed with detention basins/swales that will capture and treat run-off water. The water will be initially captured by a network of curb and guttering along all roads. The detention basins and swales will treat and control run-off water to ensure post development impacts of water quality and flows when released into natural creeks are no greater than those pre-development. The detention basins will include appropriate plantings around the banks that will retain and enhance habitat for birds and frogs, foraging/nesting resources for bats, birds and arboreal mammals, whilst also acting as a buffer between the urban development and protected areas of vegetation.
- <u>Roads, access ways, and parking</u>: The street network within the site is to be consistent with Campbelltown City Councils Engineering Design Specification and street network principles including the establishment of a permeable network that is based on a modified grid system, and encourages walking and cycling and reduced travel distances.
- <u>Asset Protection Zones (APZs)</u>: The development will be carried out in a way to ensure prevention
 of loss of life and property due to bushfires. The lot layout shows that perimeter roads are located
 along most bushland and landscaped interfaces. APZ's have been calculated in accordance with
 Planning for Bushfire Protection (RFS 2006) and are fully met by perimeter roads and building
 setbacks. Further, none of the required APZs extend into proposed conservation/offset areas.
- <u>On-site Offset sites:</u> Parts of five areas are proposed as on-site offset sites to offset the impacts of the proposed action on EPBC Act listed MNES. All offset sites will be registered as Biobank sites and include signage and perimeter fencing to allow the movement of fauna (including koala) but prevent the entry or people, unauthorised vehicles or cattle from adjacent rural land. The sites will be actively managed for conservation in perpetuity and subject plans of management in accordance with a Biocertification Agreement between Lendlease, Campbelltown City Council and the Minister for the Environment. The applications to register two of these sites (the Macarthur Onslow-Mt Gilead and Noorumba-Mt Gilead Biobank sites have already been

submitted to the NSW OEH and are expected to be registered in 2018 (ELA 2018a & b and **Appendix K** and **L**), the third will be registered after the initial subdivision plans are approved and following land transfer to CCC. All will be actively managed for conservation prior to the commencement of construction. All conservation outcomes will be further protected under a legally binding Biocertification Agreement (see Section 6.7 Statement of Commitments), registered on title, between the NSW Minister for the Environment, Campbelltown City Council and the land owners.

• <u>Riparian lands</u>: Three riparian corridors have been mapped within the study area. Each will be retained and protected within areas proposed as open space or in offset areas.

Biometric vegetation type		TSC Act	EPBC Act
Forest Red Gum – Rough-barked Apple grassy woodland on alluvial flats of the Cumberland Plain, Sydney Basin Bioregion	0.44	RFEF (EEC)	
Grey-Box – Forest Red Gum grassy woodlands on flats of the Southern Cumberland Plain, Sydney Basin Bioregion	8.59	CPW (CEEC)	Part CPSWSGTF (CEEC)*
Narrow-leaved Ironbark – Broad-leaved Ironbark – Grey Gum open forest of the edges of the Cumberland Plain, Sydney Basin Bioregion	20.61	SSTF (CEEC)	Part SSTF (CEEC)
Cleared land	179.25	NA	NA
Total	208.89		

Table 1: Biometric vegetation types and their conservation status in the BCAA

* CPSWSGTF = Cumberland Plain Shale Woodlands and Shale-Gravel Transition Forest

Table 2: Proposed biocertification land uses in the BCAA

Development footprint	Area (ha)	% of BCAA	Area of native vegetation (ha)	% of native vegetation
Land proposed for Biodiversity Certification (Development)	165.55	79.25	10.79	36.40
Land proposed for conservation	2.67	1.28	2.67	9.00
Retained lands (land excluded from this assessment but including submitted biobank sites)	40.67	19.47	16.19	54.60
Total	208.89	100	29.64	100

1.5 Biocertification Assessment Process and Implications

Under the BCAM, the impact of development and conservation measures on biodiversity values is quantified using '*biodiversity credits*' which are defined by each of the BVTs (ecosystem credits) and threatened species present (species credits). In this regard, the methodology determines the number of credits that are required to offset the adverse impacts of development on biodiversity values and the number of credits that can be generated by undertaking recognised '*conservation measures*' as outlined in s126L of the TSC Act that will improve biodiversity values within the BCAA. Where the number of

credits that are created is equal to, or exceeds the number required, the '*improve or maintain*' test described under the methodology is considered to be satisfied, provided '*red flags*' have been avoided, or a red flag variation has been approved by the Director General of the OEH.

'*Red flags*' are regarded as '*areas of high biodiversity conservation value*' in section 2.3 of the BCAM, and include vegetation types that are >70% cleared in the Catchment Management Authority Area (CMA), CEECs and EECs listed under the TSC Act and/or EPBC Act, vegetation recognised as having regional or state biodiversity conservation significance, and certain threatened species that are regarded as not being able to withstand further loss in the CMA.

The BCAA includes two red flag entities that will be impacted by the proposal:

- One CEEC, 'Shale Sandstone Transition Forest in the Sydney Basin Bioregion' (SSTF) involving impacts to 1.37 ha.
- Impacts to vegetation within a riparian buffer 20m either side of a minor creek (0.12 ha)

The measures taken to avoid, minimise and mitigate impacts to this '*red flag*' are provided in **Section 5**. As all impacts have not been avoided, this assessment report includes a red flag variation request (**Section 5**).

1.6 Assessment Methodology/Consultation with the OEH

In accordance with the OEH's Biodiversity Certification Guide for applicants (OEH 2015a), CCC and ELA consulted with the OEH prior to and throughout the assessment to ensure that all decisions and assumptions meet the intent of the BCAM. The OEH was also consulted on the proposed impacts to '*red flags*' and the likelihood that these would be supported.

A summary of discussions and outcomes are provided below:

- The proposed biocertification approach:
 - areas of high conservation value (CEECs, riparian areas and biodiversity links), and species credits species to be considered (*Phascolarctos cinereus* (Koala)). The OEH agreed that there were two CEECs, and one species credit species, to be considered, and there were no state or regional biodiversity links on site;
 - the boundaries of the BCAA, focussing on the inclusion/exclusion of the two Biobank sites. The OEH agreed that the two Biobank sites that will be registered prior to this application for biodiversity certification being determined could be included within '*retained land – existing conservation measures*' in the BCAA, and surplus credits could be retired at a later date as per other Biobank sites, rather than retired in their entirety as per surplus credits in conservation lands in biocertification assessments;
- The version of the Biocertification calculator tool to be used for calculations. Version 1.9 was initially used but calculations were updated in May, August and October 2017 and in response to the submissions following public exhibition in March 2018, using version 1.09_HN556_201216 together with amendments to the benchmarks for the number of hollow bearing trees and length of fallen logs for CPW and SSTF being 1 and 50 respectively for both vegetation communities. It is noted that the SSTF is now classified as a Grassy Woodland Vegetation Formation rather than a Dry Sclerophyll Forest Formation;
- In-principle support from the OEH regarding red flag impacts. The OEH indicated it would support
 a red flag variation given the current condition of the red flag vegetation to be removed and the
 areas of CEEC proposed to be conserved in the 'conservation areas' and in one of the Biobank
 sites (Macarthur-Onslow Mt Gilead Biobank Site); and

- The OEH assessment requirements, preparation and exhibition of the BCS, and the application by CCC for conferral of biocertification to the Minister for Environment. The OEH indicated that the BCAM should be followed, as well as Guidelines for the preparation of Biodiversity Assessments and Strategies.
- Following advice from OEH in early 2016 regarding the assessment of potential breeding habitat
 for the Southern Myotis (i.e. any hollow bearing trees within 200m of permanent water should, be
 considered potential breeding habitat) and a recent record (December 2013) of the endangered
 Green and Golden Bell Frog at Biriwiri Creek, approximately 7km north of the BCAA, targeted
 survey for the GGBF and an assessment of potential breeding habitat for Southern Myotis was
 undertaken on 30 November and 7th and 12th of December 2016.



Figure 1: Regional location of the Mt Gilead Biodiversity Certification Assessment Area

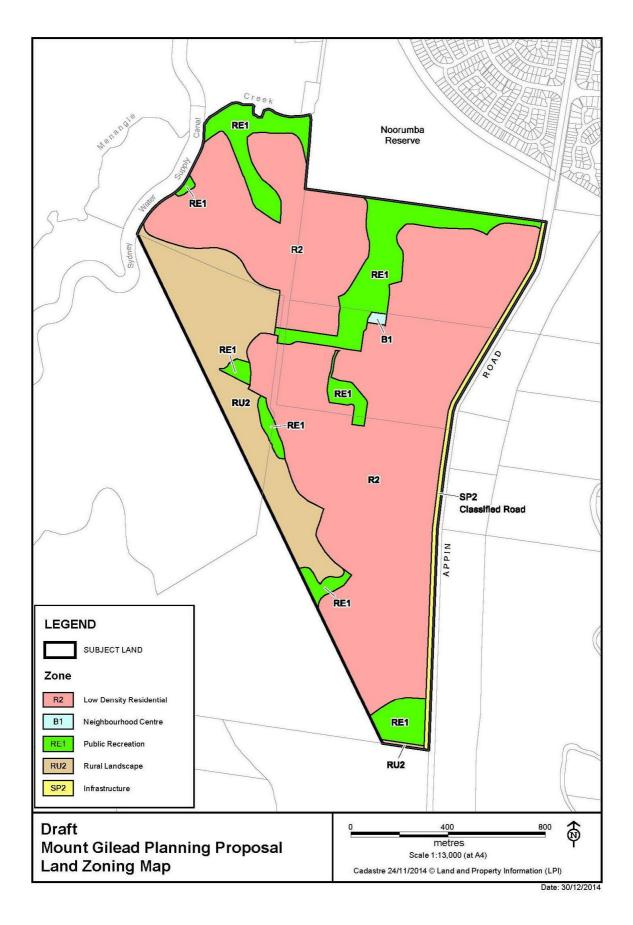


Figure 2: Land Zoning Map (Source CCC 2015)

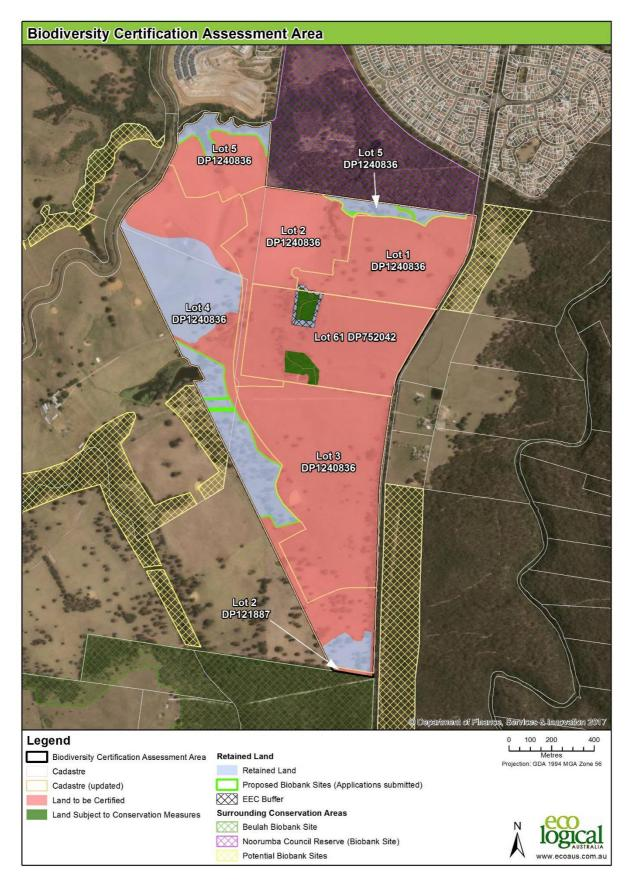


Figure 3: Mt Gilead Biodiversity Certification Assessment Area and location of existing conservation areas (two proposed Biobank sites within the BCAA), and potential Biobank sites outside the BCAA

Note previous lot was Lot 3 DP 1218887

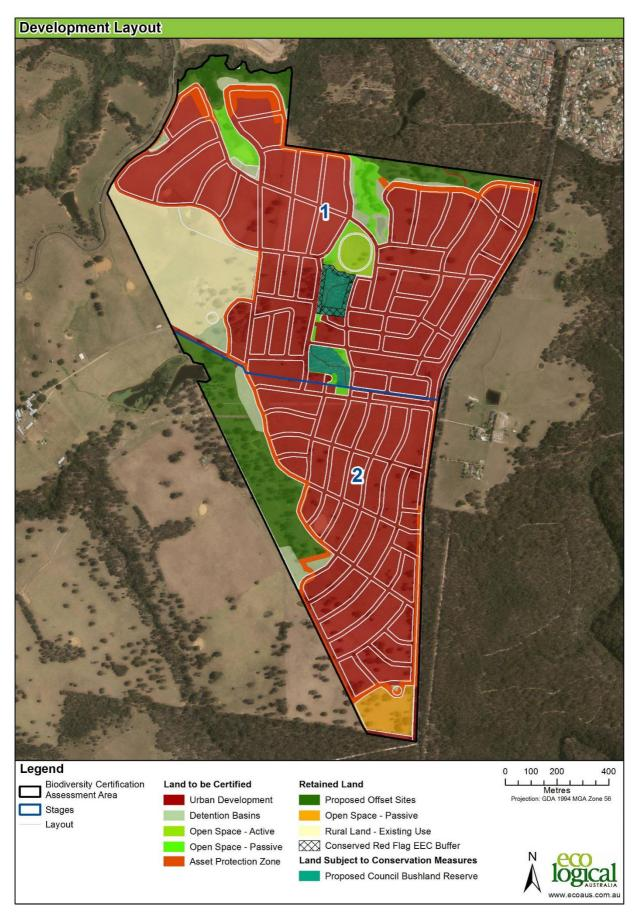


Figure 4: Proposed development / land use within the BCAA

2 Biodiversity Values Assessment Reportmethodology and results

An application for biodiversity certification must include an assessment of the biodiversity values of the BCAA undertaken in accordance with the BCAM. The results of the assessment of ecological values are to be included in a report titled '**Biodiversity Assessment Report**'. This section addresses this requirement.

An assessment of the biodiversity values of the BCAA was undertaken by ELA in 2013 as part of an ecological assessment for the rezoning proposal (ELA 2014, CCC 2015). This built on work undertaken by ELA in 2006, which validated vegetation communities present and their condition in the BCAA and adjacent lands and mapped Koala habitat (ELA 2006). The information collected by ELA in 2006 and 2013 (ELA 2006 and 2014) was used to prepare this Biodiversity Assessment Report (BAR). However, as part of preparing this this Biodiversity Assessment Report (BAR) in accordance with the BCAM, additional surveys were undertaken by ELA in 2015 and 2016 including data for two separate Biobank site assessments (ELA 2015a and 2015b), further plots within the BCAA to further validate and refine the vegetation communities and zones, and targeted surveys for the Green and Golden Bell Frog (*Litoria aurea*) and Southern Myotis (Myotis macropus)(ELA 2016 and **Appendix E**). This was done to ensure data collected in overlapping areas of the BCAA and the two submitted Biobank sites, are consistent for the Biobank sites and the BCAA for these areas.

Note that ELA's 2015 survey for Biobank sites (ELA 2015a and b and outlined in Section 2.1.4) was undertaken following review of previous survey effort (Section 2.1.1), determination of BVTs and number of biometric plots required after changes to the BCAA boundary since the 2013 survey (ELA 2014) (Section 2.1.2), and assessment of species requiring survey for determination of species credits (Section 2.1.3). The 2015 survey data in some instances replaced survey data collected in 2013, with four plots in the 2015 and 2013 surveys located at the same areas in the BCAA.

2.1 Methods

2.1.1 Literature and data review

The two previous reports (ELA 2006 and 2014) were reviewed for vegetation types/condition and biodiversity values in the BCAA. The study area of ELA (2006) were larger than the BCAA and included the BCAA in its entirety. Given only some of the results of ELA (2014) were used in this biocertification assessment, with data from the 2015 and 2016 surveys also used, results of ELA (2006 and 2014) are summarised in subheadings below, as well as in **Table 3**, rather than in Section 2.2 Results, although relevant results from ELA (2006 and 2014) are also reported in Section 2.2 Results. Survey effort is shown in Section 2.1.4 to show total survey effort used for the assessment (previous effort plus ELA's 2015 and 2016 survey effort).

Relevant legislation and standard technical resources including the *Threatened Biodiversity Survey and Assessment Guidelines for Development and Activities* (Department of Environment and Conservation [DEC] 2004) and the *Biobanking assessment methodology (BBAM 2014)* (OEH 2014a) underpinned the survey methodologies and provided background information for the ecological assessment. As such, these resources were also reviewed.

In addition to the database searches of the *Atlas of NSW Wildlife* and *EPBC Protected Matters Search Tool* undertaken by ELA (2014), ELA performed more recent searches of these databases, and used the biocertification credit calculator v 1.9 and version 1.09_HN556_201216 to determine ecosystem and species credit threatened species, validating these against the threatened species profile ecological data from the *BioNet Atlas of NSW Wildlife* (see Step 1 in Section 2.1.3).

The results of these databases searches are included in **Appendix D** and shown in **Figure 5** and **Figure 6**.

Mt Gilead Flora and Fauna Assessment - Stage 2 (ELA 2006)

ELA (2006) targeted flora and fauna within the Mt Gilead property (approximately 810 ha), which contained the BCAA as well as land to the west. Field survey was undertaken on 16th and 28th February 2006 and the 1st and 6th March 2006 (total of 56 person hours) and was designed to validate vegetation communities and their condition, identify threatened flora species present, map recovery potential, assess fauna habitat features present, including for Koala (feed trees), and assess riparian health. The overall aim of the survey was to determine and document the ecological significance of the area for input into proposed rezoning documentation. No intensive survey methods such as vegetation plots or fauna trapping were undertaken; flora and fauna species were recorded opportunistically. However, some more detailed survey was undertaken for aquatic habitat/health and Koala (**Table 3**).

Four vegetation communities were confirmed in the study area: Alluvial Woodland (AW), Riparian Forest (RF), Cumberland Plain Woodland (CPW), and Shale Sandstone Transition Forest (SSTF). Shale Sandstone Transition Forest was the dominant vegetation community in the study area. The condition of the vegetation communities ranged from poor to good given the history of disturbance in the study area.

A total of 170 flora species, including a possible record one threatened species, *Eucalyptus benthamii* (Camden White Gum) were recorded. No threatened fauna species were recorded. Suitable habitat for threatened flora and fauna species was considered to be present. Key habitat features for fauna were:

- Diverse vegetation communities (forest, woodland, grassland).
- Diverse vegetation community structures (forest, shrubby woodland, grassy woodland, grassland, riparian, wetland).
- Large numbers of hollow-bearing trees.
- Woody debris and leaf litter in many remnant vegetation communities.
- Outcropping rock, rock crevices and, significantly, rock on rock.
- Ephemeral and permanent rivers, creeks and tributaries.
- Dams and "wetlands" with open water and emergent vegetation.
- Instream woody debris, rocks and vegetation along river, creeks and tributaries

Mt Gilead Rezoning: Ecological Assessment (ELA 2014)

ELA (2014) undertook an ecological assessment of a 210 ha area, which overlapped the BCAA. Field survey was undertaken over five days on 25 and 26 March, 4 April, 27 June, and 20 September 2013. Survey followed the Biobanking and Biocertification methodologies (DECC 2009; DECCW 2011a). It involved undertaking biometric plots and riparian and aquatic habitat assessments, and also targeted flora and fauna species identified by the biodiversity credit calculator and a review of NSW Wildlife Atlas data as requiring field survey. Targeted surveys were undertaken in accordance with survey guidelines. A summary of the field survey is provided in **Table 3**. Survey effort for the initial rezoning proposal is shown in **Figure 8**.

Three vegetation communities were recorded: CPW, SSTF, and River-Flat Eucalypt Forest (RFEF). The vegetation communities were highly modified through a long history of grazing, pasture improvement and

weed invasion, and erosion was present in places, although some patches of SSTF were in good condition.

A total of 154 flora species, comprising 67 native species and 87 introduced species, and 82 fauna species, were recorded. Fauna species recorded were comprised of 58 birds, 13 microbats, five other mammals, three frogs, one reptile, and two fish. No threatened flora species were recorded, but six threatened bat species and one threatened bird species were recorded. These were *Miniopterus schreibersii oceanensis* (Eastern Bentwing Bat), *Mormopterus norfolkensis* (East-coast Freetail Bat), *Falsistrellus tasmaniensis* (Eastern False Pipistrelle), *Saccolaimus flaviventris* (Yellow-bellied Sheathtail Bat), *Myotis macropus* (Southern Myotis), *Scoteanax rueppellii* (Greater Broad-nosed Bat), and *Glossopsitta pusilla* (Little Lorikeet). One migratory fauna species, such as Koala, to be present given the presence of food trees in the study area and nearby records. However, for species such as *Meridolum corneovirens* (Cumberland Plain Land Snail), habitat was scant to absent. Targeted surveys did not record this species within the BCAA despite records from Noorumba Reserve (OEH 2014b, ELA 2017) and in remnant Cumberland Plains Woodland on the eastern side of Appin Road (ELA unpublished data).

The majority of the watercourses were considered substantially to slightly modified and erosion was noted in many of the watercourses. Aquatic habitat was limited, and where present was marginal. Fringing vegetation where present provided suitable habitat for amphibians, birds and fish. The overall rating of the riparian and aquatic condition varied from degraded to moderate.

South Campbelltown Koala Habitat Connectivity Study (Biolink 2018)

Biolink Ecological Consultants were commissioned by CCC in 2017 to undertake a Koala connectivity study in the South Campbelltown and Menangle areas to investigate:-

- Koala usage and occupancy,
- the quality and extent of Preferred Koala Habitat; and
- the feasibility of establishing connections across Appin Road

in this strategic linkage area which was identified in the draft Campbelltown Comprehensive Koala Plan of Management (Biolink 2016). The study used Rapid-SAT sampling protocols to determine the presence of diagnostic Koala faecal pellets around the bases of Preferred Koala Food Trees. The study recorded evidence of Koala at 12 of 25 sampling points in the study area (**Figure 10** and **Figure 11**), and concluded that the area was sustaining a resident Koala population and was therefore 'Core Koala Habitat for planning purposes.

Previous studies	Survey area	Effort	Results
ELA (2006)	Mt Gilead property (810 ha). This contains the BCAA	 Four-day survey on 16th and 28th February 2006 and the 1st and 6th March 2006 (total of 56 person hours). Vegetation communities and their condition were validated, and their recovery potential was assessed through random meander. Searches of threatened flora were undertaken through random meander. Fauna habitat features were recorded opportunistically. Targeted Koala searches were undertaken at six sites. Riparian health was assessed, with aquatic survey undertaken at five sites. 	 Four vegetation communities were confirmed: Alluvial Woodland, Riparian Forest, Cumberland Plain Woodland, and Shale Sandstone Transition Forest. One threatened flora species, <i>Eucalyptus benthamii</i>, was recorded on the bank of the Nepean River. No threatened fauna species were recorded, but key habitat features were present which could support a range of common and threatened fauna species. Potential Koala habitat as defined by the State Environmental Planning Policy No 44 – Koala Habitat Protection (SEPP 44) was recorded
ELA (2014)	Parts of Mt Gilead property (210 ha). This contains the BCAA	 Five-day survey on 25th and 26th March, 4th April, 27th June, and 20th September 2013. Vegetation communities and their condition were validated through random meander to demarcate vegetation zones. 18 Biometric plots were undertaken in eight vegetation zones, which included 'cleared' areas. Searches for flora species were undertaken via random meander in suitable habitat and were all undertaken during appropriate survey times identified by the biodiversity credit calculator. Birds were surveyed over 20-30 minute intervals at four sites over four mornings, depending on whether one or two observers were present. Microbat surveys were undertaken using two ultrasonic Anabat detectors at three sites (one Anabat at two sites and one Anabat at one site) targeting areas 	 Three vegetation communities were recorded: River-Flat Eucalypt Forest, Cumberland Plain Woodland, and Shale Sandstone Transition Forest. No threatened flora species were recorded. Seven threatened species (six bats and one bird) were recorded: Eastern Bentwing Bat, East-coast Freetail Bat, Eastern False Pipistrelle, Yellow-bellied Sheathtail Bat, Southern Myotis, Greater Broad- nosed Bat, and Little Lorikeet. One migratory species was recorded: Cattle Egret. There was potential for Koala to be present, but a low likelihood for Cumberland Plain Land Snail to be present.

Table 3: Previous survey effort and results for validating vegetation communities present and for threatened flora and fauna species

Previous studies	Survey area	Effort	Results
		 where bats are likely to be present over two consecutive nights over a period of 12 hours between 1800 hours and 0600 hours. Habitat features for fauna across the study area, such as hollow-bearing trees, rocks and rocky outcrops, water bodies, were opportunistically recorded. As some features were assessed to be unsuitable for the frog target species (<i>Heleioporus australiacus</i> (Giant Burrowing Frog) and <i>Litoria aurea</i> (Green and Golden Bell Frog)), targeted survey for these were not undertaken. Riparian and aquatic habitat assessments included mapping the top of bank using a differential GPS, classifying the condition and recovery potential of steam reaches, categorising each stream using the Strahler method, and identifying heavily degraded streams or areas of overland flow that do not meet the definition of 'river' and are suitable for removal. Assessments were undertaken over one and a half days. 	 The overall rating of the riparian and aquatic condition varied from degraded to moderate.

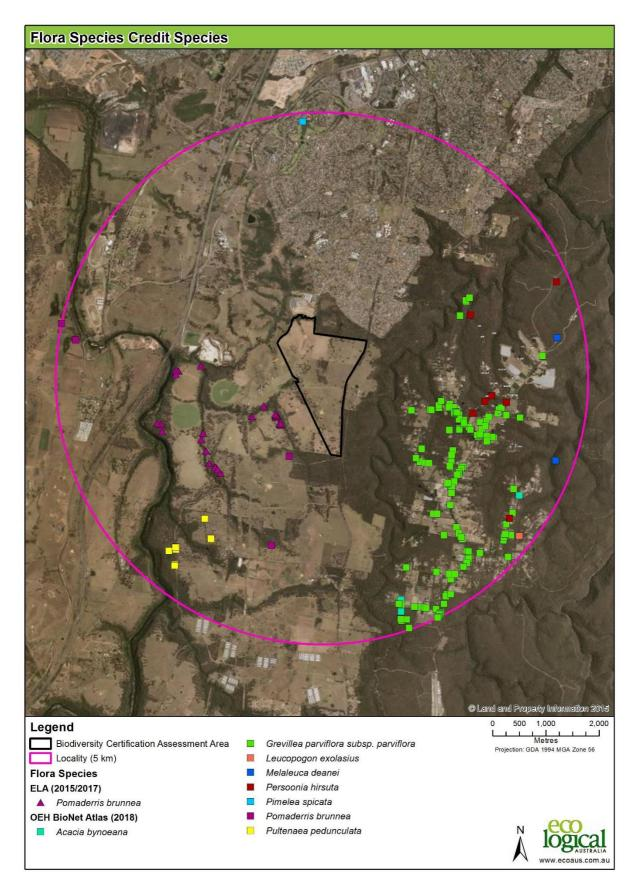


Figure 5: Threatened flora records within 5km of the BCAA (Source Atlas of NSW Wildlife and ELA, unpublished)

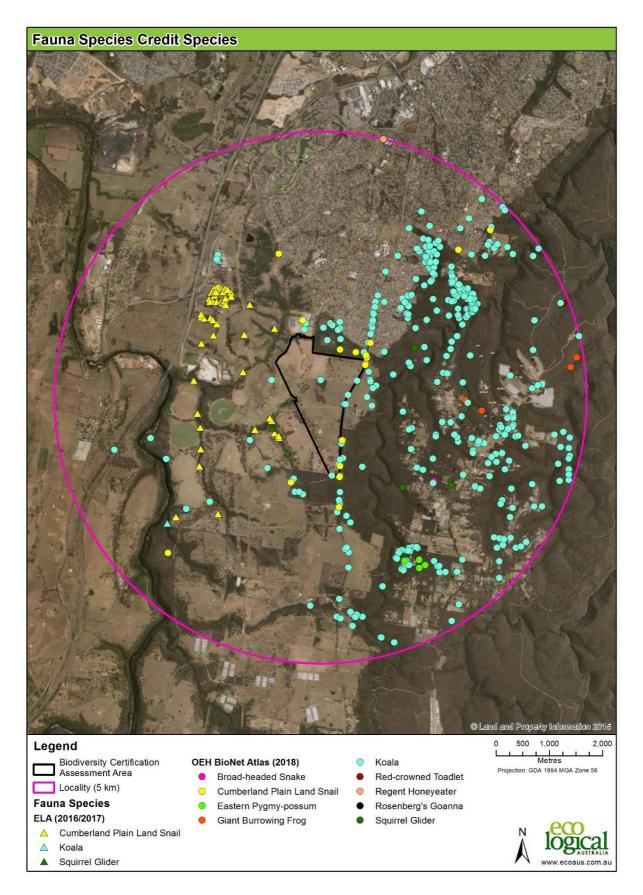


Figure 6: Threatened species credit fauna records within 5km of the BCAA (Source Atlas of NSW Wildlife and ELA, unpublished)

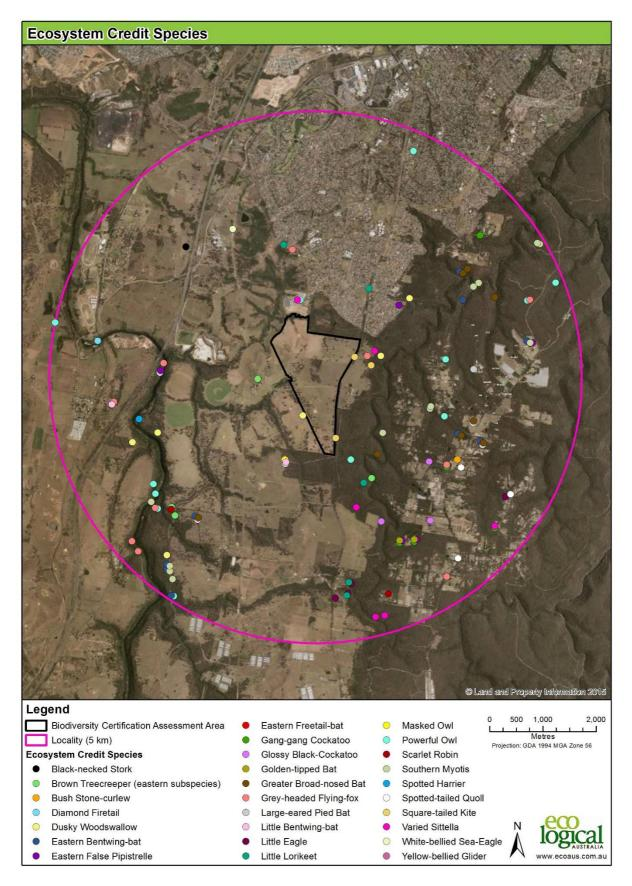


Figure 7: Threatened ecosystem credit fauna records within 5km of the BCAA (Source Atlas of NSW Wildlife and ELA, unpublished)

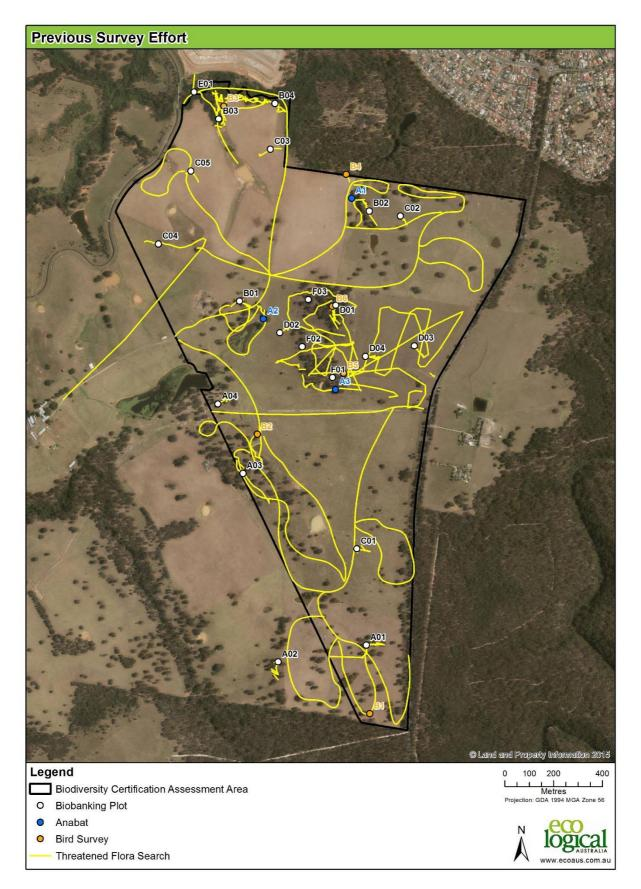


Figure 8: Previous flora and fauna species survey effort in the BCAA as part of rezoning process (ELA 2014)

2.1.2 Biometric vegetation types, condition and threatened status

As indicated in 2.1.1, ELA (2006 and 2014) identified four and three vegetation communities in their respective study areas. Of these, three vegetation communities were mapped within the BCAA.

Through a desktop comparison of vegetation communities with BVTs for vegetation communities recorded by ELA (2006), the best fit BVTs present in the BCAA were determined (**Table 4**). No comparisons were required for vegetation communities recorded by ELA (2014) as ELA (2014) provided equivalent BVTs. The results of the analysis identified three BVTs in the BCAA. These BVTs correspond to three threatened ecological communities listed under the TSC and EPBC Acts (**Table 4**). **Figure 9** shows the indicative BVTs in the BCAA based on this assessment and displays ELA (2014) vegetation mapping.

Table 4: Vegetation communities and equivalent Biometric vegetation types in the BCAA and relationship to
threatened ecological communities

Vegetation community (ELA 2006)	Biometric vegetation type equivalent (OEH VIS)	TSC / EPBC Acts*
Alluvial Woodland	HN526 - Forest Red Gum – Rough-barked Apple grassy woodland on alluvial flats of the Cumberland Plain, Sydney Basin Bioregion	RFEF (EEC)
Cumberland Plain Woodland	HN528 - Grey-Box – Forest Red Gum grassy woodlands on flats of the Southern Cumberland Plain, Sydney Basin Bioregion	CPW (CEEC)
Shale Sandstone Transition Forest	HN556 - Narrow-leaved Ironbark – Broad-leaved Ironbark – Grey Gum open forest of the edges of the Cumberland Plain, Sydney Basin Bioregion	SSTF (CEEC)

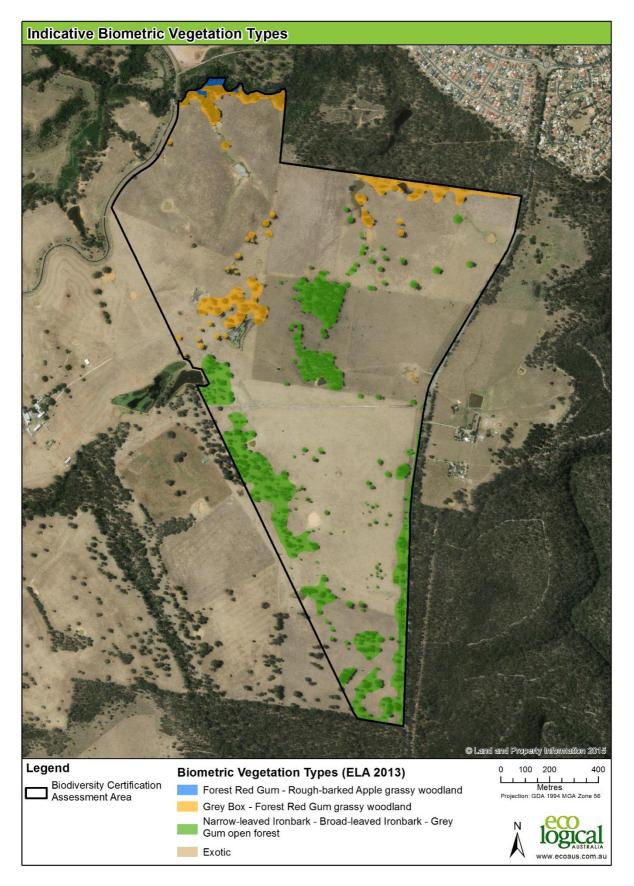


Figure 9: Indicative Biometric vegetation types in the BCAA based on ELA (2014)

2.1.3 Determination of species credit species requiring survey

'Species credits' are the class of biodiversity credit created or required for the impact on threatened species that cannot be reliably predicted to use an area of land based on habitat surrogates. All threatened flora and approximately half to two thirds of all threatened fauna species are classified as species credits by the BCAM. Furthermore, some species credit species are also 'red flag species' which the BCAM defines as "a species that cannot withstand further loss in the CMA because it is extremely rare/critically endangered, restricted or its ecology is poorly known".

The BCAM requires targeted survey for threatened flora and fauna that are classified as 'species credit' species in accordance with the BCAM on the land that will be impacted by development. Alternatively, species credit species can be 'assumed' to be present. Where a survey or expert report confirms that a species credit species is present or likely to use potential habitat on land proposed for biodiversity certification, then a survey must also be undertaken or '*expert report*' prepared for that species on land to be used as an offset confirming its presence or likely presence. The biocertification credit calculator will use the survey results to calculate the number of credits required to offset the loss of the threatened species on land to be certified and the number of credits generated on land subject to conservation measures to determine whether the '*improve or maintain*' test is satisfied provided a '*red flag species*' is not impacted.

Species that require species credits for the land proposed for biodiversity certification or are being used to generate species credits for a proposed conservation measure were identified and assessed in accordance with the seven steps outlined in Section 4.3 of the BCAM. The results of the candidate species identification and assessment process are presented in **Appendix D**.

Step 1. - Identify candidate species for initial assessment

A list of candidate species was filtered into the BCAA using biocertification credit calculator version 1.9 and 1.09_HN556_201216, and validated against the threatened species profile ecological data from the BioNet Atlas of NSW Wildlife. This list is presented in **Appendix D**.

Step 2. - Review list to include additional species

The list of candidate species was reviewed to include additional species for assessment. This was undertaken using the results of previous surveys of the BCAA (ELA 2006 and 2014), and additional database searches undertaken by ELA which included:

- An updated search of the Atlas of NSW Wildlife database to identify records of threatened flora and fauna species located within 5 km radius of the site.
- A search of the EPBC Act protected matters search tool website to generate a report to assist to determine whether matters of national environmental significance (NES) were located within 10 km radius of the site.

Step 3. – Identify candidate species for further assessment

The list of candidate species was reviewed to identify only those species that required further assessment in the BCAA, based on the habitat assessment and surveys undertaken as part of ELA 2014. The species that were removed and a justification supporting the removal of these species from the candidate list are provided in **Appendix D**.

Despite a record of *Pomaderris brunnea* recorded 500m west of the BCAA by ELA in 2016, unpublished data (**Figure 5**), and a possible record of Eucalyptus benthamii recorded along the Nepean River approximately 2km west of the BCAA in 2005 (ELA 2006), no threatened flora species were recorded by ELA (2006, 2014, 2015a or b) in the BCAA and it was considered unlikely that any threatened flora would

occur (given the condition of the vegetation on site. Consequently there were no flora species identified for further assessment. However, potential threatened flora were surveyed for during all additional plots and traverses undertaken for the biocertification assessment in 2015 and 2016.

ELA (2014) did not record any threatened fauna species requiring species credits within the BCAA during the 2014 and 2015 assessments other than Koala.

Whilst there are numerous records of Cumberland Plain Land Snail directly adjacent to the BCAA in Noorumba Reserve (OEH 2014b and ELA 2017), on the eastern side of Appin Road and in remnant vegetation along Woodhouse Creek to the west of the BCAA (ELA unpublished 2016; **Figure 6**), habitat within the BCAA for this species was sparse to absent due to current site conditions (lack of ground litter) and the species was considered unlikely to occur (**Appendix D**).

Similarly, Squirrel Gilder has recently been recorded to the west of the BCAA in remnant vegetation with a dense mid story of Acacias along Woodhouse Creek (ELA unpublished 2016; **Figure 6**). This habitat is not present within the BCAA.

Accordingly only Koala, Southern Myotis, Green and Golden Bell Frog were identified as a candidate threatened fauna species.

Whilst the Koala has not been observed within the BCAA, there are consistent records from the broader locality over the past 20 years, and primary and secondary food tree species (Forest Red Gum, Grey Box and Grey Gum) as listed in the Koala Recovery Plan (DECC 2008b) are present in the BCAA. In consultation with OEH it was agreed to 'assume' the presence of Koala given the presence of these food tree species and numerous records to the east of the BCAA (east of Appin Road), occasional records within the Noorumba and Beulah Biobank sites north and south of the BCAA (**Figure 10**). Further, as part of finalising the Campbelltown Comprehensive Koala Plan of Management, consultants working for CCC on the South Campbelltown Koala Habitat Connectivity Study (SCKHCS), recently (November 2017) recorded evidence of Koala ultilising a remnant patch of SSTF in the centre of the BCAA and in adjacent areas to the west of the BCAA (Biolink 2018) confirming utilisation of the area by Koala and a resident Koala population (**Figure 11**). Based on these records, it is considered that Koala are likely to use habitat for movement and foraging purposes within the BCAA.

Targeted survey and assessment of potential breeding sites for Southern Myotis and Green and Golden Bell Frog undertaken (**Appendix E**).

Steps 4 and 5. – Identify potential habitat for species requiring further assessment and determine whether species is present

As described above, no candidate species were identified as requiring targeted survey to determine abundance for threatened flora species. Areas of potential breeding habitat were identified for Southern Myotis and Green and Golden Bell Frog (**Appendix E**) and were subject to targeted survey (**Figure 14**).

Step 6 - identify the threatened species that trigger a red flag

There were no species confirmed as likely to have habitat on site that trigger a red flag.

Step 7 finalise the boundary of the species polygon and area of impact

A '*habitat polygon*' including known records and habitat for Koala was identified and the number of species credits required was calculated (**Figure 11**).

The '*habitat polygon*' includes all remnant patches of vegetation as well as individual scattered paddock trees. Consultation with the OEH confirmed that cleared areas did not constitute Koala habitat.

2.1.4 Field assessment

Vegetation communities and plots

Field assessment was designed to meet BCAM requirements for mapping and surveying BVTs and to gather data for use in both this biocertification assessment and the two submitted Biobank sites, while using existing data previously gathered by ELA (2014) where relevant. Field assessment therefore focussed on mapping and surveying BVTs, collecting biometric plots and undertaking additional targeted survey for Southern Myotis and Green and Golden Bell Frog. Based on discussions with OEH, Koala was assumed to be present for this assessment. Previous survey effort by ELA (2014) is outlined in **Table 3**.

ELA senior and graduate ecologists, Bruce Mullins, Dr Enhua Lee, Belinda Failes and Mitch Palmer, respectively, used previous mapping by ELA to target on-ground validation of the BVTs and collect additional biometric plots on 9th and 10th April 2015 and 29 August 2016. This led to a revision of the BVTs boundaries, and number of '*vegetation zones*', which are based on BVTs and their condition and are further stratified using ancillary codes as per the BCAM (DECCW 2011a). An ancillary code is an optional field which splits zones further to reflect a more homogenous condition state. The ancillary code was used in the BCAA to identify zones that had sparse, olive dominated, native or exotic understories, or were thinned, in good condition, or comprised of scattered paddock trees.

Based on the area and number of vegetation zones, the BCAM required a minimum of 12 Biometric plots/transects (DECCW 2011a; **Table 5**), however, 20 were used in the assessment (**Table 5**). The field survey targeted locations that were considered likely to be representative of the mapped BVTs in their various condition states, which could be used for both the Biobank and biocertification assessment.

Field assessment involved vegetation assessment, with nine biometric plots conducted on 9th and 10th April 2015 and four on 29th August 2016 in accordance with the requirements of the BCAM. The BCAM allows for survey of BVTs to occur at any time of year (other than to determine whether a BVT is in moderate to goo or low condition), and as such, survey timing was appropriate and was in accordance with the methodology.

Of the nine biometric plots undertaken in April 2015, four (A01, B01, B02 and G01) were located at the same locations as plots undertaken by ELA (2014) and data collected replaced data previously collected at these locations. Nine biometric plots (D01, D02, E01, E02, E03, H01, H02, A5 2016 and A6 2016) were located at new locations; there were no corresponding plots at these locations undertaken by ELA (2014). Plots undertaken by ELA (2014) that were used in this assessment were B1_2013, C2_2013, D1_2013, F3_2013, F2_2013, F1_2013, A1_2013, and D2_2013. These were not resurveyed or replaced as they were located in parts of the BCAA that did not overlap with the two Biobank sites. For all biometric plots surveyed, locations that were considered likely to be representative of the mapped BVTs in their various condition states were targeted.

The final mapped BVTs and zones, together with the location of plots are shown in **Figure 12** together with a cumulative survey effort map for threatened flora that includes lands adjacent to the BCAA (**Figure 13**). Note that an additional three biometric plots were undertaken for the Biobank sites that are not used in this biocertification assessment due to their being representative of 'cleared' areas which will be improved under biobanking (see ELA 2015). Additional plots were also collected as part of the rezoning process (2013) but were not used in the biocertification assessment **(Figure 13**).

Threatened Fauna

Following advice from OEH in early 2016 regarding the assessment of potential breeding habitat for the Southern Myotis (i.e. any hollow bearing trees within 200m of permanent water should, be considered potential breeding habitat) and a recent record (December 2013) of the endangered Green and Golden Bell Frog at Biriwiri Creek, approximately 7km north of the BCAA, targeted survey for the GGBF and an assessment of potential breeding habitat for Southern Myotis was undertaken on 30 November and 7th and 12th of December 2016.

Details of the survey method, locations and results) are provided in **Appendix E** and summarised in **Figure 14**. The survey effort included the mapping of all HBTs within 200m of permanent water, diurnal assessment of these trees during the breeding season with the aid of a 'cherry picker" to visual inspect all accessible hollows, spotlight observations and anabat recording of bat activity at each cluster of hollows before and after dusk for sign of bats leaving potential roost sites and a diurnal and nocturnal assessment of potential GGBF habitat using spotlighting and call playback.

Whilst Southern Myotis was recording foraging in the BCAA (as it was in ELA 2014), there was no evidence of any roost or breeding sites within the BCAA.

Similarly the Green and Golden Bell Frog was not recorded in the BCAA.

Veg zone ID	BioMetric vegetation type	Condition	Ancillary code	Area	Plots required (BCAM)	Plots completed
1	Forest Red Gum - Rough-barked Apple grassy woodland on alluvial flats of the Cumberland Plain	Low	Sparse	0.44	1	1 (A01)
2	Grey Box - Forest Red Gum grassy woodland on flats of the Cumberland Plain	Moderate to good	Olive	2.29	1	2 (B01, B02)
3	Grey Box - Forest Red Gum grassy woodland on flats of the Cumberland Plain	Low	Native	2.49	1	2 (D01, D02)
4	Grey Box - Forest Red Gum grassy woodland on flats of the Cumberland Plain	Low	Scattered paddock trees	3.81	1	2 (B1_2013, C2_2013)*
5	Narrow-leaved Ironbark - Broad-leaved Ironbark - Grey Gum open forest of the edges of the Cumberland Plain	Moderate to good	Good North	2.04	1	1 (D1_2013)*
6	Narrow-leaved Ironbark - Broad-leaved Ironbark - Grey Gum open forest of the edges of the Cumberland Plain	Moderate to good	Thinned South	0.44	1	1 (F3_2013)*
7	Narrow-leaved Ironbark - Broad-leaved Ironbark - Grey Gum open forest of the edges of the Cumberland Plain	Moderate to good	Thinned North	0.78	1	1 (F2_2013)*

Veg zone ID	BioMetric vegetation type	Condition	Ancillary code	Area	Plots required (BCAM)	Plots completed
8	Narrow-leaved Ironbark - Broad-leaved Ironbark - Grey Gum open forest of the edges of the Cumberland Plain	Low	Good South	1.99	1	1 (F1_2013)*
9	Narrow-leaved Ironbark - Broad-leaved Ironbark - Grey Gum open forest of the edges of the Cumberland Plain	Low	Native	1.95	1	3 (G01, H01, H02)
10	Narrow-leaved Ironbark - Broad-leaved Ironbark - Grey Gum open forest of the edges of the Cumberland Plain	Low	Exotic	8.08	1	3 (E01, E02, E03)
11	Narrow-leaved Ironbark - Broad-leaved Ironbark - Grey Gum open forest of the edges of the Cumberland Plain	Low	Scattered paddock trees	5.33	1	3 (A1_2013*, A5_2016, A6_2016)
Total					12	20

* Plots undertaken by ELA (2014)

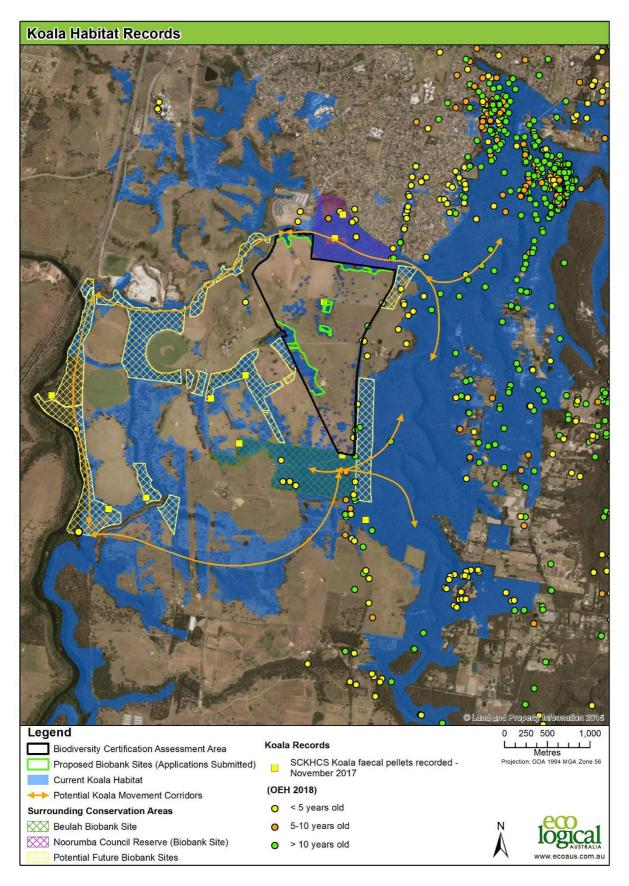


Figure 10: Regional records of Koala and potential movement corridors around the BCAA

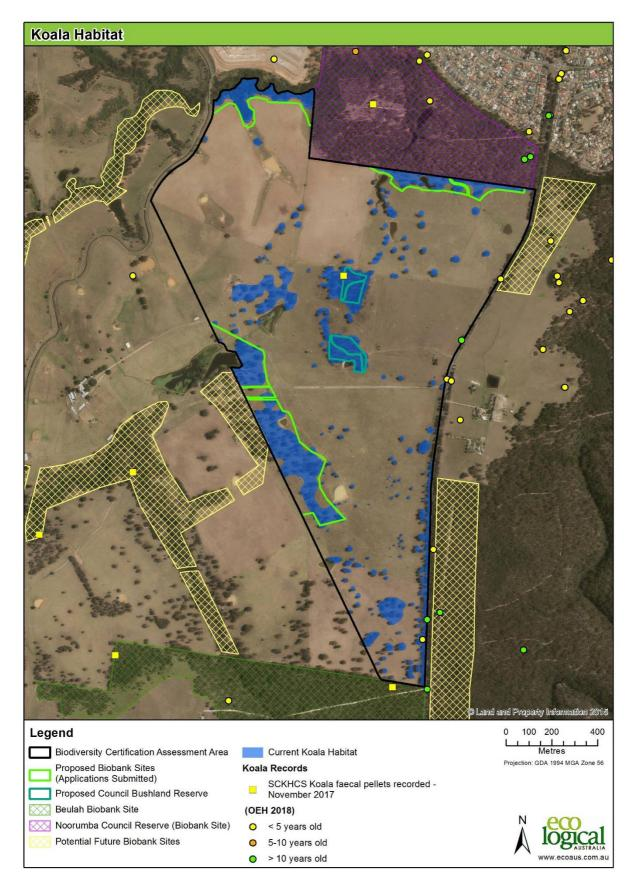


Figure 11: Assumed Koala habitat and records within the BCAA

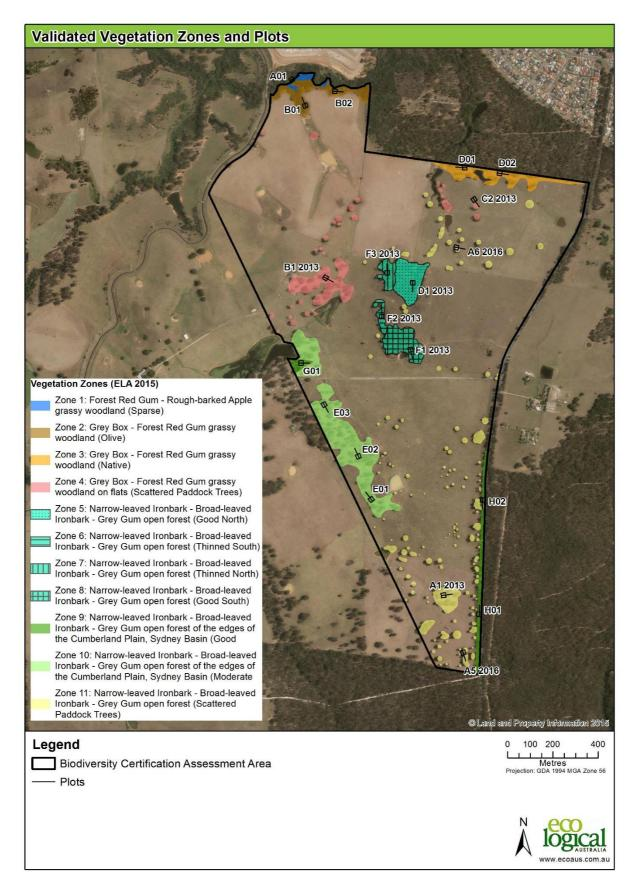


Figure 12: Validated Biometric Vegetation Types in BCAA and location of plots used in credit calculations

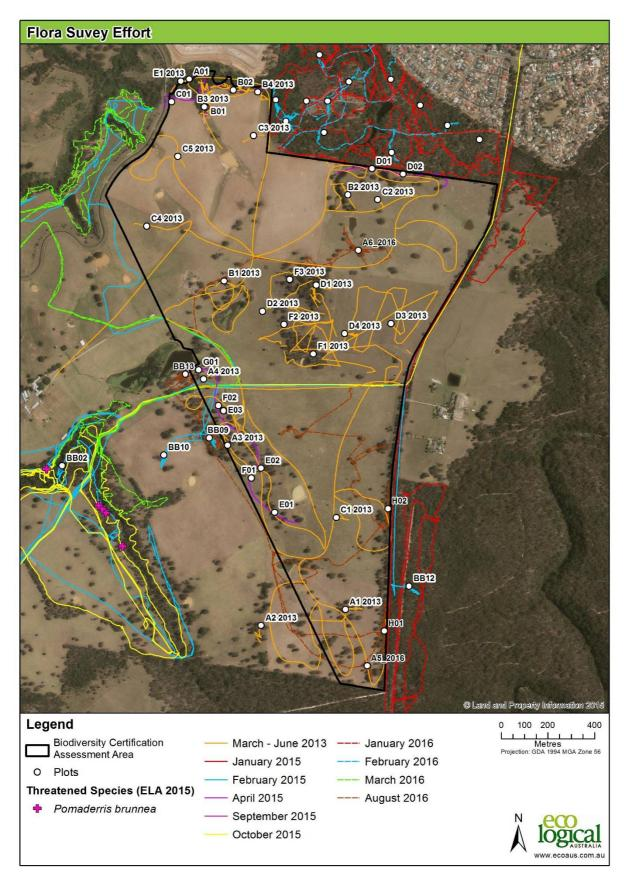


Figure 13: Combined threatened flora survey effort and plots for rezoning, biocertification and EPBC Act assessments

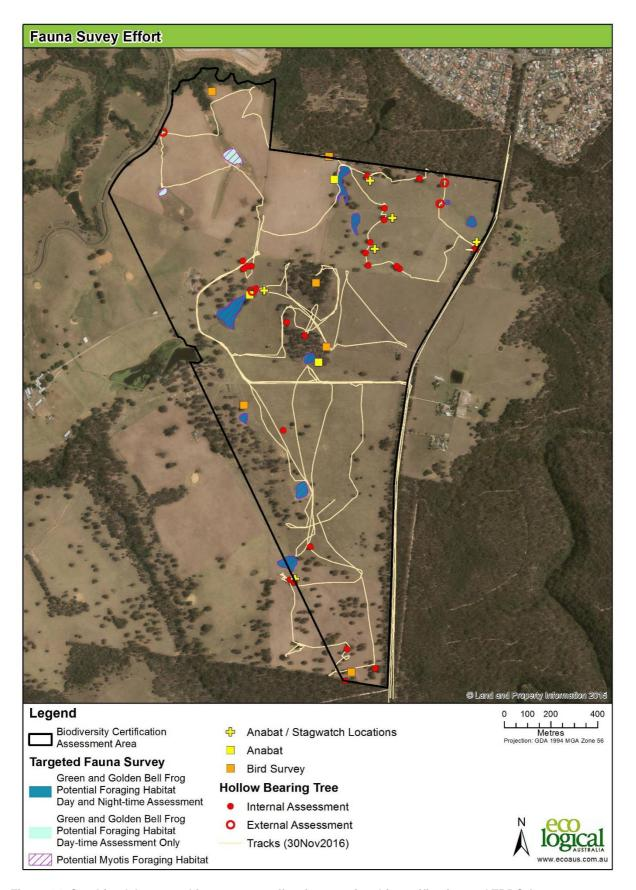


Figure 14: Combined threatened fauna survey effort for rezoning, biocertification and EPBC Act assessments

2.2 Results

2.2.1 Vegetation types and condition

Field survey confirmed three BVTs in the BCAA, and the presence of 11 'vegetation zones'. Field survey generally confirmed the boundaries of vegetation communities mapped by ELA (2006 and 2014), although the boundaries of some were refined and some patches were re-allocated to vegetation zones with corrected ancillary codes (see **Figure 12**).

Full profiles of each BVT within the BCAA, including the different ancillary codes identified, are provided in **Appendix F**.

2.2.2 Flora species

A total of 227 flora species were recorded in the biometric plots used for this assessment and adjacent lands. A full list of species recorded in plots is provided in **Appendix G**.

Threatened flora species

No threatened flora species were recorded in the BCAA by ELA during field survey in either 2006, 2013, 2015 or 2016. However, as outlined in Section 2.1.1, a possible specimen of *Eucalyptus benthamii* was recorded over 2 km away to the west on other parts of the Mt Gilead property (ELA 2006) and ELA has recorded multiple *Pomaderris brunnea* in a Woodhouse Creek, 500 m to the west of the BCAA in 2015 and 2016 as part of studies for a separate proposal.

The BCAA did not contain suitable habitat for any threatened flora species, largely due to the highly degraded nature of most parts of the site.

2.2.3 Fauna species

As outlined in Section 2.1.1, a total of 82 fauna species, comprising 58 birds, 13 microbats, five other mammals, three frogs, one reptile, and two fish, were recorded in the BCAA (ELA 2014). A full list of species recorded by ELA is provided in **Appendix H**. A detailed anabat report is provided in **Appendix I**.

In addition, the 2016 Green and Golden Bell Frog and Southern Myotis survey (**Appendix E**) recorded two additional frog species (Peron's Tree Frog, *Litoria peronii*, and Bleating Frog, *L. dentata*) and two bat species (the vulnerable Large-eared Pied Bat, *Chalinolobus dwyeri*, and Eastern Broad Nosed Bat, *Scotorepens orion*).

Threatened and migratory fauna species

As outlined in Section 2.1.1, seven threatened species and one migratory species were recorded in the BCAA (ELA 2014). These were Eastern Bentwing Bat, East-coast Freetail Bat, Eastern False Pipistrelle, Yellow-bellied Sheathtail Bat, Southern Myotis, Greater Broad-nosed Bat, Little Lorikeet, and Cattle Egret. As these species were recorded opportunistically or use the BCAA broadly, their locations are not displayed on a map.

There was potential for Little Eagle, Swift Parrot, Powerful Owl, Koala, Large-eared Pied Bat, Greyheaded Flying Fox, and some migratory species to occur in the BCAA given the presence of suitable habitat.

Of the above species, only one species, Koala, is classified as a species credit species and has been identified as being impacted by the land to be certified. The other species that have been recorded or have the potential to occur within the BCAA which are species credits species (Eastern Bentwing Bat, Southern Myotis, Grey-headed Flying Fox) have no breeding habitat within the land to be certified so do not require further assessment as species credit species.

Species Credit Habitat Maps

A total of 29.64 ha of habitat for Koala, was mapped on land proposed for biocertification, '*conservation areas*' and '*retained land*' in the BCAA (**Figure 11**).

2.2.4 Red flags

Vegetation types and other areas recognised as having regional or state biodiversity conservation significance.

^cForest Red Gum – Rough-barked Apple grassy woodland on alluvial flats of the Cumberland Plain, Sydney Basin Bioregion' comprises the EEC, RFEF, and 'Grey-Box – Forest Red Gum grassy woodlands on flats of the Southern Cumberland Plain, Sydney Basin Bioregion' and 'Narrow-leaved Ironbark – Broadleaved Ironbark – Grey Gum open forest of the edges of the Cumberland Plain, Sydney Basin Bioregion' comprise the CEECs, CPW and SSTF, respectively. These are red flag communities if they are in moderate to good condition.

There were only four vegetation zones that were assessed as being in moderate to good condition in the BCAA. These were comprised of '*Grey-Box* – *Forest Red Gum grassy woodlands on flats of the Southern Cumberland Plain, Sydney Basin Bioregion*' and '*Narrow-leaved Ironbark* – *Broad-leaved Ironbark* – *Grey Gum open forest of the edges of the Cumberland Plain, Sydney Basin Bioregion*'. As such, there is a small portion of CPW and SSTF in the BCAA that is red flag vegetation.

In addition, there is vegetation within riparian buffers of minor creeks present in the BCAA, and these are red flag areas in accordance with the BCAM.

The distribution of all red flag vegetation across the BCAA is shown in Figure 15.

Threatened species

There were no red flag threatened species that cannot withstand further loss recorded in the BCAA.

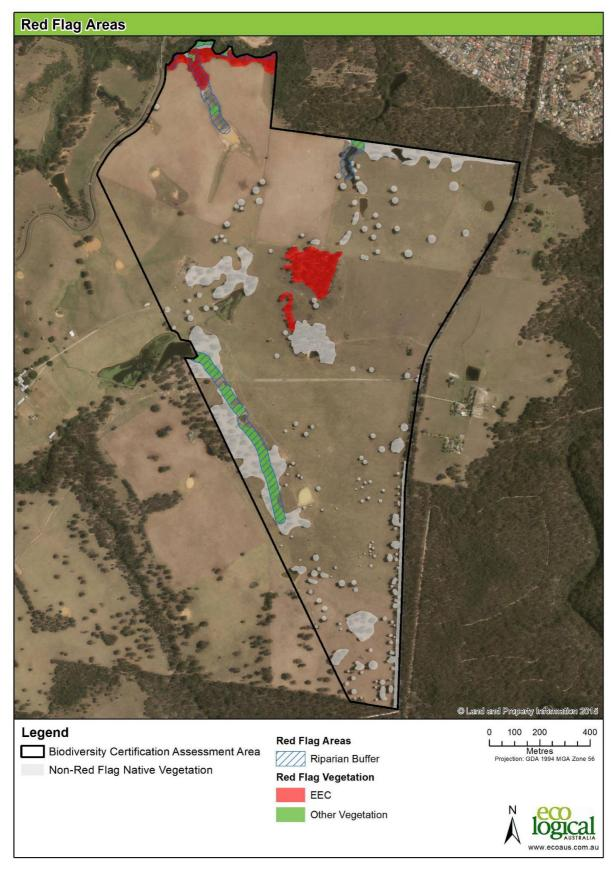


Figure 15: Red flag vegetation within the BCAA

Note other vegetation shown in this figure is in low condition and therefore not red flagged.

More Appropriate Local Data used in the Biocertification Assessment

The BCAM outlines the methods by which general biodiversity values are assessed and measured in the BCAA to determine whether the conferral of biodiversity certification on land, as demonstrated in the application for biodiversity certification, improves or maintains biodiversity values (DECCW 2011a). These methods, along with the methods by which measurements of threatened species, assessments of indirect impacts on biodiversity values, and calculations of ecosystem and species credits are made, were followed in the Biocertification Assessment (**Section 4**).

According to the methodology, BVTs are used as surrogates for assessing general biodiversity levels. Information on each BVT, including a description, the vegetation class and formation to which it belongs, and percent cleared value, are contained within the Vegetation Types Database held by the OEH. A range of quantitative measures that represent the benchmark conditions for vegetation types are contained within the Vegetation Benchmark Database, also held by the OEH. The Vegetation Benchmark Database is organised by CMA, and as such, information for the same BVTs that may occur across different CMAs are repeated across CMAs, although the range of measures representing benchmark conditions can differ between CMAs to reflect variations in BVTs across their range.

Generally, default data contained in the Vegetation Benchmark Database are used when undertaking an assessment of, and measuring, general biodiversity values. However, the BCAM specifies that the Director General may certify that 'more appropriate local data' (MALD) can be used instead of the data in this database, 'where local data more accurately reflects local environmental conditions' (section 3.4 of the BCAM). Benchmark data that more accurately reflect the local environmental conditions for a BVT may be collected from local reference sites, or obtained from relevant published sources. Data other than benchmark data may also be obtained from relevant published sources. The Director General must provide justifications for certifying the use of local data. The certified local data can then be used in applying the methodology.

ELA considered that some of the benchmark values for '*Grey-Box* – *Forest Red Gum grassy woodlands* on flats of the Southern Cumberland Plain, Sydney Basin Bioregion' and 'Narrow-leaved Ironbark – Broadleaved Ironbark – Grey Gum open forest of the edges of the Cumberland Plain, Sydney Basin Bioregion', as contained in the Vegetation Benchmark Database, were not accurate reflections of the benchmark condition of these BVTs. This is because the database contained low or benchmark values that were not consistent with the vegetation types i.e. zero values for hollow-bearing trees and length of fallen logs, which would be expected to have some hollows and logs when in benchmark condition.

ELA has previously consulted with the OEH on this matter with regard to '*Grey-Box – Forest Red Gum* grassy woodlands on flats of the Southern Cumberland Plain, Sydney Basin Bioregion'. An outcome of a previous discussion between ELA and Tim Hagar of the OEH was that 'local' benchmark data for the number of trees with hollows and for the length of fallen logs could be added for this BVT, with one and 50 m added for the number of trees with hollows and the length of fallen logs, respectively. This was to be consistent with other woodland/open forest vegetation types on the Cumberland Plain, and is consistent with the assessment undertaken for the Brownlow Hill Stages 1 and 2 Biobank Sites and other assessments undertaken by the OEH on the Cumberland Plain.

ELA also consulted with the OEH on this matter with regard to 'Narrow-leaved Ironbark – Broad-leaved Ironbark – Grey Gum open forest of the edges of the Cumberland Plain, Sydney Basin Bioregion' (email

correspondence with Tim Hager and John Seidel on 20 April 2015). The OEH advised that 'local' benchmark data for the number of trees with hollows and for the length of fallen logs could be added for this BVT, with one and 30 m added for the number of trees with hollows and the length of fallen logs, respectively. However, more recently, the Vegetation Information System (VIS) has been updated and these benchmarks have now been amended to one and 50 m for the number of trees with hollows and the length of fallen logs, respectively. It is also noted that the VIS now classifies SSTF as a Grassy Woodland Vegetation Formation rather than a Dry Sclerophyll Forest Formation.

As this is an error in the Biobanking Tool datasets, it is not considered that a formal application for the use of local benchmark data is required to be submitted to the OEH for approval. Accordingly, the local (or amended) benchmark values for the number of trees with hollows and the length of fallen logs in the two BVTs were used in this Biocertification Assessment (**Section 4**).

4 Biocertification Credit Assessment

This section details the results of the biodiversity certification assessment conducted to the requirements of the BCAM. Information is technical in nature, and relies on a broad understanding of the BCAM to understand the methods applied. Readers should make themselves familiar with the BCAM before reviewing this section of the document.

4.1 Biodiversity certification assessment area

The BCAA is shown in Figure 3 and is comprised of:

- Lands proposed for biodiversity certification impacts to native vegetation and threatened species habitat in these areas 'requires' biodiversity credits;
- Land proposed for conservation generates biodiversity credits; and
- Lands where the current land use will be retained (retained lands) neither requires nor generates biodiversity credits.

The footprint proposed for biocertification is 165.55 ha (10.79 ha of which comprises native vegetation as defined by the BCAM) (**Table 6** and **Figure 3**). The land proposed for conservation totals 2.67 ha, all of which has been mapped as native vegetation (with a further 0.94 ha of red flagged vegetation in a 30m buffer areas classified as 'retained' land that will not generate credits but will be managed for conservation (see **Section 4.7**). 40.67 ha of land has been identified as neither impacted or subject to conservation measures, and has therefore been assessed as 'retained land' (i.e. credits are neither required nor generated), however the retained land includes 18.88 ha in two proposed biobank sites that will be registered prior to the determination of the biocertification application and provide the majority of credits required for the assessment.

Development footprint	Area (ha)	% of BCAA	Area of native vegetation (ha)	% of native vegetation
Land proposed for Biodiversity Certification (Development)	165.55	79.25	10.79	36.40
Land proposed for conservation	2.67	1.28	2.67	9.00
Retained lands (land excluded from this assessment but including submitted biobank sites)	40.67	19.47	16.19	54.60
Total	208.89	100	29.64	100

Table 6: Land use breakdown

4.2 Vegetation mapping and zones

As outlined in **Section 2.1.2**, three BVTs were identified in the BCAA (**Table 7**). There was 29.64 ha of vegetation mapped in total, with the dominant vegetation type being '*Narrow-leaved Ironbark - Broad-leaved Ironbark - Grey Gum open forest of the edges of the Cumberland Plain, Sydney Basin*' (20.61 ha). The BCAA also supported 8.59 ha of '*Grey Box - Forest Red Gum grassy woodland on flats of the Cumberland Plain, Sydney Basin*', 0.44 ha of '*Forest Red Gum – Rough-barked Apple grassy woodland*

on alluvial flats of the Cumberland Plain, Sydney Basin Bioregion' and 179.25 ha of 'cleared' land, which in the context of the BCAM includes exotic vegetation.

Table 7: Area of vegetati	ion within the BCAA
---------------------------	---------------------

Biometric vegetation type	Area (ha)
Forest Red Gum – Rough-barked Apple grassy woodland on alluvial flats of the Cumberland Plain, Sydney Basin Bioregion	0.44
Grey-Box – Forest Red Gum grassy woodlands on flats of the Southern Cumberland Plain, Sydney Basin Bioregion	8.59
Narrow-leaved Ironbark – Broad-leaved Ironbark – Grey Gum open forest of the edges of the Cumberland Plain, Sydney Basin Bioregion	20.61
Cleared	179.25
Total	208.89

The three vegetation types were separated into 11 vegetation zones for this assessment (**Table 8**). Four zones were mapped in 'moderate to good' condition and eight vegetation zones were mapped in 'low condition'.

Table 8: Area of vegetation zones assessed within the BCAA

					Area (ha	a)	
Veg zone ID	Biometric vegetation type	Condition ¹	Ancillary code	Land proposed for biodiversity certification	Land proposed for conservation	Retained land ²	Total
1	Forest Red Gum – Rough-barked Apple grassy woodland on alluvial flats of the Cumberland Plain, Sydney Basin Bioregion	Low	Sparse	0	0	0.44	0.44
2	Grey-Box – Forest Red Gum grassy woodlands on flats of the Southern Cumberland Plain, Sydney Basin Bioregion	Moderate to good	Olive	0	0	2.29	2.29
3	Grey-Box – Forest Red Gum grassy woodlands on flats of the Southern Cumberland Plain, Sydney Basin Bioregion	Low	Native	0.15	0	2.34	2.49
4	Grey-Box – Forest Red Gum grassy woodlands on flats of the Southern Cumberland Plain, Sydney Basin Bioregion	Low	Scattered paddock trees	2.28	0	1.53	3.81
5	Narrow-leaved Ironbark – Broad-leaved Ironbark – Grey Gum open forest of the edges of the Cumberland Plain, Sydney Basin Bioregion	Moderate to good	Good North	0.19	1.12	0.73	2.04
6	Narrow-leaved Ironbark – Broad-leaved Ironbark – Grey Gum open forest of the edges of the Cumberland Plain, Sydney Basin Bioregion	Moderate to good	Thinned South	0.42	0.02	0	0.44

				Area (ha)				
Veg zone ID	Biometric vegetation type	Condition ¹	Ancillary code	Land proposed for biodiversity certification	Land proposed for conservation	Retained land ²	Total	
7	Narrow-leaved Ironbark – Broad-leaved Ironbark – Grey Gum open forest of the edges of the Cumberland Plain, Sydney Basin Bioregion	Moderate to good	Thinned North	0.76	0	0.02	0.78	
8	Narrow-leaved Ironbark – Broad-leaved Ironbark – Grey Gum open forest of the edges of the Cumberland Plain, Sydney Basin Bioregion	Low	Good South	0.47	1.52	0	1.99	
9	Narrow-leaved Ironbark – Broad-leaved Ironbark – Grey Gum open forest of the edges of the Cumberland Plain, Sydney Basin Bioregion	Low	Native	1.54	0	0.41	1.95	
10	Narrow-leaved Ironbark – Broad-leaved Ironbark – Grey Gum open forest of the edges of the Cumberland Plain, Sydney Basin Bioregion	Low	Exotic	0.23	0	7.85	8.08	
11	Narrow-leaved Ironbark – Broad-leaved Ironbark – Grey Gum open forest of the edges of the Cumberland Plain, Sydney Basin Bioregion	Low	Scattered paddock trees	4.75	0	0.58	5.33	
Total				10.79	2.67	16.19	29.64	

¹ Condition as defined by the BCAM

² Not assessed as area neither requires or generates credits

4.3 Transect/Plot data and site value scores

Appendix 4 of the BCAM defines the minimum number of transects/plots required per vegetation zone area (DECCW 2011a). Data from a total of 20 BioMetric vegetation transects/plots were collected across the BCAA, with a transect/plot requirement of 12 transects/plots (**Table 5**). The collected transect/plot data is provided in **Appendix J**.

Current site value and future site value scores were calculated for each vegetation zone using the transect/plot data collected. The BCAM credit calculator was used to produce the current and future site value scores for development and conservation areas (**Table 9**). Note that some changes were made to default settings for future site scores. Additional gains within conservation areas were calculated above default for three site attributes: the length of fallen logs (vegetation zones 5 and 8), native mid-storey cover, and native groundcover (grass)(vegetation zone 8) as shown in **Figure 20**, in line with the rules set out in Appendix 4 of the BCAM. This was done as it is proposed that logs will be brought into the conservation areas from the adjoining development areas. Also, supplementary planting of mid-storey species is proposed. This will both increase native mid-storey cover and decrease native grass cover (through shading which will thin native grass) over time.

Veg zone ID	Biometric vegetation type	Ancillary code	Current site value score (if left as Retained Land)	Future site value score (after Development)	Future site value score (if proposed for Conservation)
1	Forest Red Gum – Rough-barked Apple grassy woodland on alluvial flats of the Cumberland Plain, Sydney Basin Bioregion	Sparse	13.02	N/A	N/A
2	Grey-Box – Forest Red Gum grassy woodlands on flats of the Southern Cumberland Plain, Sydney Basin Bioregion	Olive	38.02	N/A	N/A
3	Grey-Box – Forest Red Gum grassy woodlands on flats of the Southern Cumberland Plain, Sydney Basin Bioregion	Native	26.04	0	N/A
4	Grey-Box – Forest Red Gum grassy woodlands on flats of the Southern Cumberland Plain, Sydney Basin Bioregion	Scattered paddock trees	22.40	0	N/A
5	Narrow-leaved Ironbark – Broad-leaved Ironbark – Grey Gum open forest of the edges of the Cumberland Plain, Sydney Basin Bioregion	Good North	63.54	0	82.00

Veg zone ID	Biometric vegetation type	Ancillary code	Current site value score (if left as Retained Land)	Future site value score (after Development)	Future site value score (if proposed for Conservation)
6	Narrow-leaved Ironbark – Broad-leaved Ironbark – Grey Gum open forest of the edges of the Cumberland Plain, Sydney Basin Bioregion	Thinned South	36.46	0	54.00
7	Narrow-leaved Ironbark – Broad-leaved Ironbark – Grey Gum open forest of the edges of the Cumberland Plain, Sydney Basin Bioregion	Thinned North	36.28	0	59.00
8	Narrow-leaved Ironbark – Broad-leaved Ironbark – Grey Gum open forest of the edges of the Cumberland Plain, Sydney Basin Bioregion	Good South	25.52	0	49.00
9	Narrow-leaved Ironbark – Broad-leaved Ironbark – Grey Gum open forest of the edges of the Cumberland Plain, Sydney Basin Bioregion	Native	26.04	0	N/A
10	Narrow-leaved Ironbark – Broad-leaved Ironbark – Grey Gum open forest of the edges of the Cumberland Plain, Sydney Basin Bioregion	Exotic	25.00	0	N/A
11	Narrow-leaved Ironbark – Broad-leaved Ironbark – Grey Gum open forest of the edges of the Cumberland Plain, Sydney Basin Bioregion	Scattered paddock trees	19.79	0	N/A

4.4 Landscape Score

The credit calculator calculated a landscape value score of **8.5** for the land to be certified, and a score of **4.7** for the land subject to conservation measures. The landscape value is calculated from the sum of the scores obtained from the following three attributes:

- percent native vegetation cover in the landscape
- connectivity value
- adjacent remnant area determined according to the Mitchell landscape in which most of the land proposed for biocertification occurs.

Scores for each landscape attribute for 'land to be certified' and 'land subject to conservation measures', as well as an explanation of how the scores were determined, are provided in the sub sections below.

4.4.1 Percent Native Vegetation Cover Score

The percent native vegetation cover calculation was completed within a single 1,000 ha circle (**Figure 16**). The area of vegetation cover was digitised from an aerial photograph at a scale of approximately 1:10,000. The results of the assessment are contained in **Table 10**.

A pre-certification score of **15** was determined with 451 ha (451/1,000 = 45.1%) native vegetation mapped within the 41-50% native vegetation cover class. Vegetation clearance would result in 440 ha of vegetation cover (44.0%) remaining in the assessment circle. The post certification score is also **15** because vegetation cover falls within the same 10% increment (41-50%).

	Pre-certification			Post-certification			
Circle	Area of vegetation within assessment circle (ha)	Native vegetation cover class (%)	Score	Area of vegetation within assessment circle (ha)	Native vegetation cover class (%)	Score	
1 (1,000ha)	451 (45.1%)	41-50%	15	440 (44.0%)	41-50%	15	

Table 10: Native vegetation cover in assessment circle

The land subject to conservation measures (post-biodiversity certification) is 2.67 ha, all of which is currently vegetated land. Therefore (using Table 3 of the BCAM) a gain of **2.2** is recorded for the percent native vegetation score after conferral of biodiversity certification.

4.4.2 Connectivity Value

The current connectivity value of the site was assessed according to Section 3.7.2 of the BCAM. There are three components of connectivity; these are areas approved as a 'state' or 'regional' biodiversity links by the Director General, the hierarchy and riparian zone width of water courses in accordance with Appendix 1 of the BCAM and an assessment of vegetation connectivity. At a meeting with the OEH on January 2015, the OEH officers confirmed that there were currently no state or regional biodiversity links relevant to the BCAA.

'Minor creeks' and 'minor watercourses', defined as a 'local biodiversity link', and patches of vegetation that conform to the criteria of a local biodiversity link (moderate to good condition, has a patch size >1 ha which is separated by <30 m), occur on land to be developed (**Figure 17**: Connectivity). They do not occur on land subject to conservation measures. According to Table 4 of the BCAM the score for a local biodiversity link is located on land proposed for biodiversity certification and will be impacted it was allocated a score of zero after development (**Table 11**). The vegetation on land subject to conservation had a width greater than 30 m but did not link with areas of native vegetation in moderate to good condition greater than 30 ha. Given this, there was no local link on land subject to conservation measures, and a score of zero was allocated.

Connectivity score	Pre-certification	Post-certification		
Land to be certified	6	0		
Land subject to conservation measures	0	0		

4.4.3 Adjacent Remnant Area

The BCAA predominantly occurs on the Cumberland Plain Mitchell Landscape which is 89% cleared. The vegetation on site is not well connected given the areas of moderate to good vegetation are separated by areas of low condition vegetation and cleared land, resulting in an adjacent remnant area (ARA) of 2.83 ha (**Figure 17**). This receives a score of **2.5** for Mitchell Landscapes within the 70-90% cleared range.

The land subject to conservation measures also occurs within the same Cumberland Plain Mitchell Landscape with the same ARA of 2.83 ha. Therefore the score allocated for the conservation lands is also **2.5**.

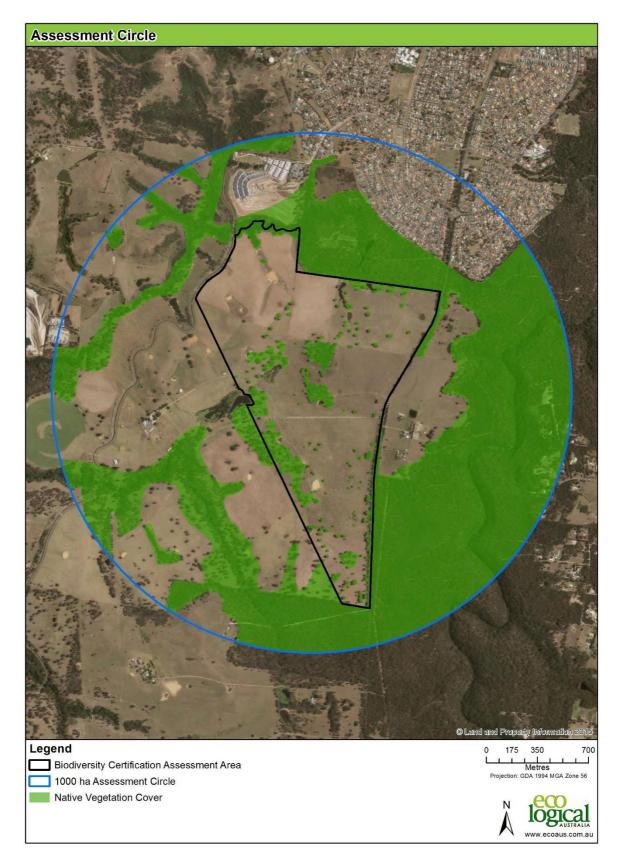


Figure 16: Assessment circle

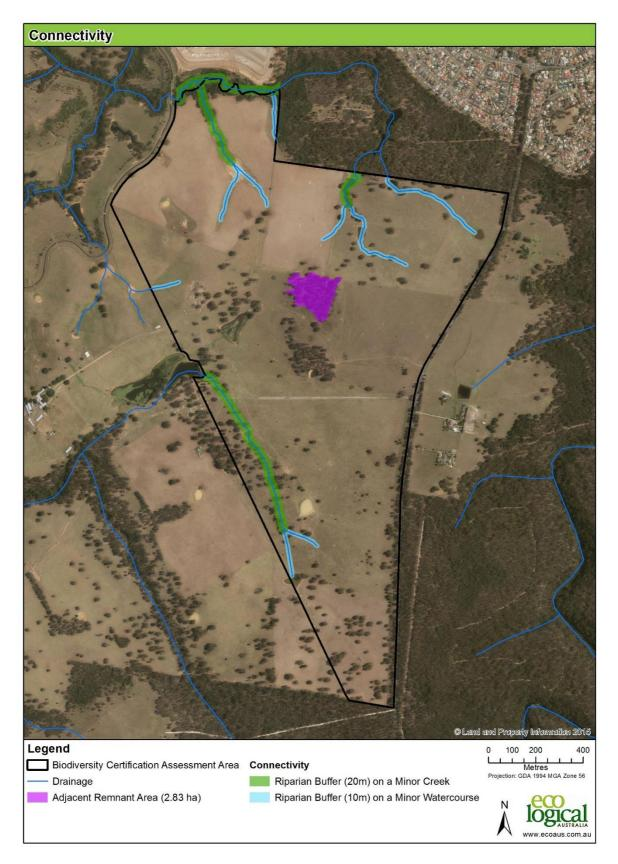


Figure 17: Connectivity

Note: the vegetation surrounding the ARA is in Biometric low condition or > 30m apart and therefore not part of the ARA calculation.

4.5 Red Flags

The BVTs, 'Forest Red Gum – Rough-barked Apple grassy woodland on alluvial flats of the Cumberland Plain, Sydney Basin Bioregion' has been identified as comprising an EEC (RFEF), while 'Grey-Box – Forest Red Gum grassy woodlands on flats of the Southern Cumberland Plain, Sydney Basin Bioregion' and 'Narrow-leaved Ironbark – Broad-leaved Ironbark – Grey Gum open forest of the edges of the Cumberland Plain, Sydney Basin Bioregion' have been identified as comprising two CEECs (CPW and SSTF). These are also classified as over-cleared vegetation types (>70% of original extent in the CMA cleared; DECC 2008a). These vegetation types are therefore 'red-flagged' when in moderate to good condition under the BCAM.

Seven zones of the vegetation types identified as CEECs/EECs were in 'low' condition because the site value score for these vegetation zones was less than 34/100. Accordingly, these vegetation zones are not red flagged.

Only four zones (zones 2, 5, 6 and 7) comprising 5.55 ha of vegetation, had a site value score greater than 34/100.

There were also 3.01 of vegetation within a 20 m buffer area of a minor creek within the BCAA which classifies as red flag vegetation.

The area of impacted red flagged vegetation is shown in **Table 12** and **Figure 20**. Red flag areas should be avoided and can only be impacted in accordance with certain rules outlined in Section 2.4 of the BCAM.

A total of 8.56 ha of red flagged vegetation/areas is present within the BCAA of which 1.37 ha of EECs in moderate to good condition (42.02% of red flagged EECs) and 0.12 ha of vegetation within riparian buffers (3.99% of vegetation in riparian buffers) would be impacted by the proposal. A red flag variation request prepared in accordance with the criteria set out in Section 2.4 of the BCAM is provided in **Section 5**. It is noted that a red flag variation request must be assessed and approved by the OEH before biodiversity certification can be conferred.

In accordance with the procedures outlined by the OEH in undertaking a biocertification assessment, the OEH were consulted to determine whether a red flag impact and request for variation of this magnitude would likely be approved by the Director-General of the OEH. At a meeting with the OEH in January 2015, OEH officers indicated that a red flag variation for this area was likely to be approved.

Red flag vegetation (BVTs)	CEEC name	% Cleared within CMA	Red Flag Area within BCAA (ha)	Red Flag Area impacted (ha)	Proportion impacted (%)
Grey-Box – Forest Red Gum grassy woodlands on flats of the Southern Cumberland Plain, Sydney Basin Bioregion	Cumberland Plain Woodland in the Sydney Basin Bioregion	95%	2.29	0	0
Narrow-leaved Ironbark – Broad- leaved Ironbark – Grey Gum open forest of the edges of the Cumberland Plain, Sydney Basin Bioregion	Shale Sandstone Transition Forest in the Sydney Basin Bioregion	80%	3.26	1.37	42.02
Vegetation within riparian buffers	NA	NA	3.01	0.12	3.99%
Total	8.56	1.49	17.41		

Table 12: Impacts to red flagged vegetation

4.6 Indirect Impacts

The BCAM requires that any application for formal biodiversity certification must demonstrate how the "proposed ownership, management, zoning and development controls of the land proposed for biodiversity certification is intended to mitigate any indirect impacts on biodiversity values" (DECCW 2011a).

Indirect impacts have been considered in accordance with the BCAM and have been determined to be negligible on the basis that all direct impacts have been assessed on the assumption of complete loss of all biodiversity values including where these losses are only partial e.g. for Asset Protection Zones (APZs) and the outer perimeter of the proposed residential footprint largely adjoins cleared rural land (and thus negligible in direct impacts) or areas that will be used for recreational purposes and include landscape plantings and active ongoing management. In effect the APZ areas will provide a buffer between the development lands and the adjacent (off-site) conservation areas, thereby mitigating and buffering any indirect impacts such as increased weeds, run-off, changed noise and light conditions.

There is potential for some indirect impacts resulting from the fragmentation of movement corridors or loss of foraging opportunities for some species. For example, removal of vegetation, including scattered paddock trees, and their replacement with residential housing, could impede the movements of the species credit species, Koala, as well as other fauna species, in an east-west and north-south direction. However, movement corridors will remain in the local landscape in the form of retained areas and proposed Biobank sites. In addition, there are a number of proposed Biobank sites and other reserves adjacent to the BCAA (**Figure 2**). The proposed Biobank site south west of the BCAA will continue to link vegetation within the Macarthur-Onslow Mt Gilead Biobank Site that lies in *'retained land – existing conservation measures'* to vegetation in the south of the BCAA, which further links to vegetation east of Appin Road. Also, the proposed Biobank sites to the north west and north east of the BCAA will continue to link vegetation within the Noorumba-Mt Gilead Biobank Site that lies within *'retained land – existing conservation measures'* to vegetation west and east of the BCAA.

Whilst all impacts within the land to be certified have been calculated on the assumption of complete loss, the following mitigation measures have been included to minimise impacts and address indirect impacts to areas proposed for conservation and retained areas:

- Any hollow-bearing trees that potentially contain roosting and breeding habitat for threatened microbats will be identified and retained in non-conservation areas where possible; and
- Any trees and hollows removed under the supervision of a fauna ecologist from trees, including hollow-bearing trees, that cannot be retained will be relocated to within 'conservation areas' and 'retained land existing conservation measures'.

4.7 Buffers on Red flag areas

Where a proposed conservation measure is used to protect land that is a red flag area, the area of the proposed conservation measure must include a buffer to mitigate any negative indirect impacts from development following the conferral of biocertification. The buffer area may be secured via a conservation measure and used to offset the impacts of biodiversity certification, or it may be a retained area in the biocertification assessment area (and not generate any credits) (see Section 6 of the BCAM).

In consultation with OEH it was determined that an appropriate buffer for the red flag vegetation in the proposed conservation area would be 30 m and this could be partly comprised by any perimeter roads separating development from the proposed conservation area and should be classified as a 'retained area' within the BCAA.

A retained area has been identified around the red flag vegetation in the proposed conservation area shown in **Figure 19**, it is noted that this reduces the conservation area by 0.94 ha, however, this retained area will still be managed as part of the conservation area as outlined in **Section 6.3 and 6.7**.

The roads surrounding this conservation buffer area will be fully curbed and guttered with piped stormwater management that will not flow into the conservation area of buffer area.



Figure 18: Impacted Red Flag vegetation



Figure 19: Buffers to areas of conserved red flag vegetation

4.8 Credit Calculations

4.8.1 Ecosystem Credits

Ecosystem credits have been calculated for the loss of vegetation resulting from the proposed development. In total, **132** ecosystem credits are required for the development of the area (**Table 13**).

As defined in the BCAM, different levels of protection and management for conservation lands results in the generation of a different number of credits as outlined below:

- Areas that are managed and funded in perpetuity (i.e. Biobank sites or national parks) 100% credit entitlement potentially generating 20 credits;
- Areas that are managed in perpetuity (e.g. classification and management of land as community land 'Natural Area' under the Local Government Act 1993 and adoption of a Plan of Management etc) 90% credit entitlement potentially generating **18** credits; and
- Areas that are secured through a planning instrument (i.e. environmental zoning) 25% credit entitlement potentially generating **5** credits.

It is proposed that the land subject to conservation measures within the BCAA will be secured by transferring the land to Campbelltown City Council as a Natural Area – Bushland Reserve, and registering the area as a Biobank site, as described in **Section 6** of this report – Biodiversity Certification Strategy, thus generating **20** ecosystem credits as a 100% conservation measure. **Table 13** shows the number of credits generated per vegetation zone for the different levels of protection and management for conservation lands.

There will thus be a deficit of **112** credits (**28** CPW credits and **84** SSTF credits) (**Table 13**). The remaining credits required will be generated by the two proposed Biobank sites (Noorumba-Mt Gilead and Macarthur-Onslow Mt Gilead Biobank sites) that will be registered prior to this application for biodiversity certification being determined and retired in accordance with the commitments in **Section 6** of this report.

The two biobank sites will generate **74** CPW and **120** STF credits respectively (see ELA 2018a and b and **Appendices K** and **L**), i.e. meeting the full credit deficit.

4.8.2 Species credits

Species credit requirements have been calculated for Koala, which has been assumed to be present for this assessment in the '*land to be certified*', and a species polygon for likely habitat has been mapped. No other threatened fauna or flora species requiring species credits were detected and therefore have not been calculated for species credit requirements.

A total of **284** species credits are required for Koala for the land proposed to be certified (**Table 14**).

The two Biobank sites that will be registered prior to this application for biodiversity certification being determined, Noorumba-Mt Gilead and Macarthur-Onslow Mt Gilead Biobank Sites (ELA 2018a and b), will generate **48** and **85** credits for Koala respectively (100% conservation measures for Biobank sites). This leaves a deficit of **151** Koala credits which have been purchased from the adjacent Noorumba Reserve Biobank site (Biobank Agreement No. 239).

It is noted that whilst the proposed **3.61** ha conservation area has been mapped as Koala habitat within the BCAA, with the potential to generate **22** Koala credits (**Figure 11**), a claim for these 22 Koala credits has not been made for credits.

Table 13: Final ecosystem credit results

Vea	Veg				Credits generated		Credit status			Credit status summary	
zone ID	Biometric vegetation type	Condition	Ancillary code	Credits required	100%	90%	25%	100%	90%	25%	for vegetation types based on 100% conservation measure
1	Forest Red Gum – Rough-barked Apple grassy woodland on alluvial flats of the Cumberland Plain, Sydney Basin Bioregion	Low	Sparse	-	0	0	0	0	0	0	0
2	Grey-Box – Forest Red Gum grassy woodlands on flats of the Southern Cumberland Plain, Sydney Basin Bioregion	Moderate to good	Olive	-	0	0	0	0	0	0	
3	Grey-Box – Forest Red Gum grassy woodlands on flats of the Southern Cumberland Plain, Sydney Basin Bioregion	Low	Native	2	0	0	0	-2	-2	-2	-28
4	Grey-Box – Forest Red Gum grassy woodlands on flats of the Southern Cumberland Plain, Sydney Basin Bioregion	Low	Scattered paddock trees	26	0	0	0	-26	-26	-26	
5	Narrow-leaved Ironbark – Broad-leaved Ironbark – Grey Gum open forest of the edges of the Cumberland Plain, Sydney Basin Bioregion	Moderate to good	Good North	5	8	7	2	3	2	-3	
6	Narrow-leaved Ironbark – Broad-leaved Ironbark – Grey Gum open forest of the edges of the Cumberland Plain, Sydney Basin Bioregion	Moderate to good	Thinned South	7	0	0	0	-7	-7	-7	
7	Narrow-leaved Ironbark – Broad-leaved Ironbark – Grey Gum open forest of the edges of the Cumberland Plain, Sydney Basin Bioregion	Moderate to good	Thinned North	13	0	0	0	-13	-13	-13	
8	Narrow-leaved Ironbark – Broad-leaved Ironbark – Grey Gum open forest of the edges of the Cumberland Plain, Sydney Basin Bioregion	Low	Good South	6	12	11	3	6	5	-3	-84
9	Narrow-leaved Ironbark – Broad-leaved Ironbark – Grey Gum open forest of the edges of the Cumberland Plain, Sydney Basin Bioregion	Low	Native	20	0	0	0	-20	-20	-20	
10	Narrow-leaved Ironbark – Broad-leaved Ironbark – Grey Gum open forest of the edges of the Cumberland Plain, Sydney Basin Bioregion	Low	Exotic	3	0	0	0	-3	-3	-3	
11	Narrow-leaved Ironbark – Broad-leaved Ironbark – Grey Gum open forest of the edges of the Cumberland Plain, Sydney Basin Bioregion	Low	Scattered paddock trees	50	0	0	0	-50	-50	-50	
Total				132	20	18	5	-112	-114	-127	-112

Table 14: Final species credit results

Habitat	Area impacted (ha)	Credits required			
Koala	10.79	284			

Mt Gilead - Biodiversity Certification Assessment & Biocertification Strategy

5 Red Flag Variation Request

5.1 Impact on Red Flagged Areas

The Biodiversity Assessment Report for the ecological values within the BCAA (**Section 2**) identified '*red flags*' as defined by the BCAM, some of which would be impacted by the land proposed for biocertification. The BCAM requires each of the criteria set out in Section 2.4 of the BCAM to be addressed in order for the Director-General to be satisfied that impacts to these '*red flags*' are able to be offset. This section addresses this requirement.

A red flag is triggered under the BCAM when there is an impact on any of the following:

- a vegetation type >70% cleared in the CMA for which it is mapped (not in 'low condition')
- a CEEC or EEC listed under the TSC Act or EPBC Act (not in 'low condition')
- a threatened species that cannot withstand further loss
- areas of vegetation recognised as having regional or state biodiversity conservation significance (including vegetation within a riparian buffer 20m either side of a minor creek as defined by Appendix 1 of the BCAM)

The Biodiversity Certification Operational Manual (OEH 2015c) states that <u>each</u> red flag area within the proposed biodiversity certification area should be numbered and listed in a table and shown on a map. Each red flag area impacted will require a separate red flag variation request unless the responses are the same for each entity, i.e. vegetation type is the same, patches are of similar condition, patches have the same connectivity etc.

The BVTs recorded within the BCAA are equivalent to '*River-Flat Eucalypt Forest on the Coastal Floodplains of the New South Wales North Coast, Sydney Basin and South East Corner Bioregion*' (RFEF), which is an EEC listed on the schedules of the TSC Act, and '*Cumberland Plain Woodland in the Sydney Basin Bioregion*' (CPW) and '*Shale Sandstone Transition Forest in the Sydney Basin Bioregion*' (SSTF), which are CEECs listed on the schedules of the TSC Act. Parts of the BVTs are also equivalent to CPW and SSTF listed under the EPBC Act. Areas of CEECs and EECs are only considered as red flags if they are in moderate to good condition. Four out of 11 vegetation zones are in moderate to good condition, and three of these (zones 5, 6 and 7) will be impacted, totalling 1.37 ha. Vegetation zone 2 will not be impacted. There are no other vegetation types >70% cleared in the Hawkesbury Nepean CMA.

There is 3.01 ha of vegetation within the riparian buffer of a minor creek within the BCAA of which two patches (Patch 4 of 0.02 ha in vegetation zone 3 CPW) and Patch 5 of 0.10 ha in vegetation zone 4 CPW will be impacted.

There are no threatened species requiring species credits that cannot withstand further loss that will be impacted.

In accordance with the procedures outlined by the OEH in undertaking a biocertification assessment, the OEH were consulted in 2014 and 2015 to determine whether a red flag impact and request for variation of this magnitude would likely be approved by the Director-General of the OEH. At meetings with the OEH in 2015 the OEH officers advised that the impacts to the red flag areas were likely to be supported due to the small areas involved and the extent of these vegetation types proposed for conservation measures within the BCAA.

Impacts on red flagged areas according to vegetation zones are shown in **Table 15.** The distribution of red flag vegetation on land proposed for biodiversity certification is discussed below for each of the red flag variation criteria outlined in section 2.4 of the BCAM, and are shown in **Figure 20**, along with red flag vegetation that will be conserved or retained.

Table	15:	Impacted	red flag	vegetation
-------	-----	----------	----------	------------

Veg zone ID	Biometric vegetation type	CEEC	Condition	EEC Area impacte d (ha)	Vegetation within Riparian Buffer impacted (ha)
3	Grey-Box – Forest Red Gum grassy woodlands on flats of the Southern Cumberland Plain, Sydney Basin Bioregion	Cumberland Plain Woodland in the Sydney Basin Bioregion	Low		0.02
4	Grey-Box – Forest Red Gum grassy woodlands on flats of the Southern Cumberland Plain, Sydney Basin Bioregion	Cumberland Plain Woodland in the Sydney Basin Bioregion	Low		0.10
5	Narrow-leaved Ironbark – Broad-leaved Ironbark – Grey Gum open forest of the edges of the Cumberland Plain, Sydney Basin Bioregion	Shale Sandstone Transition Forest in the Sydney Basin Bioregion	Moderate to good (Good North)	0.19	
6	Narrow-leaved Ironbark – Broad-leaved Ironbark – Grey Gum open forest of the edges of the Cumberland Plain, Sydney Basin Bioregion	Shale Sandstone Transition Forest in the Sydney Basin Bioregion	Moderate to good (Thinned South)	0.42	
7	Narrow-leaved Ironbark – Broad-leaved Ironbark – Grey Gum open forest of the edges of the Cumberland Plain, Sydney Basin Bioregion	Shale Sandstone Transition Forest in the Sydney Basin Bioregion	Moderate to good (Thinned North)	0.78	
Total				1.37	0.12

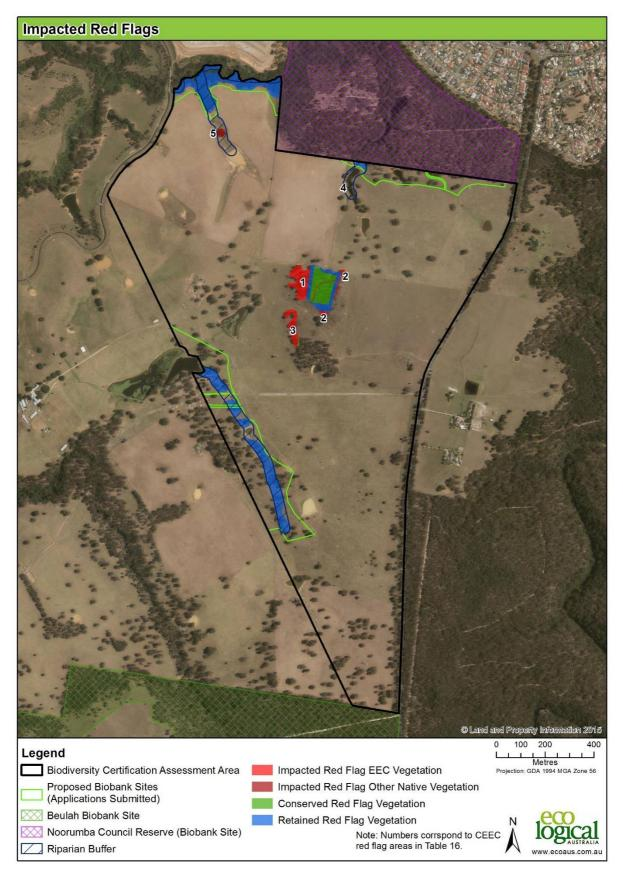


Figure 20: Impacted, conserved and retained red flag vegetation

Note: The scattered trees in the assessment area do not constitute red flags as their site value score < 34.

5.2 Red Flag Variation Criteria

The presence of Red Flags within the proposed development area means that Biocertification of the land cannot be conferred unless a red flag variation is granted by the Director General of the OEH. An application for a red flag variation must satisfactorily address the criteria in Section 2.4 of the BCAM (DECCW 2011a) for a proposal to be regarded as improving or maintaining biodiversity values.

Firstly, as outlined in Section 2.4.1 of the BCAM, the feasibility of options to avoid impacts on red flag area(s) where biodiversity certification is conferred must be addressed.

In addition, the following criteria, as outlined in Section 2.4.2 of the BCAM, must be addressed for a vegetation type which is greater than 70% cleared or is a CEEC or EEC:

- 1. Viability must be low or not viable (Section 2.4.2.1 of the BCAM)
- 2. Contribution to regional biodiversity values must be low (Section 2.4.2.2 of the BCAM)

The following criteria, as outlined in Section 2.4.4 of the BCAM must be addressed for areas with regional or state biodiversity conservation significance:

- a) The width of a riparian buffer with regional or state biodiversity significance must not be substantially reduced
- b) The ecosystem functioning of a state or regional biodiversity link, considering migration, colonisation and interbreeding of plants and animals between two or more larger areas of habitat, must not be substantially impacted,
- c) The water quality of a major or minor river, major or minor creek, or a listed SEPP 14 wetland must not be significantly impacted

The remaining red flag variation criteria (Sections 2.4.3 and 2.4.4 – species that cannot withstand further loss) do not need to be addressed in this application as there are no red flag species that will be impacted in the BCAA.

The following sections provide the information required for the OEH to assess a red flag variation for the impacted areas of the CEEC, SSTF (**Section 5.2.1, 5.2.2**).

5.2.1 Avoiding and Minimising Impacts on Red Flags (Criteria 2.4.1 of the BCAM)

The Director General must be satisfied that the feasibility of options to avoid impacts on red flag areas has been considered in the application for biodiversity certification. An application for biodiversity certification can address this requirement by demonstrating that:

a) all reasonable measures have been taken to avoid adverse impacts on the red flag areas and to reduce impacts of development on vegetation remaining within the biodiversity certification area

b) appropriate conservation management arrangements cannot be established over the red flag area given its current ownership, status under a regional plan and zoning and the likely costs of future management.

a) All reasonable measures to avoid adverse impacts

The land within the BCAA has been identified for some time on the former Metropolitan Development Program (MDP) as a future greenfield release area. A preliminary planning proposal was endorsed by

Campbelltown City Council in July 2012 and the Department of Planning and Infrastructure made a Gateway Determination in September 2012 (CCC 2015).

CCC and the proponents have been liaising with the OEH since 2012 regarding the final planning proposal. The main issue discussed during these consultations was the need to reduce impacts to CPW and SSTF within the BCAA. The current proposal is consistent with this advice, and the application has largely excluded from the development footprint areas that contain patches of CPW and SSTF in moderate to good condition. These areas are now within the 'land subject to *conservation measures*' or in proposed Biobank sites mapped in this assessment as '*retained land – existing conservation measures*'.

b) Appropriate conservation management arrangements cannot be established over the red flag area given its current ownership, status under a regional plan and zoning, and the likely costs of future management

The majority of the site is zoned R2 Low Density Residential and RE1 Public Recreation. The land was previously zoned RU2 under the default zoning of Campbelltown LEP 2002 and is currently used primarily for agricultural production – cattle grazing. Under its current use and recent rezoned status, the land is not required to be managed for conservation.

5.2.2 Assessment criteria for red flag areas that contain CEECs (Criteria 2.4.2 of the BCAM)

Viability (Criteria 2.4.2.1 of the BCAM) The BCAM states that:

The application for biodiversity certification must demonstrate to the satisfaction of the Director General that the viability of biodiversity values in the red flag area is low or not viable.

For the purpose of the methodology, viability is defined as the ability of biodiversity values at a site to persist for many generations or long time periods. The ecological viability of a site and its biodiversity values depend on its:

- condition
- the area of the patch of native vegetation and its isolation
- current or proposed tenure and zoning under any relevant planning instrument
- current and proposed surrounding land use
- whether mechanisms and funds are available to manage low viability sites such that their viability is improved over time

In making an assessment that the viability of biodiversity values in the red flag area is low or not viable, the Director General must be satisfied that <u>one</u> of the following factors applies:

a) The current or future uses of land surrounding the red flag area where biodiversity certification is to be conferred reduce its viability or make it unviable. Relatively small areas of native vegetation surrounded or largely surrounded by intense land uses, such as urban development, can be unviable or have low viability because of disturbances from urbanisation, including edge effects; or

b) The size and connectedness of the vegetation in the red flag area where biodiversity certification is to be conferred to other native vegetation is insufficient to maintain its viability. Relatively small areas of isolated native vegetation can be unviable or have low viability; or

c) The condition of native vegetation in the red flag area where biodiversity certification is to be conferred is substantially degraded, resulting in loss of or reduced viability. Native vegetation in degraded condition can be unviable or have low viability. 'Degraded condition' means substantially outside benchmark for many of the vegetation condition variables as listed in Table 1 of the methodology (s.3.6.2), without the vegetation meeting the definition of low condition set out in section 2.3. Vegetation that is substantially outside benchmark due to a recent disturbance such as a fire, flood or prolonged drought is not considered degraded for the purposes of the methodology; or

d) The area of a vegetation type in a red flag area on land where biodiversity certification is conferred is minor relative to the area containing that vegetation type on land subject to proposed conservation measures.

In summary, 1.37 ha of red flag SSTF, which occurs in three vegetation zones will be impacted.

Note that different criteria/factors (a, b, c or d) are considered in assessing the viability of the separate CEEC red flag areas. Not all CEEC red flag areas are discussed under the different factors given viability is dependent on a number of factors, with some factors at play for some CEEC red flag areas and not others. However, each CEEC red flag area is discussed under at least one of the factors to demonstrate that viability of biodiversity values in red flag areas is low or not viable. **Table 16** summarises the criteria that are satisfied by the CEEC red flag area, with detail provided under each criteria.

CEEC red flag areas	Section 2.3.2.2. criteria satisfied
SSTF1 (corresponds to impacted vegetation in vegetation zone 7 (Patch 1)	A - current and/or future proposed land use surrounding red flag area reduces viability
SSTF2 (corresponds to	A - current and/or future proposed land use surrounding red flag area
impacted vegetation in	reduces viability
vegetation zone 5 (Patch 2)	C - red flag area is substantially degraded
SSTF3 (corresponds to	A - current and/or future proposed land use surrounding red flag area
impacted vegetation in	reduces viability
vegetation zone 6 (Patch 3)	C - red flag area is substantially degraded

Table 16: Criteria satisfied by CEEC red flag areas

a) Current or Future Land Use surrounding the red flag area

Lands surrounding the red flag areas are currently used for grazing, although unlike other areas within the BCAA, lands immediately surrounding the red flag areas have not been as extensively pasture improved.

The current land use surrounding the red flag areas SSTF1 and SSTF2, and SSTF3 reduce the viability of SSTF in these areas. The red flag areas occur as small patches and are surrounded by open, exotic grassed areas. Current land use is likely to result in on-going long-term impacts on the edges of the patches, particularly SSTF3 as it is long and narrow in shape. These impacts, termed "edge effects" describe the various consequences on vegetation and wildlife, which occur as a result of vegetation

sharing a border with a developed/cleared area. The type of edge effects likely to impact the vegetation patches at these locations include nutrient enrichment and weed invasion. Indeed, red flag areas SSTF1 and SSTF3, are already subject to weed invasion, with these areas recording 18% and 40% exotic plant cover (see 'EPC' [Exotic Plant Cover] column in tables presented in **Appendix J – Plot Data**).

b) Size and connectedness

The size and connectedness of the vegetation in the impacted red flag areas would be sufficient to maintain their viability given they are contiguous with other areas of SSTF (including red flagged vegetation as well as vegetation that is not red flagged) providing that they are actively managed. Together, red flag areas SSTF1, SSTF2 and SSTF3 and other areas of SSTF adjacent to red flag areas total 5.25 ha. They occur within 500 m of native vegetation present to the north in Noorumba Reserve, within 300 m of SSTF present to the south west in '*retained land – existing conservation measures*' that contains the two Biobank sites that will be registered prior to this application for biodiversity certification being determined, and within 550 m of SSTF present to the south east, to the east of Appin Road. However, under the current zoning and land use these areas are not actively managed for conservation and are not required to be actively managed.

As such, this factor cannot be applied in demonstrating that the viability of biodiversity values in SSTF is low or not viable.

c) Vegetation substantially outside of benchmark condition

Red flag areas SSTF 2 and SSTF3 were considered to be 'degraded', despite their being in biometric 'moderate-good' condition.

The site value scores for the vegetation zones that contained red flag areas SSTF1 and SSTF3 (vegetation zones 7 and 6, respectively) were low at 36.28 and 36.46 (i.e. very close to a site value score of 34 which is considered low condition and therefore not red flagged). Plot data for vegetation zones 6 and 7 showed that the majority of vegetation condition variables were outside benchmark. Native overstorey, mid-storey, and groundcover (other) cover values were below benchmark, while native groundcover (grass) cover values were above benchmark. Also, values for the number of hollow-bearing trees, over-storey regeneration, and length of fallen logs were below benchmark for these vegetation zones containing red flag areas SSTF 1 and SSTF3. Details of plot data are presented in **Appendix J**.

d) Relative area of red flag vegetation impacted compared to area within land subject to conservation measures

The areas and proportions of red flagged SSTF impacted and conserved in the BCAA are detailed in **Table 17**. Also included in **Table 17** are details of the relative amount of red flagged SSTF impacted compared to red flagged SSTF in 'land subject to conservation measures'.

The OEH has previously indicated that a 5-10% range of CEECs impacted compared to CEECs in land subject to conservation measures represents a 'relatively minor' impact. The amount of red flagged '*Narrow-leaved Ironbark – Broad-leaved Ironbark – Grey Gum open forest of the edges of the Cumberland Plain, Sydney Basin Bioregion*' that will be impacted (1.37 ha) compared to the amount conserved (1.14 ha) is well above this range of minor impact (83.27%), however this does not include the 0.94 ha of red flagged vegetation in the 30m red flag buffer area, categorised as retained that will effectively be managed for conservation. Given this, this factor cannot be applied in demonstrating that the viability of biodiversity values in SSTF is low or not viable.

Biometric vegetation type	CEEC name	Area of red flagged veg within BCAA (ha) A	Area of red flagge d veg impact ed (ha) B	Proportion of red flagged veg in BCAA impacted (%) B/A	Area of red flagged veg conserved (ha) C	Proportion in BCAA conserved (%) C/A	Proportion impacted relative to conserved (%) (C/A)/(B/A)
Narrow-leaved Ironbark – Broad-leaved Ironbark – Grey Gum open forest of the edges of the Cumberland Plain, Sydney Basin Bioregion	Shale Sandstone Transition Forest in the Sydney Basin Bioregion	3.26	1.37	42.02	1.14	34.99	83.27

Table 17: Red Flagged CEECs on development and conservation land and proportion of red flagged CEECs impacted relative to conserved

Contribution to Regional Biodiversity Values (Criteria 2.4.3.2 of the BCAM)

The BCAM states that:

The application for biodiversity certification must demonstrate to the satisfaction of the Director General that the red flag area on land proposed for biodiversity certification makes a low contribution to regional biodiversity values.

In making an assessment that the contribution of the red flag area to regional biodiversity values is low, the Director General must consider the following factors for each vegetation type or critically endangered or endangered ecological community regarded as a red flag area:

a) relative abundance: that the vegetation type or critically endangered or endangered ecological community comprising the red flag area is relatively abundant in the region; and

b) percent remaining is high: that the percent remaining of the vegetation type or critically endangered or endangered ecological community comprising the red flag area is relatively high in the region; and

c) percent native vegetation (by area) remaining is high: that the percent remaining of all native vegetation cover in the region is relatively high.

'Region' for the purposes of section 2.4.2.2 means the CMA subregion in which the red flag area is located and any adjoining CMA subregions.

The contribution to regional biodiversity values was assessed for the red flagged CEEC, SSTF, in the BCAA, using regional datasets where available. Under the BCAM the 'region' is defined as both the CMA subregion where the red flag area is located (in this case the Cumberland subregion of the Hawkesbury Nepean CMA) and adjoining CMA subregions: the Cumberland (Sydney Metro), Burragorang, Pittwater, Sydney Cataract (Hawkesbury/Nepean), Sydney Cataract (Sydney Metro), Wollemi, and Yengo CMA subregions as shown in **Figure 21**.

The use of regional vegetation datasets in this assessment, while the best data currently available, does have limitations. The data in some cases is several years old and therefore the extant mapping may require revision.

In addition, most regional vegetation mapping products only map patches greater than a minimum size (for example 0.5 ha) and generally only map vegetation in reasonably good condition. It is highly likely that smaller patches of the red flag vegetation type exist in the relevant regions, however have not been included in this assessment as the patches are too small to map, or the condition is disturbed and therefore has not been mapped.

Information on the contribution to regional biodiversity values, including an assessment of the relative abundance of the red flagged vegetation type, the percent remaining of the vegetation type, and percent native vegetation remaining in the region, is provided below.

a) Relative Abundance

The first measure for the contribution to regional biodiversity values criteria is a measure of relative abundance of the red flagged vegetation types in the 'region'.

Analysis was conducted into the relative abundance of the red flagged vegetation types across the entire 'region'. The associated data layers that were assessed included:

- Sub CMA Cumberland and Yengo (Hawkesbury Nepean) (Cumberland Plain western Sydney vegetation mapping; NPWS 2002);
- Sub CMA Cumberland (Sydney Metro) (Cumberland Plain western Sydney vegetation mapping; NPWS 2002);
- Sub CMA Pittwater (Cumberland Plain western Sydney vegetation mapping; NPWS 2002);
- Sub CMA Burragorang and Wollemi (Hawkesbury-Nepean) (Native Vegetation of the Warragamba Special Area; NPWS 2003a); and
- Sub CMA Sydney Cataract (Hawkesbury-Nepean and Sydney Metro) (Native Vegetation of the Woronora, O'Hares and Metropolitan Catchments; NPWS 2003b).

ELA is confident that the data used capture the majority of the BVT '*Narrow-leaved Ironbark – Broad-leaved Ironbark – Grey Gum open forest of the edges of the Cumberland Plain, Sydney Basin Bioregion*' as the extent of this BVT is restricted to the 'region' as defined by the BCAM and is largely incorporated into the mapping used. The results of the analysis can be seen in **Table 18** and the distribution of the BVT is displayed in **Figure 22**.

The results for the 'Narrow-leaved Ironbark – Broad-leaved Ironbark – Grey Gum open forest of the edges of the Cumberland Plain, Sydney Basin Bioregion' are summarised below:

- 11,555 ha (of which 5,886 ha is in condition class A, B or C) is recorded within the Cumberland (Hawkesbury Nepean) sub CMA, in which the BCAA is located. The clearing of 1.37 ha of red flagged vegetation represents 0.01% of the total extent of the BVT in the Cumberland (Hawkesbury Nepean) sub CMA and 0.023% in condition A, B or C.
- 21,769 ha (of which 9,949 ha is in condition class A, B or C) is recorded within the region in which the BCAA is located, 1.37 ha to be impacted by this proposal represents 0.006% of the extant 'Narrow-leaved Ironbark Broad-leaved Ironbark Grey Gum open forest of the edges of the

Cumberland Plain, Sydney Basin Bioregion' or 0.014% of the extent of condition class A, B or C in the region.

The above information indicates that the impact to the red flagged vegetation/CEECs from the proposal is 'relatively minor' when compared to the amount mapped in the analysed regions.

Biometric vegetation type in	A		Area in Sub CMA (ha)							Total area	
	impacted	Vegetation condition#	Cumberland (HN)	Cumberland (SM)	Burragorang	Pittwater	Sydney Cataract (HN)	Sydney Cataract (SM)	Wollemi	Yengo	in sub CMAs (ha)
Narrow-leaved Ironbark -		ABC	5,886	593	977	14	49	485	119	1,826	9,949
Broad-leaved Ironbark - Grey Gum open forest of the	1.37	Cmi & Txs	5,420	711	1,113	7	54	466	176	1,436	9,383
edges of the Cumberland Plain, Sydney Basin	Unk	Unknown	249	0	874	0	1,106	0	208	0	2,437
Total			11,555	1,304	2,964	21	1,209	951	503	3,262	21,769

Table 18: Relative abundance of red flag vegetation/CEECs in surrounding regions

Vegetation condition follows NPWS (2002) with A, B, C being patches >0.5 ha in area and canopy cover projection density (CCPD) > 10%. Cmi, Txs being patches > 0.5 ha and CCPD < 10%.



Figure 21: 'Region' derived from adjacent CMA subregions

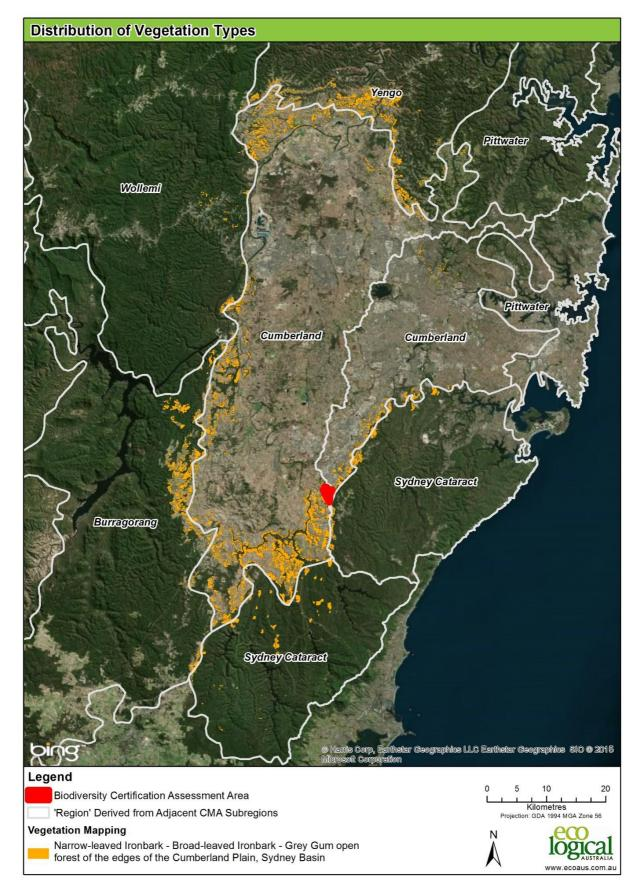


Figure 22: Regional distribution of red flag vegetation/CEECs

b) Percent Remaining is high

There are few data sources available to determine the percent remaining of the vegetation type in the 'region'. While the database for BVTs (DECC 2008a) has estimates for the percent remaining of each vegetation type, estimates are for entire CMAs, not for individual CMA subregions. Information at the subregion level is required to estimate the percent remaining of the vegetation type in the 'region' given the definition of 'region' includes the CMA subregion in which the BCAA occurs and adjoining CMA subregions.

Given the lack of data sources to determine the percent remaining of the vegetation type in the 'region', information on the percent remaining of the vegetation type in the Hawkesbury Nepean CMA and the Sydney Metro CMA from the BioMetric Vegetation Types database (DECC 2008a) is provided. It is acknowledged that the percent remaining of the vegetation type in these CMAs may not be an accurate reflection of the percent remaining in the 'region'. To supplement information, the National Parks and Wildlife Service's (NPWS) Cumberland Plain western Sydney vegetation mapping (NPWS 2002) was also used. The pre-1750 data for each vegetation type was compared to the extent remaining to determine the percent remaining for the red flagged vegetation type.

The results of the analysis are shown in **Table 19**. The BVTs database (DECC 2008a) records '*Narrow-leaved Ironbark - Broad-leaved Ironbark - Grey Gum open forest of the edges of the Cumberland Plain, Sydney Basin*' as being 80% cleared within the both the Hawkesbury Nepean and Sydney Metro CMAs, therefore leaving 20% of the vegetation type remaining. Using the vegetation types in Western Sydney mapping for the Cumberland CMA sub-region (NPWS 2002), 22.6% of the '*Narrow-leaved Ironbark - Broad-leaved Ironbark - Grey Gum open forest of the edges of the Cumberland Plain, Sydney Basin*' with canopy cover >10%, remains (i.e., condition A, B, C), though with the inclusion of all remaining vegetation (i.e. including condition Tx), 44% remains. Note that the mapping by NPWS (2002) does not included derived native grasslands in these percent remaining figures, which also meets the biometric condition 'moderate-good' definition. Thus, a proportion of the Tx category meets the biometric condition 'moderate-good' definition and thus would be red flagged.

Biometric vegetation type	Area impacted (ha)	% remaining in Hawkesbury Nepean CMA (DECC 2008a)	% remaining in the Sydney Metro CMA (DECC 2008a)	% remaining in the Cumberland Plain (ABC condition) (NPWS 2002)	in the
Narrow-leaved Ironbark - Broad- leaved Ironbark - Grey Gum open forest of the edges of the Cumberland Plain, Sydney Basin	1.37	20	20	22.6	44.0

Table 19: Per	rcent remaining	of each ve	detation ty	/pe/CEEC
10010 10.101	oone romanning		gotationty	PORCEO

c) Percent Native Vegetation (by area) is high

The area of native vegetation was calculated for the region, being the Cumberland (Hawkesbury/Nepean (HN)), Cumberland (Sydney Metro (SM)), Wollemi, Burragorang, Sydney Cataract (HN), Sydney Cataract (SM), Pittwater and Yengo CMA subregions, is shown in **Table 20** and **Figure 23**. The OEH state-wide vegetation extent layer was used for the assessment (Keith and Simpson 2006) and was intersected with the six CMA subregions to determine the proportion of each region with native vegetation cover.

Native vegetation cover	Burragorang (ha)	Cumberland (ha)	Pittwater (ha)	Sydney Cataract (ha)	Wollemi (ha)	Yengo (ha)	Total (ha)
Cleared	41,567	231,218	44,079	17,095	21,260	29,613	384,831
	(18%)	(84%)	(35%)	(12%)	(4%)	(9%)	(24%)
Vegetated	192,769	44,200	80,915	131,254	485,884	293,273	1,228,296
	(82%)	(16%)	(65%)	(88%)	(96%)	(91%)	(76%)
Total	234,335	275,418	124,994	148,349	507,144	322,886	1,613,127
	(100%)	(100%)	(100%)	(100%)	(100%)	(100%)	(100%)

 Table 20:
 Native vegetation cover of CMA subregions

In total, 76% (1,228,296 ha) of the assessment region contains native vegetation cover. The proportion of vegetation cover for five of the CMA subregions is high, with Burragorang containing 82%, Pittwater containing 65%, Sydney Cataract containing 88%, Wollemi containing 96% and Yengo containing 91% vegetation cover. As stated earlier, the vegetation types impacted are predominantly located on the Cumberland Plain, and therefore very little of the vegetation types are likely to extend into the surrounding five CMA subregions. This assessment demonstrates that the majority of the CMA subregions assessed are relatively well vegetated, however when considering the two Cumberland CMA subregions, which are between 7-17% vegetated, native vegetation cover is low.

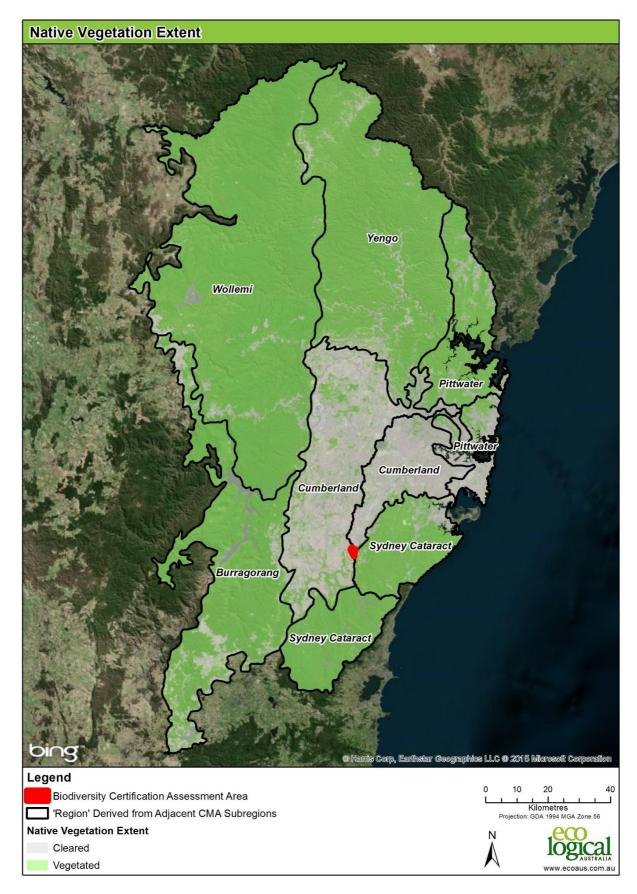


Figure 23: Native vegetation extent

5.2.3 Additional Assessment criteria for areas with regional or state biodiversity conservation significance (Criteria 2.4.4)

Width of riparian buffer with regional or state biodiversity significance (Criteria 2.4.4a)

The width of a riparian buffer with regional or state biodiversity significance (i.e. the riparian buffers on major or minor creeks and rivers) must not be substantially reduced.

The proposal will not reduce the riparian buffer on two 'minor creeks' that meet the definition of "areas of vegetation having state or regional biodiversity conservation significance'.

The riparian buffers comprise land zoned RE1 Public Recreation and will be transferred to Campbelltown City Council as 'community land' and will be subject to landscape plantings and passive community use (walking paths, cycle ways and open space) and are expected to increase the area of vegetation within these buffers.

Ecosystem functioning of a state or regional biodiversity link (Criteria 2.4.4b)

The ecosystem functioning of a state biodiversity link or a regional biodiversity link must not be substantially impacted, considering migration, colonisation and interbreeding of plants and animals between two or more larger areas of habitat.

There are no registered state or regional biodiversity links as defined by section 3.7.2 of the BCAM that will be impacted by the application for biocertification therefore the ecosystem functioning of a state biodiversity link or a regional biodiversity link will not be substantially impacted.

Water quality of major river, minor river, major creek, minor creek or a listed SEPP 14 wetland (Criteria 2.4.4c)

The water quality of a major river, minor river, major creek, minor creek, or a listed SEPP 14 wetland must not be significantly impacted.

The BCAA are does not include a SEPP 14 wetland, therefore the water quality of a listed SEPP 14 wetland will not be impacted.

The BCAA includes 'minor creeks' where remnant native vegetation (0.12 ha of canopy of scattered paddock trees) will potentially be impacted by earth works and construction of stormwater detention basins and thus have been included as 'impacted' or land to be certified.

Surface run-off will be managed through proposed stormwater infrastructure and a stormwater management strategy which will direct surface flows to specifically designed stormwater detention basins to ensure that post development peak discharges are equal to or less than pre-development discharges (Worley Parsons 2014). These detention basins will be constructed within the riparian buffers to retain water intermittingly after prolonged heavy rain. These minor creeks are currently within a rural landscape and subject to ongoing agricultural land use including cropping and cattle grazing and associated run-off. They are in poor condition, with predominantly exotic ground cover and scattered remnant paddock trees comprising degraded CPW vegetation. The riparian buffers comprise land zoned RE1 Public Recreation and will be transferred to Campbelltown City Council as 'community land' and will be subject to landscape plantings and passive community use (walking paths, cycle ways and open space) and are expected to have improved water quality post development.

6 Biocertification Strategy

Section 126K of the TSC Act states that biocertification may only be conferred on land by the Minister if the applicant has a biocertification strategy.

Section 126K (2) states that a biocertification strategy is a policy or strategy for the implementation of conservation measures to ensure that the overall effect of biodiversity certification is to improve or maintain biodiversity values. The Biocertification strategy is to be used as the basis for the assessment of the application for biodiversity certification.

A biodiversity strategy is to include the following:

- a) the land proposed for biodiversity certification
- b) the land proposed for biodiversity conservation
- c) the proposed conservation measures
- d) any person or body proposed as a party to the biodiversity certification

This section addresses these requirements.

6.1 Land proposed for biodiversity certification

The land proposed for biodiversity certification is shown in Figure 3 in Section 1 of this report.

6.2 Land proposed for biodiversity conservation

The land proposed for biodiversity conservation is shown in **Figure 3** in **Section 1** of this report.

Also shown in **Figure 3** are areas of '*retained land*', some of which i.e. '*retained land – existing conservation measures*', overlaps with the submitted Noorumba-Mt Gilead and Macarthur-Onslow Mt Gilead Biobank Sites which will be registered prior to this application for biodiversity certification being determined.

6.3 **Proposed conservation measures**

Conservation measures within the 'BCAA'

It is proposed that the 3.61 ha of land subject to conservation measures within the BCAA (2.67 ha plus 0.94 ha of retained red flag buffer area) will be secured by transferring the land to Campbelltown City Council by 2025 and will be managed in accordance with a Plan of Management adopted under the *Local Government Act* 1993 (LG Act) and registered as a Biobank site and be fully funded for active conservation management. The land will be classified as community land under the LG Act, and categorised as a 'natural area' with an adopted plan of management under Division 2 of Part 2 of Chapter 6 of that Act that. Permanently managed and funded conservation measures are a 100% Conservation Measure as outlined in section 8.1.1 of the BCAM and will generate 100% of the calculated credits as shown in **Table 21**.

The Biobank and Local Government management plans for the conservation area will include the standard mandatory suite of biobanking actions to improve biodiversity values by the implementation of the following management actions:

• The erection and maintenance of boundary fencing to prevent in appropriate access

- Council Reserve signage outlining the management objectives of the site
- The active management and reduction of weeds
- The application of fire, where appropriate;
- Replanting or supplementary planting where natural regeneration is insufficient to bring back to benchmark condition within a reasonable timeframe vegetation zone 8 (**Figure 24**);
- Addition of logs to supplement the current low level of logs in Vegetation Zone 5 and 8 (**Figure 24**).
- Control of rabbits and foxes (as required).
- The retention of regrowth/native vegetation, dead timber, and rocks.

The in perpetuity cost of these management actions has been estimated using the biobanking in perpetuity cost spreadsheet and agreement reached with Council regarding the transfer of these funds once initial management has been undertaken by the current land owners to reach maintenance management.

The current land owners, Mr and Mrs Dzwonnik and Lendlease Communities (Mount Gilead) Pty Ltd, will be responsible for the initial temporary stock fencing of the conservation area, establishment of the walking path/management trail, initial weed and feral animal control, revegetation/supplementary planting and the bringing in of fallen timber from the adjacent development area. The boundary of the offset area will also be fenced following the subdivision of the adjacent land with post and chain markers prior to land transfer.

Campbelltown Council will be responsible for the on-going maintenance of these activities in perpetuity from the date that the land is transferred to Council and the land is gazetted as a natural area – bushland and registered as a Biobank site. Council will also install the Council Reserve signs.

The land subject to this conservation measure will generate **20** ecosystem credits for HN556 '*Narrow-leaved Ironbark – Broad-leaved Ironbark – Grey Gum open forest on the edges of the Cumberland Plain*'. It will not generate any credits for HN528 '*Grey Box – Forest Red Gum grassy woodland on flats of the Cumberland Plain*'.

A Biocertification Agreement will be entered into between CCC, S&A Dzwonnik (the current land owners), Lendlease Communities (Mount Gilead) Pty Ltd and the Minister stating that the land will be transferred by S&A Dzwonnik to Lendlease Communities (Mount Gilead) Pty Ltd and then to CCC prior to 2025, classified as 'Community Land – Natural Area', registered as a Biobank site by CCC and a plan of Management will be prepared and Adopted by 2025. Lendlease Communities (Mount Gilead) Pty Ltd will provide the funding to assess and register the area as a Biobank site, prepare the plan of management and fund its implementation, in perpetuity.

The number of credits generated is less than the credits required for impacts to HN556 '*Narrow-leaved Ironbark – Broad-leaved Ironbark – Grey Gum open forest on the edges of the Cumberland Plain*' (**104** credits) and HN528 '*Grey Box – Forest Red Gum grassy woodland on flats of the Cumberland Plain*' (**28** credits). Additional credits for both vegetation types (**84** credits for HN556 and **28** credits for HN528) as well as Koala (**133** credits) will be purchased and retired from the two proposed Biobank sites within the BCAA and an additional 151 credits purchased from the adjacent Noorumba Reserve Biobank site (Biobank Agreement No. 239.

Purchase of biodiversity credits from 'existing' Conservation measures 'within' the BCAA

Three areas within '*retained land – existing conservation measures*' are the proposed Noorumba-Mt Gilead and Macarthur-Onslow Mt Gilead Biobank Sites which will be registered prior to this application for biodiversity certification being determined. These will be subject to the terms of Biobanking

Agreements under Part 7A of the TSC Act, which will include annual conservation management in perpetuity, submission of an annual report to the OEH regarding these management obligations, and audit by the OEH. A Biobanking Agreement is a 'Permanently Managed and Funded' or 100% Conservation Measure as outlined in s126L(i) of the TSC Act and section 8.1.1 of the BCAM.

Assessment of the sites found that they will generate the required **84** credit deficit for HN556 '*Narrow-leaved Ironbark – Broad-leaved Ironbark – Grey Gum open forest on the edges of the Cumberland Plain*' (the Macarthur-Onslow Mt Gilead Biobank site will generate 120 SSTF ecosystem credits as shown in **Appendix K**) and the required **28** credit deficit for HN528 '*Grey Box – Forest Red Gum grassy woodland on flats of the Cumberland Plain* (the Noorumba - Mt Gilead Biobank site will generate 74 CPW ecosystem credits as shown in **Appendix J**). The Biobank sites will also generate **133** Koala credits, resulting in a residual **151** credit deficit for this species which have been secured from the adjacent Noorumba Reserve Biobank site.

A Biocertification Agreement will be entered into between Mt Gilead Pty Ltd, S&A Dzwonnik, Lendlease Communities (Mount Gilead) Pty Ltd and the Minister stating that **40** of the **104** HN556, **28** HN528 and **133** Koala credits will be purchased and retired prior to the commencement of Stage 1 with the remaining **64** HN556 credits and **151** Koala credits retired prior to the commencement of Stage 2 as outlined in **Tables 22** and **23**.

Conservation measures 'outside' the BCAA

Other than the purchase of 151 Koala credits there are no conservation measures required outside of the BCAA

6.4 Existing management obligations

The land proposed as a Council Reserve / Biobank site is zoned RE1 Pubic Recreation under CLEP 2011. There are no covenants or conservation funding arrangements for the land proposed for conservation measures or any existing requirements to actively manage the site for biodiversity conservation. The entire conservation area is to be managed for ecosystem and species credits.

Similarly, the proposed Noorumba-Mt Gilead and Macarthur-Onslow Mt Gilead Biobank Sites which will be registered prior to this application for biodiversity certification being determined are also zoned RE1 Public Recreation, and have no covenants or existing requirements to actively manage the sites for biodiversity conservation. The Biobank sites will be managed for ecosystem and species credits.

6.5 Any person or body proposed as a 'party' to the biodiversity certification

A Biocertification Agreement will be entered into between CCC, S&A Dzwonnik (the current land owners), Lendlease Communities (Mount Gilead) Pty Ltd and the Minister stating that the land will be transferred by S&A Dzwonnik to Lendlease Communities (Mount Gilead) Pty Ltd and then to CCC, prior to 2025, classified as 'Community Land – Natural Area', registered as a Biobank site and a plan of Management will be prepared and adopted by 2025.

Campbelltown City Council will be responsible for registering the land identified as a biobank site after the land transfer, and adopting the Plan of Management in accordance with the Local Government Act. Lendlease Communities (Mount Gilead) Pty Ltd will provide the funding to assess and register the area as a Biobank site, prepare the plan of management and fund its implementation, in perpetuity.

Mt Gilead Pty Ltd has prepared and submitted the applications for registration of the two Biobank Agreements for Noorumba-Mt Gilead and Macarthur-Onslow Mt Gilead Biobank Sites. These Biobank sites will be registered prior to this application for biodiversity certification.

Mt Gilead Pty has committed to making the **120** ecosystem (104 HN556 and 28 HN528) and **133** Koala credits available to meet the credit requirements of this Biocertification application as outlined in **Table 21, 22, 23** and **24**.

The subsequent implementation, monitoring, reporting and review of the terms of the BioBanking Agreements will be the responsibility of Mt Gilead and any future owners of the Biobank sites who would assume all responsibility for the implementation of the requirements of the Biobank Agreement.

A Biocertification Agreement will be entered into between Mt Gilead Pty Ltd, Lendlease Communities (Mount Gilead) Pty Ltd and the Minister stating that **40** of the **104** HN556, **28** HN528 and **133** Koala credits will be purchased and retired prior to the commencement of Stage 1 with the remaining **64** HN556 credits retired prior to the commencement of Stage 2 as outlined in **Tables 22** and **23**.

A Biocertification Agreement will be entered into between Lendlease Communities (Mount Gilead) Pty Ltd and the Minister stating that these additional **64** HN566 credits and **151** Koala credits will be retired by the end of 2020 (or prior to the commencement of Stage 2).

6.5.1 Timing of credit retirement

It is proposed to "retire" biodiversity and species credits in accordance with the staged development of the certified land as outlined in **Table 23** and **Table 24** and shown in **Figure 25** and includes the **20** credits generated by the 100% conservation measure. The proportion and types of credits to be retired is based on the area of vegetation to be cleared (and corresponding number of credits) in each stage of development and is split proportionally between the respective landowners.

A likely time frame is provided; however, this will be subject to the demand for housing lots and may occur sooner or later than indicated. No clearing of mapped vegetation will occur in each stage until Mt Gilead and/or S. and A. Dzwonnik accordingly have provided proof of the retirement of the required quantum of credits in accordance with **Table 23** and **Table 24**. This proof will be in the form of a 'certificate' of credit retirement issued by the OEH. Development in areas with no mapped native vegetation may occur prior to the purchase and retirement of credits.

The requirements for the retirement of credits from the Macarthur-Onslow Mt Gilead and Noorumba-Mt Gilead BioBank sites are expressed in this strategy as credits calculated using the BBAM which have been treated as being equivalent to the required number of BCAM credits. As part of the sites will be secured as Biobank sites it will be the credits calculated using the Biobanking Assessment Methodology 2014 (BBAM 2014; OEH 2014a) that are actually retired. Whilst there is usually the requirement to convert BCAM credits into an equivalent amount of BBAM 2014 credits, there is no requirement for this in this instance. This is because the number of credits generated by the Biobank sites is already known. Conversions are usually required due to not knowing the amount of BBAM credits generated; calculations under BBAM generally generate less credits than calculations under BCAM.

Management of the two Biobank sites that will be registered prior to this application for biodiversity certification being determined and will occur prior to the commencement of any clearing of vegetation.



Figure 24: Management actions within land proposed for conservation measures

Table 21: Summary of ecosystem credit surplus/deficit

Biometric Vegetation Type	Credits Required	Credits generated (100% Measure)	Credit Status within BCAA	Proposed Biobank Sites	Credit Status Existing Conservation Measures
HN526 Forest Red Gum - Rough-barked Apple grassy woodland on alluvial flats of the Cumberland Plain, Sydney Basin	0	0	0	4	4
HN528 Grey Box - Forest Red Gum grassy woodland on flats of the Cumberland Plain, Sydney Basin	28	0	-28	74	46
HN556 Narrow-leaved Ironbark - Broad-leaved Ironbark - Grey Gum open forest of the edges of the Cumberland Plain, Sydney Basin	104	20	-84	120	36
	132	20	-112	198	86

Table 22: Summary of species credit surplus/deficit

Habitat	Credits	Credits generated (100% Measure)	Credit Status within BCAA	Proposed Biobank Sites	Credit Status Existing Conservation Measures
Koala (Noorumba-Mt Gilead and Onslow Macarthur Biobank sites)	284	0	-284	133	-151
Koala (Noorumba Reserve Biobank site)				151	0

Table 23: Staging of development and retirement of ecosystem credits

Property	Stage	Indicative Time Frame	Grey Box - Forest Red Gum grassy woodland on flats (ha of impact)	Credits to be retired	Narrow-leaved Ironbark - Broad- leaved Ironbark - Grey Gum (ha of impact)	Credits to be retired
Mt Gilead	1	0-2 years (2018-2020)	2.22	26	1.00	8
Dzwonniks	1	0-2 years (2018-2020)	0.21	2	1.84	32
Mt Gilead	2	3-5 years 2021-2023	0.00	0	5.52	64*
Total			2.43	28	8.36	104

*Includes the 20 SSTF credits generated by the 100% Council Reserve/Biobank site conservation measure

Table 24: Staging of development and retirement of species credits

Property	Stage	Indicative Time Frame	Koala habitat impacted	No. of Koala credits to be retired
Mt Gilead	1	0-2 years (2018-2020)	3.22	79**
Dzwonniks	1	0-2 years (2018-2020)	2.05	55**
Mt Gilead	2	3-5 years (2021-2023)	5.52	151
Total			10.79	284

** Includes the 133 Koala credits generated by the Noorumba-Mt Gilead and Macarthur-Onslow Biobank sites



Figure 25: Development stages for certified land

6.6 Is an Improve or Maintain Outcome Achieved?

Subject to the Director-Generals consideration and approval of the red flag variation request (**Section 4**), an '*improve or maintain*' outcome can be achieved by the purchase and retirement of credits from the proposed conservation lands, the existing Biobank sites within the BCAA and the retirement of the 1**51** Koala credits purchased from the Noorumba Reserve Biobank site.

6.7 Statement of commitments

The following is a summary of the commitments made throughout this biocertification assessment and application.

- A Biocertification Agreement will be entered into between CCC, S&A Dzwonnik (the current land owners), Lendlease Communities (Mount Gilead) Pty Ltd and the Minister stating that the land proposed for conservation measures within the BCAA will be transferred by S&A Dzwonnik to Lendlease Communities (Mount Gilead) Pty Ltd and then to CCC, prior to 2025, classified as 'Community Land – Natural Area', registered as a biobank site, and a plan of Management will be prepared and adopted by 2025.
 - a. S&A Dzwonnik and subsequently Lendlease Communities (Mount Gilead) Pty Ltd, will be responsible for managing the land proposed as a Council Reserve Biobank site for the first seven years, or until such time that CCC is satisfied that the ongoing management is at a maintenance level, expected to be by 2025.
 - b. The current land owners, Mr and Mrs Dzwonnik and subsequently Lendlease Communities (Mount Gilead) Pty Ltd, will be responsible for the initial temporary stock fencing of the conservation area, establishment of the walking path, initial weed and feral animal control, revegetation/supplementary planting and the bringing in of fallen timber from the adjacent development area. The boundary of the offset area will also be fenced following the subdivision of the adjacent land with post and chain markers prior to land transfer.
 - c. Lendlease Communities (Mount Gilead) Pty Ltd will provide the funding to assess and register the area as a Biobank site, prepare the plan of management and fund its implementation, in perpetuity.
 - d. Campbelltown City Council will be responsible for registering the land as a biobank site, classifying the land as Community Land Natural Area Bushland, under the Local Government Act, and adopting the Plan of Management.
 - e. Campbelltown Council will be responsible for the on-going maintenance of these activities in perpetuity from the date that the land is transferred to Council, registered as a biobank site and the land is gazetted as a natural area bushland. Council will also install the Council Reserve signs.
- 2. Mt Gilead Pty Ltd has prepared and submitted the applications for registration of the two Biobank Agreements for Noorumba-Mt Gilead and Macarthur-Onslow Mt Gilead Biobank Sites. These Biobank sites will be registered prior to this application for biodiversity certification being determined.
 - a. Active management of the proposed Noorumba-Mt Gilead and Macarthur-Onslow Mt Gilead Biobank Sites (i.e. meeting the Total Fund Deposit Amount), will commence prior to the commencement of Stage 1 construction (it is noted that conservation management of both biobank sites commenced in 2016 with the removal of grazing, fencing the boundary and initial weed control works underway).
 - b. Mt Gilead Pty has committed to making 84 ecosystem and 133 Koala credits available to meet the credit requirements of this Biocertification application as outlined in Table 21, 22, 23 and 24.

- c. CCC has committed to making **20** HN566 credits available from the Council Reserve Biobank site to meet the credit requirements of this Biocertification application as outlined in **Table 23**.
- d. The subsequent implementation, monitoring, reporting and review of the terms of the Biobanking Agreements will be the responsibility of Mt Gilead and any future owners of the Biobank sites who would assume all responsibility for the implementation of the requirements of the Biobank Agreement.
- e. A Biocertification Agreement will be entered into between Mt Gilead Pty Ltd, Lendlease Communities (Mount Gilead) Pty Ltd and the Minister stating that 40 of the 104 HN556, 28 HN528 and 133 Koala credits will be purchased and retired prior to the commencement of Stage 1 with the remaining 64 HN556 credits (20 from the Council Reserve Biobank site and 44 from the Macarthur Onslow Biobank site) and 151 Koala credits retired prior to the commencement of Stage 2 as outlined in Tables 23 and 24.
- 3. Lendlease Communities (Mount Gilead) Pty Ltd will prepare and implement a Construction Environment Management Plan for vegetation clearing within the BCAA to guide the development outlined in this biocertification assessment and ensure that all direct and indirect impacts (e.g. APZs, utilities, access, stormwater run-off etc) are contained within the development footprint and appropriate mitigation measures are put in place to minimise indirect impacts to threatened fauna including Koala. Specifically, this will address the management of the land proposed for conservation measures and its buffer such that surrounding roads will be fully curbed and guttered with no stormwater being discharged into the conservation areas.

In addition, the CEMP will include, but not be limited to:

- temporary and permanent protective fencing will be erected around all areas identified for conservation prior to clearing activities to minimise any inadvertent damage
- a fauna pre-clearance protocol
- retention of HBTs where possible and practical
- where trees are removed in the development area, these will be salvaged for fauna habitat values in the proposed Council Reserve Biobank site and Noorumba-Mt Gilead and Macarthur Onslow Biobank sites (i.e. meeting the additional management requirement if importing logs into the conservation area)
- a de-watering plan for any farm dams that are removed

References

Biolink 2016. Comprehensive Koala Plan on Management. Prepared by Biolink for Campbelltown City Council, 2016.

Biolink 2018. South Campbelltown Koala Habitat Connectivity Study. Final report to Campbelltown City Council, updated April 2018.

Department of Environment and Conservation (DEC) 2004 *Threatened species survey and assessment;* guidelines for developments and activities (working draft) New South Wales Department of Environment and Conservation, Hurstville, NSW.

Department of Environment and Climate Change (DECC) 2008a. *Vegetation Types Database*. Department of Environment and Climate Change, Sydney.

Department of Environment and Climate Change (DECC) 2008b. *Recovery Plan for Koala* DECC Goulburn St. Sydney.

Department of Environment and Climate Change (DECC) 2009. *Biobanking Assessment Methodology and Credit Calculator Operation Manual*. Department of Environment and Climate Change, Sydney.

Department of Environment, Climate Change and Water (DECCW) 2011a. *Biodiversity Certification Assessment Methodology*. NSW Department of Environment Climate Change and Water, Sydney.

Department of Environment, Climate Change and Water (DECCW) 2011b. *Cumberland Plain Recovery Plan.* NSW Department of Environment Climate Change and Water, Sydney.

Eco Logical Australia (ELA) 2006. *Mt Gilead Flora and Fauna Assessment: Stage 2.* Report prepared for Australand.

Eco Logical Australia (ELA) 2014. *Mt Gilead Rezoning: Ecological Assessment*. Report prepared for Mt Gilead Pty Ltd and S & A Dzwonnik.

Eco Logical Australia (ELA) 2016. Supplementary Myotis macropus and Green and Golden Bell Frog targeted survey – *October 2016*. Report prepared for Mt Gilead Pty Ltd and S&A Dzwonnik, December 2016.

Eco Logical Australia (ELA) 2017. *Biobank Agreement Credit Assessment Report - Noorumba Reserve Biobank site*. Report prepared for Campbelltown City Council, March 2017.

Eco Logical Australia (ELA) 2018a. *Biobank Agreement Credit Assessment Report – Macarthur-Onslow Mt Gilead Biobank Site*. Report prepared for Mt Gilead Pty Ltd, April 2018.

Eco Logical Australia (ELA) 2018b. *Biobank Agreement Credit Assessment Report – Noorumba-Mt Gilead- Biobank Site*. Report prepared for Mt Gilead Pty Ltd, April 2018.

JBA Urban Planning Consultants (JBA) 2014. *Final Planning Proposal, Mt Gilead*. Report prepared on behalf of Mt Gilead Pty Ltd and S. and A. Dzwonnik and submitted to Campbelltown City Council.

Keith, D. A. and Simpson, C. 2006. *Spatial data layers for extant native vegetation in NSW*. Department of Environment and Climate Change.

National Parks and Wildlife Service (NPWS) 2002. *Native vegetation of the Cumberland Plain, Western Sydney Vegetation Community, Condition and Conservation Significance Mapping*. NSW National Parks and Wildlife Service, Sydney.

National Parks and Wildlife Service (NPWS) 2003a. The *Native vegetation of the Warragamba Special Area*. NSW National Parks and Wildlife Service, Sydney, August 2003.

National Parks and Wildlife Service (NPWS) 2003b. *The Native vegetation of the Woronora, O'Hares and Metropolitan Catchments*. NSW National Parks and Wildlife Service, Sydney, August 2003.

Office of Environment and Heritage (OEH) 2014b. *BioBanking Assessment Methodology 2014a*. Office of Environment and Heritage for the NSW Government, September 2014, Sydney. Available online: <u>http://www.environment.nsw.gov.au/resources/biobanking/140661BBAM.pdf</u>

Office of Environment and Heritage (OEH) 2014b. Sydney Growth Centres Strategic Assessment Commitment 7: Cumberland Plain Woodland HMV and PCLs review Outcomes Report. Office of Environment and Heritage.

Office of Environment and Heritage (OEH) 2015a. *Atlas of NSW Wildlife database*. Office of Environment and Heritage.

Office of Environment and Heritage (OEH) 2015b. Biodiversity Certification Guide to Applicants. Office of Environment and Heritage, May 2015

Office of Environment and Heritage (OEH) 2015c. Biodiversity Certification Operational Manual. Office of Environment and Heritage, May 2015

Office of Environment and Heritage (OEH) 2015d. *Threatened Species Profiles*. Office of Environment and Heritage. Available online: <u>http://www.environment.nsw.gov.au/threatenedspecies/</u>

Rural Fire Service 2006. Planning for Bushfire protection: a guide for Councils, Planners, Fire Authorities and developers.

Worley parsons 2014 Mount Gilead Rezoning Stormwater Management and Flooding Assessment. Prepared for Mount Gilead Pty Ltd and S&A Dzwonnik, 4th November 2014

Appendix A: Project Staff CVs

The following are brief curriculum vitae's for the key project staff. Please note that since this project commenced in 2013, there have been a number of staff movements, and some of the staff who undertook the field work and credit calculations are no longer with Eco Logical Australia, they have however been consulted in making revisions to this report.

Robert Humphries – Project Manager



CURRICULUM VITAE

Robert Humphries

MANAGER, BIOBANKING AND BIOCERTIFICATION OFFSETS PROGRAMS

QUALIFICATIONS

- Bachelor of Applied Science, Ballarat C.A.E 1983-85.
- Master of Applied Science (Research) University of Ballarat 1986-89.

Robert is an ecologist, environmental planner and project manager with over 25 years experience. Since graduating with Bachelors and Masters Degrees in wildlife management in 1985, Robert has worked mainly in the public sector with the Department of Environment and Conservation (Victoria) 1988-1996 and NSW National Parks and Wildlife Service, now NSW Office of the Environment & Heritage 1996-2006. Robert joined Eco Logical Australia in March 2008.

Robert was the Manager of the Threatened Species Section of the NSW Department of Conservation and Environment for over 10 years and has extensive experience of the NSW Threatened Species and Environmental Planning legislation, Government policy, the biodiversity of the Greater Sydney and Hunter Regions and the new biodiversity certification and biobanking provisions.

Robert was a member of the Biobanking Ministerial Reference Group from 2007-2012 and is the lead trainer in the BioBanking and Biodiversity Certification Accredited Assessor Training program.

RELEVANT PROJECT EXPERIENCE

BioCertification Assessments

Have completed or are currently undertaking formal Biodiversity Certification Assessments for:-

- Port Macquarie Airport Master Plan (Port Macquarie- Hastings Council)
- Tuncurry State Significant Site (Urban Growth NSW)
- Emerald Hills Urban Release Area (Camden City Council). Assessment completed and reviewed by OEH
- Warnervale Town Centre (Wyong Council)(Approved March 2014)
- Broulee and South Moruya Urban Release Areas (Eurobodalla Shire Council)(Approved September 2014)
- Mount Gilead Urban Release Area (Campbelltown City Council)

Have completed informal Biodiversity Certification Assessments for

- Ralston Avenue, Belrose for Metropolitan Local Aboriginal Land Council (August 2013)
- Greater Sancrox Area for Port Macquarie Hastings Council (August 2013)
- Glenning Valley Urban Release Area (Travers Ecology and Glenning Valley Partnership 2011);
- Kings Hill Urban Release Area, Port Stephens LGA (Mondell Property Group and Hunter Land 2011);
- Ingleside Release Area, Pittwater/Warringah LGAs (Urban Growth NSW 2011)
- Darkinjung Local Aboriginal Land Council (North Wyong Structure Area)
- Yallah-Marshall Mount Urban Release Area (Wollongong City Council)
- Whitebridge Investigation Area (Urban Growth NSW 2011)
- Balmoral Urban Release Area, north west Sydney (Urban Growth NSW 2013)

Biodiversity Offset Strategies

- North West & South West Growth Centres Biodiversity Offset Strategy for Sydney Water Infrastructure developments (May 2013)
- Biodiversity Offset Strategy for the proposed extension of the Pine Dale Mine (Enhance Place Pty Ltd, July 2013)
- Biodiversity Offset Strategy for proposed Stage 1 Modification, Moolarben Coal Mine (Yancoal, May 2013)
- Biodiversity Offset Strategy for Crudine Wind Farm (Wind Prospect CWP Pty Ltd 2012)
- Biodiversity Offset Strategy for Sapphire Wind Farm (Wind Prospect CWP Pty Ltd 2011)
- Biodiversity Offset Strategy for Boco Rock Wind Farm (Wind Prospect CWP Pty Ltd 2011)
- Improve or Maintain Biodiversity Offset Strategy for Kings Hill Urban Release Area, Port Stephens LGA (Mondell Property Group, 2011)
- Biodiversity offset strategy for proposed Narrabri Coal mine (Narrabri Coal Operations Pty Ltd, 2011)
- Biodiversity offset strategy for proposed modification to Rocglen Coal Mine (Whitehaven Coal Pty Ltd, 2010)
- Biodiversity offset strategy for proposed Werris Creek LOM Coal Mine (Werris Creek Coal Pty Ltd, 2010)
- Biodiversity offset strategy for the South West Rail Link (Transport Construction Authority, 2010)
- Biodiversity offset strategy for the Richmond Rail Line duplication (Transport Construction Authority, 2011)
- Biodiversity offset strategy for the Camden Valley Way Upgrade (NSW RTA, 2011)
- Biodiversity Offset Strategy for the Oxley Highway Upgrade, Port Macquarie (NSW RTA, 2010)
- Preparation of Offset Strategy and package for the Kingsgrove to Revesby Quadruplication Project (2008/09 K2RQ/TIDC Alliance)

Biobank Site Assessments and Registrations

- 80 ha site at Salamander for Port Stephens Shire Council (Assessment currently being assessed by OEH)
- Two Biobank sites (100 ha) in Western Sydney Parklands as an amendment to the existing Cecil Hills Biobank Site (Agreement No. 120 registered August 2014)
- 54 ha proposed Biobank at the Oaks on the Cumberland Plain (Private landholder) (Agreement No. 100, registered in September 2013)
- 69 ha proposed Biobank for Shoalhaven City Council at (Agreement No. 101, registered in June 2013)
- 45 ha proposed Biobank for Lake Macquarie City Council at Belmont (Agreement No. 103, registered in June 2013)
- 51 ha site west of Camden on the Cumberland Plain (Private landholder) (Agreement No. 88, registered in January 2013)
- 25 ha site west of Camden on the Cumberland Plain (Private landholder) (Agreement No. 3, registered in January 2011).
- 24 ha site in western Sydney (Western Sydney Parklands Trust). (Agreement No. 70, registered in February 2012).
- 10 ha site at Belrose (WSN Environmental Solutions) (Agreement No. 55, registered in March 2012)
- 1,500 ha site near Gunnedah to offset an approved Coal mine (Whitehaven Coal) (Agreement No. 43, registered in August 2012).

Bruce Mullions – Senior Field Ecologist – Vegetation Mapping and threatened flora (moved to Eco Planning Pty Ltd, December 2016)



CURRICULUM VITAE

Bruce Mullins

ASSOCIATE - MANAGER, ECOLOGY AND ASSESSMENT - PRINCIPAL ECOLOGIST

QUALIFICATIONS

- Master of Science, University of Technology, Sydney. Factors affecting the vegetation of mined and unmined areas in a montane forest.
- Bachelor of Science, University of Technology, Sydney
- Accredited Biobanking Assessor

Bruce is an ecologist with over twenty years post-graduate experience and is Eco Logical Australia's Senior Ecologist and Manager of the Ecology and Assessment team. Following the completion of a Master of Science thesis examining patch dynamics and plant ecophysiology at an abandoned mine site in the central tablelands of NSW, Bruce has been working as a researcher and environmental consultant. For seven years he managed the environmental consulting activities of Charles Sturt University, principally through the Johnstone Centre, after which time he joined Eco Logical Australia.

Bruce has highly developed skills in research and consulting. He is experienced in the design and execution of ecological surveys, environmental impact assessment, the development of management plans, literature reviews and all aspects of project management.

RELEVANT PROJECT EXPERIENCE

- · Parramatta Escarpment shared path and boardwalk, Options study, Parramatta City Council
- Jerrabombera wetlands, vegetation mapping project.
- Plains-wanderer, survey and habitat assessment 2015, OEH
- Floristic Value Score advice, Riverina grasslands, OEH
- Mt Gilead Biocertification Assessment
- Bingara Gorge, Ecological surveys
- Western Sydney Dieback project, bird surveys and advice, Goodman.
- Metropolitan Colliery Vegetation Monitoring Program 2008 present
- Ecological Assessment, Proposed Hume Highway Duplication, RTA
- Flora and Fauna Impact Assessment, Roadside Vegetation Maintenance, Old Princes Highway, Bulli Tops to Waterfall, Wollongong City Council
- Goodnight Island Ecological Assessment, Studio Internationale
- Research and Monitoring Program, DEFCOMMSTA Morundah, Dept of Defence
- Ecological Expert, Land and Environment Court, Booralie Rd, Warringah, Northern Beaches Council.
- Superb Parrot Surveys, selected sites in ACT 2014 and 2015
- Eastern Highlands Vegetation Surveys, (Kosciusko NP and ACT), DECCW and ACT government.
- West Dapto and Adjacent Growth Areas, Part 3A Assessment, Sydney Water Corporation
- Tharbogang Landfill Biodiversity Offset Strategy, Griffith City Council
- Ecological Equivalence Assessment, Carmichael Mine, central QLD.
- Rapid vegetation assessment, mid to lower Murrumbidgee (Griffith to below Balranald), OEH
- PAS expert advice (Plains-wanderer, Brachyscome muelleroides and Leptorhynchos orientalis), OEH

- Council Appointed Expert, terrestrial ecology, Proposed Subdivision Hampton Cres Blacktown
- Council Appointed Expert, terrestrial and aquatic ecology, Rooty Hill
- Box-Gum Woodland Mapping and Monitoring Plan for Kapooka Military Area, Dept of Defence
- Monitoring the Impacts of Kangaroo Grazing in the Kapooka Military Area, Dept of Defence
- Monitoring the Impacts of Kangaroo Grazing in Latchford Barracks, Dept of Defence
- North Bandiana Landscape Management Plan, Dept of Defence
- South Bandiana Landscape Management Plan, Dept of Defence
- Vegetation Condition Assessment, South West Slopes, DEWHA
- Flora and Fauna Assessment, Proposed Bayswater 2 Powerstation, Part 3A, AECOM
- Rapid weed assessments, Wilderness areas (Kosciusko, Deua, Monga, Mummel Gulf National Parks), OEH
- Hargraves to Windeyer Powerline Ecological Assessment, Barnson Pty Ltd
- Moolarben Coal Mine Preclearing Survey, Moolarben Coal Operations
- Vegetation Mapping, Mulwala Explosives Facility, Mulwala, Dept of Defence
- Native Grassland Condition Assessment, Tubbo Station, Tubbo Farming.
- Wagga Wagga Linepack Extension, Environmental Licencing Professionals
- Ecological Assessment, Cooktown, QLD, Airservices Australia
- Assessment of Irongrass Natural Temperate Grassland, Tailem Bend, SA, Airservices Australia
- Moorlaben Coal, Flora and Fauna Monitoring 2010-2011, Moolarben Coal Operations
- Tralee Station proposed rezoning, environmental assessment and constraints analysis, Queanbeyan, Urbis.
- Ecological Surveys, Nymagee, Triako mines with Charles Sturt University.
- Ecological Surveys, Cobar, Endeavour mine with Charles Sturt University.
- Ecological assessment, piping Llanillo Bore Drain, Lightning Ridge
- Ecological Assessment, proposed upgrade to Lake Brewster, near Hillston, State Water
- Ecological Assessment, Muggabah and Merrimajeel Creeks, Booligal, Dept Commerce
- Flora survey, Coleambally Irrigation Area, Australian Museum.
- Towra Point Artificial Bird Roosts REF, DECCW
- Southern Highlands Transfer, Identification of Flora and Fauna Constraints, Dept Commerce
- Shoalhaven Water Transfers, Terrestrial Ecology and Wetlands, Dept Commerce
- · Wetland Vegetation Surveys for LiDAR comprising the Gwydir Wetlands, DECCW
- Wetland Characterisation and Management, Port Stephens Council
- EPBC Box Gum woodland survey and mapping, Molonglo region, ACT
- Tallawarra Local Environment Study, TRUenergy
- Shellharbour Hardrock Extraction Flora and Fauna Assessment, NSW Dept of Planning
- Campbelltown Biodiversity Study, Campbelltown City Council
- Native Vegetation Guide for the Riverina, Greening Australia
- Buckingbong State Forest Environmental Assessment, Dept of Defence
- Wagga Wagga Planning Studies, Willana Associates

 Historical distribution of Native Grasses through Parkes, Forbes and Lachlan Shires, Western Research Institute

- A review of the ecological health of the Murrumbidgee River, Living Murray
- Systematic Vegetation Surveys, Upper Hunter Valley
- Environmental investigations and vegetation mapping, DEFCOMMSTA properties, Dept of Defence
- Vegetation Condition Assessment, Woodlands Historic Park, Melbourne, Parks Victoria
- Flora survey, Riverine Plain (62 sites), DLWC
- Flora survey, Jingellic, Bogandyera and Clarkes Hill Nature Reserves, NPWS
- Flora survey, Wagga Wagga LGA, DEC
- Googong Environmental Investigations for Local Environment Study, Willana Associates
- Gum Swamp Management Plan and Operation and Maintenance Manual, Gum Swamp, DLWC
- Evaluation of 1750 mapping of vegetation by the Riverina Vegetation Committee, NPWS
- Edwin Land Parkway, Queanbeyan, GHD
- Vegetation validation Narrandera, Ardlethan, Barmedman and Coolamon 1:100,000 Map Sheets, DECCW

Scoping Report for the Development of a Biodiversity Strategy and Plan for the Rice Industry, Rice Growers
Association

Dr Enhua Lee – Senior Field Ecologist – Biometric Plots and threatened flora (now with the Office of Environment and Heritage)



CURRICULUM VITAE

Dr Enhua Lee

SENIOR ECOLOGIST

QUALIFICATIONS

- PhD in Ecology and Wildlife Management. The Ecological Effects of Sealed Roads in Australia's Arid Zone. 2006
- Bachelor of Advanced Science (First Class Honours). Mitochondrial Adjustments in the Muscles of the Fattailed Dunnart, *Sminthopsis crassicaudata*, During Cold Acclimation – 2000
- Accredited BioBanking Assessor (number 176)

Enhua is a Senior Ecologist in the Sutherland office of ELA with a Doctor of Philosophy in wildlife management and over 12 years of experience in environmental research and consulting.

Enhua has extensive practical experience in biodiversity survey and monitoring. As a senior ecologist, Enhua has been involved in planning, establishing and undertaking vegetation and fauna monitoring programs, and baseline flora and fauna surveys. Enhua also has well developed research and analytical skills, and time management and project management skills. She is an effective communicator, as demonstrated through her work in developing biodiversity education programs and her invitations to present her research findings at specialist conferences and to lay audiences. She has trained people in conducting flora and fauna surveys in Australia's rangelands and has published peer-reviewed book chapters and papers in international and national scientific journals.

Since joining Eco Logical Australia in 2007, Enhua has completed work for state and federal government agencies, local councils, as well as private businesses and property owners. She has a sound knowledge of environmental and planning legislation (NSW, VIC and WA State legislation and Commonwealth legislation) and has applied her knowledge to a range of projects. Her work has ranged from completing NSW biocertification, biobanking and ecological impact assessments (NSW and WA) to conducting complex statistical analyses to inform management plans. She has also been involved in numerous monitoring projects, strategic assessments, and has provided high level conservation advice to government agencies.

RELEVANT PROJECT EXPERIENCE

Biobanking/Biocertification Assessments

- Mt Gilead Biocertification Assessment (Mt Gilead and S. and A. Dzwonnik) (in progress)
- Macarthur-Onslow Mt Gilead Biobank Assessment (in progress)
- Noorumba-Mt Gilead Biobank Assessment (in progress)
- Hardwicke Stage 1 Biobank Assessment (submitted)
- Hardwicke Stage 2 Biobank Assessment (in progress)
- Port Macquarie Airport Biocertification Assessment (Port Macquarie Hastings Council) (in progress)
- Biobank Feasibility Assessments (Noorumba, Simmo's Beach, and Smiths Creek Reserve) (Campbelltown City Council)

Ecological Constraints / Impact Assessment / Flora and Fauna Survey

- Rossmore Ecological Constraints Assessment (Stephen Bowers Architects)
- Wilton Flora and Fauna Assessment (Sydney Water)
- Wilton Ecological Constraints Assessment for three sites in Wilton (Sydney Water)
- Gregory Hills Flora and Fauna Assessment of non-certified land (Dart West Developments)
- Denham Court Road Flora and Fauna Assessment (Rawson Communities)
- EPBC Act Strategic Assessment of Procedures and Guidelines (RMS)
- Narrabri Ecological Assessment (Santos)
- Lancelin Defence Training Area Flora and Fauna Survey (Defence) (WA)
- Marandoo East Drilling Flora and Fauna Survey for Native Vegetation Clearing Permit (RTIO) (WA)
- Homestead to Silvergrass Rare Flora Survey (RTIO) (WA)
- Brockman 2 Expansion Flora and Fauna Survey for Native Vegetation Clearing Permit (RTIO) (WA)
- McPhee Creek Environmental Approvals (Atlas Iron) (WA)
- Pilbara Expansion Cumulative Impact Assessment (BHPBIO) (WA)
- Kemerton Industrial Park Gap Analysis and Ecological Surveys (LandCorp) (WA)
- WestBank Ecological Survey and Assessment (LandCorp) (WA)
- Ninga Vertebrate Fauna Survey and Habitat Mapping (BHPBIO) (WA)
- Koodaideri Iron Ore and Infrastructure Project (Public Environmental Review) (Rio Tinto Iron Ore) (WA)
- Carnaby's Cockatoo habitat surveys throughout the south-west of WA (DSEWPaC) (WA)
- Warwick Open Space Flora, Fauna and Fungi Survey (City of Joondalup) (WA)
- Edgewater Quarry Flora and Fauna Survey (City of Joondalup) (WA)
- Callawa Vertebrate Fauna Survey (WA Level 2 Fauna Survey) (BHPBIO) (WA)
- Menai Species Impact Statement (Landcom)
- Annangrove Light Industrial Area Flora and Fauna Constraints Assessment (Hills Shire Council)
- Crudine Ridge Wind Farm Ecological Assessment (Part 3A project) (Wind Prospect)
- Narrabri Gas Field Ecological Assessment (Part 3A project) (Eastern Star Gas)
- Beacon Hill Species Impact Statement (The Trustees of the Sisters of the Good Samaritan)
- Pittwater Road Upgrade Flora and Fauna Assessment (City of Ryde)
- Preliminary ecological assessment of Allenby Park (Stage 1) (AMPCI)
- Ecological Assessment of Allenby Park (Stage 2) (AMPCI)
- Ecological Assessment, Proposed Drainage Augmentation, Warringah Mall (AMPCI)
- Glenmore Park Flora and Fauna Assessment (AMPCI)
- Commonwealth BER Flora and Fauna Assessments (Hansen Yunckin)
- Wedderburn Hazard Reduction Flora and Fauna Assessment (Campbelltown Council)
- Stanwell Tops Conference Centre Ecological Assessment (Borst and Conacher Architects)
- Tubbo Farming Grassland Assessment (Tubbo Farming)
- Ecological Impact Assessments various (Integral Energy)
- Sensitivity Mapping for NW and SW Growth Centre (Sydney Water)
- Western Parklands Ecological Constraints Assessment (DoP)
- Biobanking Pilot Assessments (DECC)
- El Caballo Blanco and Gledswood Rezoning Ecological and Bushfire Assessment (Landcom)
- South Randwick Feasibility Review: Environmental Issues and Constraints (Landcom)
- Whitebridge Constraints Assessment (Landcom)
- Ballanagamang Biobanking Assessment (Ecotrades)
- Fauna Report for the Gap Park Masterplan (Thompson Berril Landscape Design)
- Flora and Fauna Assessment: Compound Sites for Hume Highway Duplication (Leighton Contractors)

Management Plans

- Cloudbreak Life of Mine Revegetation Plan and Procedures (Fortescue Metals Group) (WA)
- Sunningdale Vegetation and Fauna Management Plan (Pacific Dunes)
- South Bandiana Landscape Management Plan (Defence)
- North Bandiana Landscape Management Plan (Defence)
- Kapooka Box-Gum Mapping and Monitoring Plan (Defence)
- Cooper Park Management Plan (Woollahra Council)

- SWC Carrier Flora and Fauna Assessment and Management Plan (Water Infrastructure Group)
- Sydney South West Property Environmental and Vegetation Management Plans (Sydney Water)
- Hawkesbury Roadside Vegetation Management Plan (Hawkesbury Council)
- Flying Fox Plan of Management Parramatta Park (Parramatta Park Trust)
- Acacia terminalis Plan of Management North Head Sewerage Treatment Plant (Sydney Water)
- North Head Sewage Treatment Plant Fire Management Plan (Sydney Water)

Vegetation Community Mapping

- Kapooka Box-Gum Mapping and Monitoring Plan (Defence)
- Wetland Vegetation Surveys for LiDAR, Lowbidgee and Gwydir wetlands (DECC)
- Molonglo River Vegetation and Habitat Survey and Mapping (ACT Planning)

Ecological Monitoring

- Drayton Coal Mine Monitoring (Anglo Coal (Drayton Management))
- Bindoon Defence Training Area Annual Monitoring (Defence) (WA)
- Mulgara Trapping, Translocation and Monitoring (Samsung/Roy Hill) (WA)
- Garden Island Weed Monitoring Survey and Assessment (Defence) (WA)
- Lancelin Defence Training Area Rapid Vegetation Monitoring (Defence) (WA)
- Tropicana Gold Mine Vegetation Monitoring (AngloGold Ashanti Australia) (WA)
- Bungaribee Themeda australis Relocation Monitoring (Landcom)
- Werris Creek Biodiversity Offset Area Annual Monitoring (Werris Creek Coal)
- Liddell Colliery Flora and Fauna Monitoring (Liddell Coal Operations)
- Kapooka Kangaroo Impact Monitoring (Defence)
- Latchford Barracks Kangaroo Impact Monitoring (Defence)
- Microbat Monitoring, Warringah Mall (AMPCI)
- Metropolitan Colliery Vegetation Monitoring (Metropolitan Colliery)

Ecological Reviews

- Review of Dunheved Rail Corridor Ecological Assessment and Advice (Lend Lease)
- EPBC Conservation Advice (DEWHA)
- Review of Threatened Species Recovery Plans (DECC)
- Review of DA documents (Ku-ring-gai Council)

Statistical Analyses

- Vegetation Community Assessment (PATN analysis), Neerabup Industrial Area (Landcorp) (WA)
- Historical Impacts of Linear Infrastructure on Sheetflow-dependent Vegetation Associations (API) (WA)
- Habitat Modelling for Flora and Fauna species in the Gold Coast region (Gold Coast Council)
- Rufous Scrub-bird Monitoring Assessment (DECC)
- Habitat Modelling Pilot for Flora and Fauna Species: Swan Coastal Plain and Jarrah Forest IBRAs (WA DEC)
- Far South Coast Fire Assessment: Effects of Fire on Vegetation Composition (DECC)

Training/Education

- Biodiversity Awareness Training Course (DECC)
- Part 5 Training Course (Rockdale Council)

Other

- Ecological Character Description for the Paroo River Wetlands Ramsar Site (DEWHA)
- Information sheet for the Menindee Lakes System (Australian Floodplain Association)
- Flora assessment at Pinaroo Lake in north-western New South Wales (DEHWA)

Biodiversity Survey Experience

Enhua has conducted surveys in a range of ecosystems, including semi-arid woodlands, shrublands and grasslands, temperate woodlands, forests, rainforests, and grasslands, and alpine woodlands across NSW, and

in parts of Victoria (North east region) and WA (Pilbara, Kimberley, and Goldfields-Esperance regions). This experience has exposed her to a diversity of fauna distributed across these ecosystems.

She is familiar with both active and passive survey techniques, including:

- Terrestrial and arboreal Elliott trapping
- Pitfall trapping
- Cage trapping
- Harp trapping
- Funnel trapping
- Active searches (herpetofauna)
- Bird point and transect census
- 'Distance' transect surveys (for population density estimation)
- Call playback
- Remote camera survey
- Anabat detection
- Call detection

Scientific Publications

Lee, E., Croft, D. B., and Achiron-Frumkin, T. (2015). 'Roads in the Arid Lands: Issues, Challenges and Potential Solutions'. In: Handbook of Road Ecology. van der Ree, R., Smith, D.J. and Grilo, C (eds.). John Wiley & Sons, Oxford. 552 pp. ISBN: 978-1-118-56818-7.

Dawson, T. J., Webster, K. N., Lee, E. and Buttemer, W. A. (2013). 'High muscle mitochondrial volume and aerobic capacity in a small marsupial (Sminthopsis crassicaudata) reveals flexible links between energy-use levels in mammals.' Journal of Experimental Biology, 216: 1330-1337.

Lee, E., Ramp, D. and Croft, D. B. (2010). 'Flight response as a causative factor in kangaroo-vehicle collisions'. In: Macropods (Eds. G. Coulson and M. Eldridge). Surrey Beattie and Sons, Chipping Norton.

Lee, E. and Croft, D. B. (2009). 'The effects of an arid-zone road on vertebrates: Priorities for management?' In: Too Close for Comfort: Contentious issues in human-wildlife encounters (Eds. D. Lunney, A. Munn and W. Meikle). The Royal Zoological Society of New South Wales, Mosman.

Lee, E., Klöcker, U., Croft, D. B. and Ramp, D. (2004). 'Kangaroo-vehicle collisions in Australia's sheep rangelands, during and following drought periods'. Australian Mammalogy, 26: 215-226

Dawson, T. J., Webster, K. N., Mifsud, B., Raad, E., Lee, E. and Needham, A. D. (2003). 'Functional capacities of marsupial hearts: Size and mitochondrial parameters indicate higher aerobic capacities than generally seen in placental mammals'. Journal of Comparative Physiology – B, 173(7): 583-590

Dr Rodney Armistead – Senior Field Ecologist – threatened fauna



CURRICULUM VITAE

Dr Rodney Armistead

ECOLOGIST

QUALIFICATIONS

- PhD in Conservation Biology from Murdoch University, Perth Western Australia. The impact of Phytophthora Dieback on the Mardo or Yellow Footed Antechinus (*Antechinus flavipes leucogaster*).
- Bachelor of Advanced Science (Honours), Deakin University, Geelong. A phylo-genetic assessment of Swamp Antechinus (*Antechinus minimus*).

Rodney is an ecologist with a Doctor of Philosophy in Conservation Biology with 14 years' experience in environmental research and consulting. Rodney has considerable experience conducting flora, Phytophthora Dieback, terrestrial and aquatic fauna assessments across a variety of desert, alpine, coastal, woodland, tall forests, aquatic and urban habitats in Western Australia, Victoria, Tasmania and New South Wales. He has particular experience in establishing and conducting large broad scale mammals, reptile, frog as well as bird population, biodiversity and presence-absence surveys. He has had the pleasure of surveying such threatened and iconic native fauna species as the Green and Golden Bell Frog, Growling Grass Frog, Spotted Tree Frog, Striped Legless Lizard, Grassland Earless Dragon, Guthega Skink, Grey-headed Flying-foxes, Western and Northern Quoll, Pilliga Mouse, Southern Brown Bandicoots, Brush-tailed Phascogale, Brush-tailed Bettong, Platypus and the Mountain Pygmy Possum.

RELEVANT PROJECT EXPERIENCE

Impact assessments and large scale flora and fauna surveys

New South Wales

- Moxham Quarry, Flora and Fauna Assessment at Moxham Quarry, Northmeade, NSW.
- Bong Bong Road, Flora and Fauna Assessment, West Dapto, NSW
- The Crescent, Flora and Fauna Assessment Helensburgh,
- Bringelly Rd, Flora and Fauna Assessment, Bringelly
- Bingara Gorge, Flora and Fauna Assessment
- Shellharbour wetlands, Flora and Fauna Assessment
- Yennora, Ecological Constraints Assessment
- Calvary, Ecological Constraints Assessment, Victoria Road, Ryde

Western Australia and Christmas Island

- Busselton Flora and Fauna Assessment, Western Australia.
- Pinjarra urban growth Flora and Fauna Assessment, Western Australia.
- Flora and Fauna Assessment at Mount Gibson, Western Australia.
- Pilbara Fauna Assessment, Western Australia. (Fortescue Metals)
- Murchison Flora and Fauna Assessment, Western Australia.
- Great Victoria Desert Flora and Fauna Assessment, Western Australia.
- Spring vegetation surveys in rehabilitated bauxite mine pits.
- Seasonal hydrological changes in areas where bauxite mining and habitat rehabilitation has occurred. (Alcoa World Alumina)

• Stream monitoring in areas where bauxite mining and habitat rehabilitation has occurred. (Alcoa World Alumina)

· Habitat use by small mammals, reptiles and frogs in rehabilitated bauxite mine pits. (Alcoa World Alumina)

Impact of fibrinol baiting for yellow-crazy ants on Christmas Island's native invertebrates and waterways.

(Christmas Island National Parks).

Victoria

- Manor Lakes Flora and Fauna Assessment, Victoria. (Urban Growth Authority)
- Stella Property Flora and Fauna Assessment, Victoria. (Urban Growth Authority)
- Rye Flora and Fauna Assessment, Victoria. (Urban Growth Authority)

• Flinders St, Rye Flora and Fauna Assessment, Victoria. (Department of Education) Preliminary Flora, Fauna and geomorphic Assessment at Grantville, Victoria. (Melbourne Water)

Rockbank Golden Grass Frog and Golden Sun Moth Surveys, Victoria. (Victorian Urban Growth Authority)

Port Campbell gas pipeline alignment Flora and Fauna Assessment, Victoria.

• Melbourne/Geelong water pipeline Fauna Assessments, Victoria (Abigroup, Melbourne Water and Barwon Water).

Targeted Species Surveys and Ecological Monitoring

New South Wales

- Migratory shorebirds and Waders at Cronulla and Kurnell.
- Green and Golden Bell Frog Surveys at Cronulla, Kurnell, Enfield, Port Kembla and Sydney Olympic Park.
- Long-nosed Bandicoot, Inner Western Sydney threatened Population
- Guthega Skink Surveys. Perisher
- Pilliga Mouse surveys in the Pilliga State Forest
- Spot-tail Tiger Quoll surveys in Pilliga State Forest
- · New Holland Mouse Surveys in the Pilliga State Forest

• Spot-tail Quoll, Eastern Pygmy Possum, Southern Brown Bandicoot, Giant Burrowing Frog and Broad Headed Snake surveys at Coalcliff

• Grey-headed Flying-fox camp static and fly-out population assessments at Kareela, Cannes, Parramatta River, Burnt Bridge Creek (Manly) and Wolli Creek Camps

• Grey-headed Flying-fox - preparation of management plans for Kareela, Cannes, Parramatta River, Burnt Bridge Creek (Manly) and Wolli Creek Camps

• Grey-headed Flying-fox – assistance and guidance with the preparation of the dispersal plan for the Kareela GHFF camp

- Grey-headed Flying-fox Vegetation Management Plan for the Centennial Park Flying-fox Camp
- Microchiropteran bat harp-net live capture at Lake Keepit and a Kellyville culvert
- Microchiropteran bat anabat recording and data interpretation at Sydney, Wollongong, Lake Keepit, Mudgee and Newcastle

Western Australia

• Dibbler surveys on Boulanger and Whitlock Islands (University of Western Australia)

• Woylies or Brush-tail Bettong surveys in the southern Jarrah Forest and Dryandra Woodlands (Murdoch University)

Southern Brown Bandicoot and Brush-tail Phascogale surveys in urban Busselton

• Northern Quoll, Pebble-Mound Mouse and Mulgara surveys in the central and southern parts of the Pilbara (Fortescue Metals and BHP)

• Mulgara, Sandhill Dunnart, Long-tailed Dunnart and Marsupial Mole surveys in the Great Victoria Desert (ecologia, Western Australia Museum and Department of Environment and Sustainability (DSE))

Victoria

- The distribution of Swamp Antechinus in the eastern Otway Ranges. (Deakin University)
- The distribution of Swamp Antechinus on Greater Glennie Island, Bass Strait (Deakin University)
- The distribution of New Holland Mouse at Anglesea and Wilson's Promontory

• The distribution and status of Mountain Pygmy-possums on Mount Buller, Mount Hotham and Bogong High Plains. (Parks Victoria).

- Spotted Tree Frog surveys in north-eastern Victoria (Parks Victoria).
- Platypus surveys in Melbourne's urban Melbourne's urban waterways (Melbourne Water)

• Modified gill net platypus surveys in the Wimmera region. (Project Platypus and Wimmera Catchment Management Authority)

• Platypus surveys in the Mackenzie River, Grampians National Park. (Wimmera Catchment Management Authority)

- Growling Grass Frog surveys in the urban growth areas of Werribee, Cranbourne and outer Melbourne.
- Plains Wanderer surveys in the urban growth areas of Werribee.
- Golden Sun Moth surveys in the urban growth areas of Werribee, Cranbourne and outer Melbourne.
- Micro-bat anabat recording surveys in the urban growth areas of Werribee, Cranbourne and outer Melbourne

- Striped Legless Lizard surveys in the urban growth areas of Melbourne.
- · Grassland Earless Dragon surveys in the urban growth areas of Werribee
- Dwarf Galaxias surveys in urban waterways of the Mornington Peninsula, Melbourne.
- Dwarf Galaxias relocation surveys in urban waterways of the Mornington Peninsula, Melbourne.
- Broad Toothed Rat surveys in areas impacted by the Black Saturday Fires

• The distribution of Shearwater and Little Penguin nests and reproductive success on Phillip Island (Phillip Island National Park)

Publications

Western Australia

• Dunstan, W. A., Rudman, T. Shearer, B. L., Moore, N. A., Paap, T., Calver, M. C., Armistead, R. Dobrowolski, M. P., Morrison, B., Howard, K., O'Gara, E., Crane, C., Dell, B., O'Brien, P., McComb, J. A., and Hardy, G. E. St J. (2008) Research into natural and induced resistance in Australian native vegetation of Phytophthora cinnamomi and innovative methods to contain and/or eradicate within localised incursions in areas of high biodiversity in Australia. Eradication of *Phytophthora cinnamomi* from spot infections in native plant communities in Western Australia and Tasmania. Prepared by the Centre for Phytophthora Science and Management for the Australia Government Department of the Environement, Water, Heritage and the Arts.

Victoria

• Cahill, D. M., Wilson, B. A., and Armistead, R. J. (2001). Dieback assessment at Fairhaven Ridge, Ganghook – Lorne State Park, Victoria. A report to Parks Victoria.

• Cahill, D. M, Wilson, B. A., and Armistead, R. J. (2001). Assessment of *Phytophthora cinnamomi* (cinnamon fungus) at Coalmine Road, Anglesea Alcoa lease, Victoria. As report for Alcoa World Alumina, Anglesea.

• Cahill, D. M., Wilson, B. A., and Armistead, R. J. (2001). Assessment of Phytophthora dieback, *Phytophthora cinnamomi* in the Otway National Park, Victoria. A report for Parks Victoria for the Great Ocean Walk.

• The distribution of platypus in waterways in greater Melbourne: spring 2008 and autumn 2009 survey results. A report prepared by Dr. R. Armistead and Dr. A Weeks for Melbourne Water (2009).

• The distribution of platypus in waterways in greater Melbourne: spring 2009 and autumn 2010 survey results. A report prepared by Dr. R. Armistead and Dr. A Weeks for Melbourne Water (2009).

• The distribution of platypus in waterways in the McKenzie River, Grampians National Park 2008 and 2009 survey results. A report prepared by Dr. R. Armistead and Dr. A Weeks for Wimmera Catchment Management Authority (2009).

• The Mount Hotham Mountain Pygmy Possum Recovery Plan (Biosis Research, Mount Buller and Mount Stirling Alpine Resort Management Board and Parks Victoria)

New South Wales

• Eco Logical Australia (2012). Cannes Reserve, Avalon – Grey-headed Flying-fox camp Management and Species Impact Statement. A report to Pittwater Council

• Eco Logical Australia (2013). Kareela Grey-headed Flying-fox camp management plan. A report to Sutherland Shire City Council

• Eco Logical Australia (2013). Parramatta River Grey-headed Flying-fox camp management plan. A report to NPC Consultants

• Eco Logical Australia (2015). Wolli Creek - Grey-headed Flying-fox camp management plan. A report to Rockdale City Council

• Eco Logical Australia (2015). Burnt Bridge Creek - Grey-headed Flying-fox camp management plan. A report to Manly City Council

Memberships

- Australasian Bat Society.
- Foundation for Australia's Most Endangered Species Ltd

Belinda Failes – Field Ecologist – Vegetation mapping and biometric plots



CURRICULUM VITAE

Belinda Failes

ECOLOGIST

QUALIFICATIONS

- Master of Wildlife Management (Macquarie University)
- Bachelor of Environmental Science, (University of Newcastle)
- Senior First Aid Certificate
- OHS Construction Induction Certificate White Card
- Rail Industry Safety Induction (RISI) Card
- Working at heights
- Tree Rescue training
- Basic Tree Climbing training

Belinda has been working as an ecologist with Eco Logical Australia since 2011, and has been involved in the monitoring of, and preparation of reports for, threatened flora and endangered ecological communities, as well as the preparation of Vegetation Management Plans (VMP), Part 3A and Section 5A Assessments under the EP&A Act, Local Environment Studies, and Species Impact Statements (SIS).

Belinda has built on the skills she learned while studying a Master of Wildlife Management at Macquarie University through on-going professional development, and is skilled in both flora and fauna identification.

RELEVANT PROJECT EXPERIENCE

- **Biobanking and BioCertification**
- Mount Gilead rezoning Biocertification
- Teralba Quarry Biobanking
- Ingleside rezoning Biocertification

Flora and Fauna Impact Assessments

- Bunya, Doonside, flora and fauna field work
- National Broadband Network ISEPP and DA approvals
- ITS for Sydney Water REF
- Water Infrastructure Group REF
- Jet Strike Fighters EIS ecological impacts literature review
- Bunya, Doonside Themeda relocation monitoring project (field work)
- South West Growth Centres translocation of Cumberland Plain Land Snail
- North West Rail Link ecological assessment (field work)
- Moxham Quarry, Northmead, impact assessment
- Schofield Road, Alex Avenue Precinct impact assessment
- North Narrabeen Dunes, NSW impact assessment
- Curl Curl Off-leash Dog Park Proposal impact assessment
- Kilcare Rd, Blacktown impact assessment
- Harbord Diggers ecological constraints and impact assessment
- Metropolitan Colliery Vegetation Monitoring (field work)
- Hamlyn Terrace ecological constraints and impact assessment

- Greta Freight Train Upgrade, Greta pre-clearance surveys
- Withers Rd, Kellyville, impact assessment
- Schofields Defence Housing Association
- Wolgan Valley Road Cranbrook School
- St Leonards Plaza
- Jemena gas pipeline
- Woolahra Biodiversity Management Plan field work

Vegetation Management Plans

- Bunya, Doonside Landscaping DA
- Richmond Road Upgrade, Marsden Park, RMS
- The Hills Shire Council Weed Management Plan
- Hills M2 Corridor Weed Management Plan
- Edmondson Park Development
- Schofields Defence Housing Association
- Glenfield Stage 3
- Campbelltown Comprehensive Koala Plan of Management field work

Monitoring Field Work

- Moolarben Mine Monitoring flora and fauna monitoring
- Wivenhoe Bird Monitoring

Relocation

- Bunya Cumberland Plain Land Snail
- · South West Growth Centres translocation of Cumberland Plain Land Snail

Pre-clearance Surveys

- Hamlyn Terrace
- Greta Freight Train Upgrade, Greta
- Tomago industrial development
- M5 surreys

Constraints Assessment

- Menangle Park Wastewater
- Harbord Diggers
- Wolgan Valley Road Cranbrook School

Joanne Daly - Mapping and area calculations (on secondment to Illawarra Local Land Services



CURRICULUM VITAE

Joanne Daly

GIS OFFICER AND ENVIRONMENTAL SCIENTIST

QUALIFICATIONS

- Bachelor of Environmental Science (Honours)
- Attended the BioBanking Assessor Accreditation training Course, TAFE NSW and DECCW

Joanne joined the Eco Logical Australia team full-time in September 2008 after completing a Bachelor of Environmental Science (Honours) at the University of Wollongong. Jo has worked on mapping wetlands in the Namoi catchment, refining the Mitchell Landscapes data layer and other projects that have required GIS for analysis and mapping.

Jo has a multidisciplinary background with focuses in GIS and geomorphology. She has a range of GIS skills including: map production; vectorisation; and digitizing. She is also able to utilize GIS to determine the inputs for the BioBanking Credit Calculator for a BioBanking Assessment.

RELEVANT PROJECT EXPERIENCE

GIS Editing and Analysis:

- Natural Asset Management for Urban Waterways Baulkham Hills Shire Council
- Namoi CMA Wetland mapping Namoi Catchment Management Authority
- Liverpool Plains Biodiversity Strategy
- Mainland Islands Conservation Status Prioritisation
- Hunter Councils API Vectorisation
- Regionally Significant Riparian Corridors Assessment
- Species Habitat Modelling for Gold Coast City Council
- Strathfield Local Environmental Plan and Zoning Update
- Sydney Metro CMA Land Use Mapping
- Whitehaven Regional Biodiversity Offset

BioBanking Assessments and Biodiversity Offset Calculations:

- Strategic Biodiversity Offsets Overview for Cockatoo Coal Ltd
- Brownlow Hill Biobank Site
- Darkinjung Land Council Biobank Agreement Assessment
- Liddell Colliery Expansion

Plans of Management and Masterplans:

- Queanbeyan River Corridor Plan of Management
- Wongawallan Management Plan
- Bonogin Conservation Reserves Management Plan
- Bidjigal Reserve Plan of Management
- Middle Creek Management Plan
- Dunbar Park Plan of Management

Dr Deanne Hickey - Mapping and area calculations



CURRICULUM VITAE

Deanne Hickey

GIS ANALYST

QUALIFICATIONS

- Bachelor Science (Marine Science Honours 1) University of Sydney
- Master of Science (Research) Inundation modelling of coastal wetland communities to identify coastal wetland communities vulnerable to predicted sea level rise
- PhD Candidate (current) Benefits of a Bayesian approach to land use modelling

Deanne is a GIS Analyst with experience in landscape mapping, spatial modelling, multi-criteria analysis, high quality map production, spatial data collection and quantitative analysis. Deanne is experienced using big data for spatial analysis and is competent across various platforms.

Deanne is based in the Sutherland Office and works on a variety of projects from Biobanking, restoration ecology, bushfire, planning and ecology disciplines. Previously she has worked in an academic environment, most recently at the University of Sydney on a Rural Industry Research and Development Corporation (RIRDC) funded project. This research project investigated spatial trends emerging from the aggregation and subdivision of rural land holdings across Australia.

RELEVANT PROJECT EXPERIENCE

Aboriginal and Cultural Heritage

Boundary Road Aboriginal Archaeological Due Diligence Assessment Camden Lakeside and Gledswood Aboriginal Archaeological Assessment Raby Road Leppington Heritage Impact Statement

Arborist Assessment

West Connex Arborist Assessment Heathcote Station Arborist Assessment Penrith Station Arborist Assessment

Biobanking and Biocertification Assessment

Sapphire Windfarm Biodiversity Offset Strategy Windermere Biobank Assessment Rockview South Biobank Assessment White Rock Wind Farm Offset Package and Biobank Assessment Mt Gilead Stage 1 Biocertification Assessment Governors Hill Biocertification Assessment

Bushfire

FNAP Bushfire Attack Level (BAL) Identification (Newcastle to Nowra) Jordon Springs Stage 1 BAL certificates Box Hill Stage 1, 2 & 3 BAL mapping and BAL certificates Willowdale Bushfire Emergency and Evacuation Plan ANSTO Preliminary Design Advice – Bushfire Constraints Oran Park Bushfire Prone Land Mapping Update Catherine Park Bushfire Prone Land Mapping Update Woorong Park Bushfire Protection Assessment

Ecological Assessment

Boundary Road Review of Environmental Factors Blacktown Workers Club Flora and Fauna Assessment West Belconnen Project – Heath Goanna Habitat Assessment Parramatta North Urban Transformation – Ecological Assessment Scarborough Ponds Review of Environmental Factors West Dapto Flora and Fauna Assessment

Planning and Assessment

Sutherland to Cronulla Active Transport Link Sydney Drinking Water Catchment Audit Eurobodalla Flying-fox Management Plan Wolli Creek GHFF Management Plan

Restoration Ecology

Riley's Creek Riparian Corridor Vegetation Management Plan Environmental Management, Avon Road, Pymble Alex Ave, Schofields Vegetation Management Plan M2 Vegetation Management Plan Update El Caballo Golf Course Vegetation Management Plan Implementation Little Bay Wetland Regeneration and Weed Control

Appendix B: Planning proposal application

Provided as a separate document

Appendix C: Response to submissions report

Provided as a separate document

Appendix D: Threatened species likelihood tables and assessment of candidate species

The table below lists the threatened species known or considered likely to occur within the BCAA based on previous surveys, Atlas, EPBC Act Protected Matters Search, Biodiversity certification credit calculator tool and/or expert opinion. Those species categorised as 'species credit' species (all threatened flora species and approximately half of all threatened fauna species) that were filtered into the BCAA by the biocertification credit calculator version 1.9 and validated as species credit species against the threatened species profile ecological data from the BioNet Atlas of NSW Wildlife (Step 1 of section 4.3 of the BCAM) are indicated. At this stage of the candidate species assessment, additional species are added to the list if they have been recently listed in the TSC Act, there are records on the Atlas or have been recorded in past ecological surveys/reports (Step 2 of section 4.3 of the BCAM). A Wildlife Atlas search was undertaken by ELA on 23rd April 2015 to identify any additional species to be added to the table.

The 'Likelihood' and 'Justification' columns justifies the culled list of candidate species for further assessment and the 'Additional survey required' indicates whether additional survey is required to complete a formal Biocertification assessment (Step 3 of section 4.3 of the BCAM).

Five categories for likelihood of occurrence of species are used in this report and are defined below. Assessment of likelihood was based on species' locality records, presence or absence of suitable habitat features within the BCAA, results of previous studies, on site field surveys and professional judgement.

- known/yes the species is known to occur within suitable habitat within the BCAA.
- likely a medium to high probability that a species occupies or uses habitat within the BCAA.
- potential suitable habitat for a species occurs within the BCAA, but there is insufficient information to categorise the species as likely to occur, or unlikely to occur.
- unlikely a very low to low probability that a species occupies or uses habitat within the BCAA.
- no habitat within the BCAA and in the immediate vicinity is unsuitable for the species, or, in the case of plants, the species was not located during searches of the BCAA.

TSC/EPBC Act Status

- CE = Critically Endangered species, population or ecological community.
- E = Endangered species, population (E2) or ecological community (E3).
- V = Vulnerable species, population or ecological community.

Threatened flora

Scientific name	Common name	TSC Act	EPBC Act	Data source	Habitat association	Recorded on site	Likelihood	Justification	Additional survey required
Acacia bynoeana	Bynoe's Wattle	E	V	BCAM, Atlas, PMST	Acacia bynoeana is found in central eastern NSW, from the Hunter District (Morisset) south to the Southern Highlands and west to the Blue Mountains, and has recently been found in the Colymea and Parma Creek areas west of Nowra. It is found in heath and dry sclerophyll forest, typically on a sand or sandy clay substrate, often with ironstone gravels (OEH 2015d).	No	No	No suitable habitat present.	No. Already surveyed for by ELA (2014 2015a and b). Also not recorded during additional survey in 2015 and 2016 undertaken for this biocertification assessment (Figure 8).
Acacia pubescens	Downy Wattle	V	V	BCAM	Acacia pubescens occurs on the NSW Central Coast in Western Sydney, mainly in the Bankstown-Fairfield- Rookwood area and the Pitt Town area, with outliers occurring at Barden Ridge, Oakdale and Mountain Lagoon. It is associated with Cumberland Plains Woodlands, Shale / Gravel Forest and Shale / Sandstone Transition Forest growing on clay soils, often with ironstone gravel (OEH 2015d).	No	No	Marginal habitat present.	No. Already surveyed for by ELA (2014 2015a and b). Also not recorded during additional survey in 2015 and 2016 undertaken for this biocertification assessment (Figure 8).
Allocasuarina glareicola		-	E	PMST	Allocasuarina glareicola is primarily restricted to the Richmond district on the north-west Cumberland Plain, with an outlier population found at Voyager Point. It grows in Castlereagh woodland on lateritic soil (OEH 2015d).	No	No	No habitat present and outside known range.	No
Asterolasia elegans		E	E	PMST	Asterolasia elegans is restricted to a few localities on the NSW Central Coast north of Sydney, in the Baulkham Hills, Hawkesbury and Hornsby LGAs. It is found in sheltered forests on mid- to lower slopes and valleys, in or adjacent to gullies (OEH 2015d).	No	No	No habitat present and outside known range.	No
Caladenia tessellata	Thick Lip Spider Orchid	E	V	PMST	<i>Caladenia tessellata</i> occurs in grassy sclerophyll woodland, often growing in well-structured clay loams or sandy soils south from Swansea, usually in sheltered moist places and in areas of increased sunlight. It flowers from September to November (OEH 2015d).	No	No	Outside known range	No
Cryptostylis hunteriana	Leafless Tongue Orchid	V	V	PMST	<i>Cryptostylis hunteriana</i> is known from a range of vegetation communities including swamp-heath and woodland. The larger populations typically occur in woodland dominated by Scribbly Gum (<i>Eucalyptus</i> <i>sclerophylla</i>), Silvertop Ash (<i>E. sieberi</i>), Red Bloodwood (<i>Corymbia gummifera</i>) and Black Sheoak (<i>Allocasuarina</i> <i>littoralis</i>); where it appears to prefer open areas in the understorey of this community and is often found in association with the Large Tongue Orchid (<i>C. subulata</i>) and the Tartan Tongue Orchid (<i>C. erecta</i>). Coastal Plains Scribbly Gum Woodland and Coastal Plains Smoothed-barked Apple Woodland is potential habitat on the Central Coast. Flowers between November and		No	No suitable habitat present.	No

Scientific name	Common name	TSC Act	EPBC Act	Data source	Habitat association	Recorded on site	Likelihood	Justification	Additional survey required
					February, although may not flower regularly (OEH 2015d).				
Cynanchum elegans	White- flowered Wax Plant	E	E	BCAM, PMST	<i>Cynanchum elegans</i> is a climber or twiner with a variable form, and flowers between August and May, peaking in November. It occurs in dry rainforest gullies, scrub and scree slopes, and prefers the ecotone between dry subtropical rainforest and sclerophyll woodland/forest. The species has also been found in littoral rainforest; <i>Leptospermum laevigatum – Banksia integrifolia</i> subsp. <i>integrifolia</i> coastal scrub; <i>Eucalyptus tereticornis</i> open forest/ woodland; <i>Corymbia maculata</i> open forest/woodland; and <i>Melaleuca armillaris</i> scrub to open scrub (OEH 2015d).	No	No	No suitable habitat present.	No. Already surveyed for by ELA (2014 2015a and b). Also not recorded during additional survey in 2015 and 2016 undertaken for this biocertification assessment (Figure 8).
Dillwynia tenuifolia		V		BCAM	The core distribution is the Cumberland Plain from Windsor and Penrith east to Dean Park near Colebee. Other populations in western Sydney are recorded from Voyager Point and Kemps Creek in the Liverpool LGA, Luddenham in the Penrith LGA and South Maroota in the Baulkham Hills Shire.In western Sydney, may be locally abundant particularly within scrubby/dry heath areas within Castlereagh Ironbark Forest and Shale Gravel Transition Forest on tertiary alluvium or laterised clays (OEH 2015d).	No	No	Marginal habitat present.	No. Already surveyed for by ELA (2014 2015a and b). Also not recorded during additional survey in 2015 and 2016 undertaken for this biocertification assessment (Figure 8).
Epacris purpurascens var. purpurascens		V		BCAM	Found in a range of habitat types, most of which have a strong shale soil influence (OEH 2015d).	No	No	Marginal habitat present.	No. Already surveyed for by ELA (2014 2015a and b). Also not recorded during additional survey in 2015 and 2016 undertaken for this biocertification assessment (Figure 8).
Eucalyptus benthamii	Camden White Gum	V	V	BCAM	<i>Eucalyptus benthamii</i> occurs in wet open forest on well drained sandy alluvial soils along stream channels, small terraces and alluvial flats on valley floors (OEH 2015d).	No	No	No suitable habitat present.	No. Already surveyed for by ELA (2014 2015a and b). Also not recorded during additional survey in 2015 and 2016 undertaken for this biocertification assessment (Figure 8).
Genoplesium baueri	Bauer's Midge Orchid	V	-	PMST	Known from coastal areas from northern Sydney south to the Nowra district. Previous records from the Hunter Valley and Nelson Bay are now thought to be erroneous. Grows in shrubby woodland in open forest on shallow sandy soils (OEH 2015d).	No	No	No suitable habitat present.	No
Grevillea juniperina subsp. juniperina	Juniper-leaf Grevillea	V		BCAM	Endemic to Western Sydney. Grows on reddish clay to sandy soils derived from Wianamatta Shale and Tertiary alluvium (often with shale influence), typically containing lateritic gravels. Recorded from Cumberland Plain		No	Marginal habitat present.	No. Already surveyed for by ELA (2014 2015a and b). Also not recorded during additional survey in 2015 and 2016

Scientific name	Common name	TSC Act	EPBC Act	Data source	Habitat association	Recorded on site	Likelihood	Justification	Additional survey required
					Woodland, Castlereagh Ironbark Woodland, Castlereagh Scribbly Gum Woodland and Shale/Gravel Transition Forest (OEH 2015d).				undertaken for this biocertification assessment (Figure 8).
Grevillea parviflora subsp. parviflora	Small-flower Grevillea	V	V	BCAM, Atlas, PMST	<i>Grevillea parviflora</i> subsp. <i>parviflora</i> is sporadically distributed throughout the Sydney Basin mainly around Picton, Appin and Bargo. Separate populations are also known further north from Putty to Wyong and Lake Macquarie and Cessnock and Kurri Kurri. It grows in sandy or light clay soils over thin shales, often with lateritic ironstone gravels. It often occurs in open, slightly disturbed sites such as tracks (OEH 2015d).	No	No	Marginal habitat present.	No. Already surveyed for by ELA (2014 2015a and b). Also not recorded during additional survey in 2015 and 2016 undertaken for this biocertification assessment (Figure 8).
Grevillea parviflora subsp. supplicans		E		BCAM	Has a very restricted known distribution (approximately 8 by 10 km) and is confined to the north-west of Sydney near Arcadia and the Maroota–Marramarra Creek area, in Hornsby and Baulkham Hills LGAs. Occurs in heathy woodland associations on skeletal sandy soils over massive sandstones (OEH 2015d).	No	No	Outside range and no suitable habitat present.	No. Already surveyed for by ELA (2014 2015a and b). Also not recorded during additional survey in 2015 and 2016 undertaken for this biocertification assessment (Figure 8).
Gyrostemon thesioides		E		BCAM	Within NSW, has only ever been recorded at three sites, to the west of Sydney, near the Colo, Georges and Nepean Rivers. Grows on hillsides and riverbanks and may be restricted to fine sandy soils (OEH 2015d).	No	No	Outside range and no suitable habitat present.	No. Already surveyed for by ELA (2014 2015a and b). Also not recorded during additional survey in 2015 and 2016 undertaken for this biocertification assessment (Figure 8).
Haloragis exalata subsp. exalata	Wingless Raspwort	V	V	PMST	Square Raspwort occurs in 4 widely scattered localities in eastern NSW. It is disjunctly distributed in the Central Coast, South Coast and North Western Slopes botanical subdivisions of NSW. It appears to require protected and shaded damp situations in riparian habitats (OEH 2015d).	No	No	No suitable habitat present.	No
Hibbertia sp. Bankstown		CE	CE	BCAM	This species is endemic to New South Wales and is currently known to occur in only one population at Bankstown Airport in Sydney's southern suburbs, in the Bankstown LGA (OEH 2015d).	No	No	Outside of range.	No
Hibbertia superans		E		BCAM	Occurs from Baulkham Hills to South Maroota in the northern outskirts of Sydney, where there are currently 16 known sites. The species occurs on sandstone ridgetops often near the shale/sandstone boundary (OEH 2015d).	No	No	Outside of range and marginal habitat present.	No. Already surveyed for by ELA (2014 2015a and b). Also not recorded during additional survey in 2015 and 2016 undertaken for this biocertification assessment (Figure 8).
Hypsela sessiliflora		E	Ex	BCAM	Currently known from only two adjacent sites on a single private property at Erskine Park in the Penrith LGA. Known to grow in damp places, on the Cumberland Plain, including freshwater wetland, grassland/alluvial	No	No	Outside of range.	No

Scientific name	Common name	TSC Act	EPBC Act	Data source	Habitat association	Recorded on site	Likelihood	Justification	Additional survey required
					woodland and an alluvial woodland/shale plains woodland ecotone (OEH 2015d).				
Leucopogon exolasius	Woronora Beard-heath	V	V	Atlas, PMST	<i>Leucopogon exolasius</i> is found along the upper Georges River area and in Heathcote National Park. It is associated with Sydney Sandstone Gully Forest on rocky hillsides and creek banks (OEH 2015d).	No	No	No suitable habitat present.	No
Leucopogon fletcheri subsp. fletcheri		E		BCAM	Restricted to north-western Sydney between St Albans in the north and Annangrove in the south, within the local government areas of Hawkesbury, Baulkham Hills and Blue Mountains. Occurs in dry eucalypt woodland or in shrubland on clayey lateritic soils, generally on flat to gently sloping terrain along ridges and spurs (OEH 2015d).	No	No	Outside range and marginal habitat present.	No. Already surveyed for by ELA (2014 2015a and b). Also not recorded during additional survey in 2015 and 2016 undertaken for this biocertification assessment (Figure 8).
Melaleuca deanei	Deane's Paperbark	V	V	BCAM, Atlas, PMST	Found in heath on sandstone, and also associated with woodland on broad ridge tops and slopes on sandy loam and lateritic soils (OEH 2015d).	No	No	No suitable habitat present.	No. Already surveyed for by ELA (2014 2015a and b). Also not recorded during additional survey in 2015 and 2016 undertaken for this biocertification assessment (Figure 8).
Pelargonium sp. striatellum	Omeo's Stork's Bill	E	E	PMST	The species is known to occur in habitat usually located just above the high water level of irregularly inundated or ephemeral lakes. During dry periods, the species is known to colonise exposed lake beds. It is not known if the species' rhizomes and/or soil seedbank persist through prolonged inundation or drought (OEH 2015d).	No	No	No suitable habitat present.	No
Persicaria elatior	Knotweed	V	V	BCAM	This species normally grows in damp places, especially beside streams and lakes. Occasionally in swamp forest or associated with disturbance (OEH 2015d).	No	No	Marginal habitat present.	No. Already surveyed for by ELA (2014 2015a and b). Also not recorded during additional survey in 2015 and 2016 undertaken for this biocertification assessment (Figure 8).
Persoonia bargoensis	Bargo Geebung	E	V	BCAM, PMST	Associated with woodland to dry sclerophyll forest, on sandstone and clayey laterite on heavier, well-drained, loamy, gravelly soils of the Hawkesbury Sandstone and Wianamatta Shale in the catchments of the Cataract, Cordeaux and Bargo Rivers (OEH 2015d).	No	Unlikely	Marginal habitat present.	No. Already surveyed for by ELA (2014 2015a and b). Also not recorded during additional survey in 2015 and 2016 undertaken for this biocertification assessment (Figure 8).
Persoonia hirsuta	Hairy Geebung	E	E	BCAM, Atlas, PMST	<i>Persoonia hirsuta</i> occurs from Singleton in the north, south to Bargo and the Blue Mountains to the west. It grows in dry sclerophyll eucalypt woodland and forest on sandstone (OEH 2015d).	No	No	No suitable habitat present.	No. Already surveyed for by ELA (2014 2015a and b). Also not recorded during additional survey in 2015 and 2016 undertaken for this biocertification assessment (Figure 8).

Scientific name	Common name	TSC Act	EPBC Act	Data source	Habitat association	Recorded on site	Likelihood	Justification	Additional survey required
Persoonia nutans	Nodding Geebung	E	E	BCAM	Associated with dry woodland, Castlereagh Scribbly Gum Woodland, Agnes Banks Woodland and sandy soils associated with tertiary alluvium, occasionally poorly drained. Endemic to the Western Sydney (OEH 2015d).	No	No	No suitable habitat present.	No. Already surveyed for by ELA (2014 2015a and b). Also not recorded during additional survey in 2015 and 2016 undertaken for this biocertification assessment (Figure 8).
Pimelea curviflora var. curviflora		V	V	BCAM, PMST	<i>Pimelea curviflora</i> var. <i>curviflora</i> is confined to the coastal area of Sydney between northern Sydney in the south and Maroota in the north-west. It grows on shaley/lateritic soils over sandstone and shale/sandstone transition soils on ridgetops and upper slopes amongst woodlands (OEH 2015d).	No	Unlikely	Marginal habitat present.	No. Already surveyed for by ELA (2014 2015a and b). Also not recorded during additional survey in 2015 and 2016 undertaken for this biocertification assessment (Figure 8).
Pimelea spicata	Spiked Rice- flower	E	E	BCAM, PMST	In western Sydney, <i>Pimelea spicata</i> occurs on an undulating topography of well structured clay soils, derived from Wianamatta shale. It is associated with Cumberland Plains Woodland (CPW), in open woodland and grassland often in moist depressions or near creek lines. Has been located in disturbed areas that would have previously supported CPW (OEH 2015d).	No	Unlikely	Marginal habitat present.	No. Already surveyed for by ELA (2014 2015a and b). Also not recorded during additional survey in 2015 and 2016 undertaken for this biocertification assessment (Figure 8).
Pomaderris brunnea	Rufous Pomaderris	V	V	Atlas, PMST	Pomaderris brunnea occurs in a limited area around the Colo, Nepean and Hawkesbury Rivers, including the Bargo area and near Camden. It also occurs near Walcha on the New England tablelands and in far eastern Gippsland in Victoria It grows in moist woodland or forest on clay or alluvial soils of floodplains and creek lines (OEH 2015d).	No, although found to the west in Stage 2 Mt Gilead along creek	No	Marginal habitat present.	No. Already surveyed for by ELA (2014 2015a and b). Also not recorded during additional survey in 2015 and 2016 undertaken for this biocertification assessment (Figure 8).
Pterostylis saxicola	Sydney Plains Greenhood	E	E	BCAM, PMST	Most commonly found growing in small pockets of shallow soil in depressions on sandstone rock shelves above cliff lines. The vegetation communities above the shelves where <i>Pterostylis saxicola</i> occurs are sclerophyll forest or woodland on shale/sandstone transition soils or shale soils. Restricted to western Sydney between Freemans Reach in the north and Picton in the south. There are very few known populations and they are all very small and isolated (OEH 2015d).	No	No	No suitable habitat present.	No. Already surveyed for by ELA (2014 2015a and b). Also not recorded during additional survey in 2015 and 2016 undertaken for this biocertification assessment (Figure 8).
Pultenaea pedunculata	Matted Bush- pea	E	-	BCAM, Atlas	In NSW, <i>Pultenaea pedunculata</i> is known from three disjunct populations, in the Cumberland Plains in Sydney, the coast between Tathra and Bermagui and the Windellama area south of Goulburn. It grows in woodland vegetation but plants have also been found on road batters and coastal cliffs. It is largely confined to loamy soils in dry gullies in populations in the Windellama area (OEH 2015d).	No	No	Marginal habitat present.	No. Already surveyed for by ELA (2014 2015a and b). Also not recorded during additional survey in 2015 and 2016 undertaken for this biocertification assessment (Figure 8).

Scientific name	Common name	TSC Act	EPBC Act	Data source	Habitat association	Recorded on site	Likelihood	Justification
Streblus pendulinus	Siah's backbone	-	E	PMST	On the Australian mainland, Siah's Backbone is found in warmer rainforests, chiefly along watercourses. The altitudinal range is from near sea level to 800 m above sea level. The species grows in well developed rainforest, gallery forest and drier, more seasonal rainforest (OEH 2015d).	No	No	No suitable habitat present.
Tetratheca glandulosa		V		BCAM	Restricted to Baulkham Hills, Gosford, Hawkesbury, Hornsby, Ku-ring-gai, Pittwater, Ryde, Warringah, and Wyong LGAs. Associated with shale-sandstone transition habitat where shale-cappings occur over sandstone (OEH 2015d).	No	No	Outside known range and margina present.
Thesium australe	Austral Toadflax	V	V	PMST	Occurs in grassland on coastal headlands or grassland and grassy woodland away from the coast (OEH 2015d).	No	No	Outside known range.
<i>Thelymitra</i> sp. Kangaloon	Kangaloon Sun-orchid	CE	CE	PMST	Thelymitra sp. Kangaloon is only known to occur on the southern tablelands of NSW in the Robertson / Kangaloon / Fitzroy Falls area at 550-700 m above sea level. It is thought to be a short-lived perennial, flowering in late October and early November. It is found in swamps in sedgelands over grey silty grey loam soils. It is known to occur at three swamps that are above the Kangaloon Aquifer, and that are a part of the ecological community "Temperate Highland Peat Swamps on Sandstone" which is listed under the EPBC Act.	No	No	Outside known range.

	Additional survey required
	No
nal habitat	No. Already surveyed for by ELA (2014 2015a and b). Also not recorded during additional survey in 2015 and 2016 undertaken for this biocertification assessment (Figure 8). No
	No

Threatened fauna

Group	Scientific name	Common name	TSC Act	EPBC Act	Data Source	BCAM credit	Habitat association	Likelihood	Justification	Additional survey required
Invertebrate	Meridolum corneovirens	Cumberland Plain Land Snail	E	-	BCAM, Atlas	Species	Associated with open eucalypt forests, particularly Cumberland Plain Woodland. Found under fallen logs, debris and in bark and leaf litter around the trunk of gum trees or burrowing in loose soil around clumps of grass. Urban waste may also form suitable habitat (OEH 2015d).	Unlikely	Despite records across Appin Road, along Woodhouse Creek and in Noorumba Reserve, no leaf litter accumulation present	No. Habitat assessed by ELA (2014) as unsuitable
Amphibian	Heleioporus australiacus	Giant Burrowing Frog	V	V	Atlas, PMST	Species	Forages in woodlands, wet heath, dry and wet sclerophyll forest. Associated with semi-permanent to ephemeral sand or rock based streams, where the soil is soft and sandy so that burrows can be constructed (OEH 2015d).	No	No suitable habitat present	No
Amphibian	Litoria aurea	Green and Golden Bell Frog	E	V	BCAM, PMST	Species	This species has been observed utilising a variety of natural and man- made waterbodies such as coastal swamps, marshes, dune swales, lagoons, lakes, other estuary wetlands, riverine floodplain wetlands and billabongs, stormwater detention basins, farm dams, bunded areas, drains, ditches and any other structure capable of storing water. Preferable habitat for this species includes attributes such as shallow, still or slow flowing, permanent and/or widely fluctuating water bodies that are unpolluted and without heavy shading. Large permanent swamps and ponds exhibiting well-established fringing vegetation (especially bulrushes–Typha sp. and spikerushes–Eleocharis sp.) adjacent to open grassland areas for foraging are preferable. Ponds that are typically inhabited tend to be free from predatory fish such as Mosquito Fish (<i>Gambusia holbrooki</i>) (OEH 2015d). Recorded at Birwiri Creek, 7km to north of BCAA, in 2015	Unlikely	No suitable habitat present	No. All potential habitat surveyed and species not recorded (Appendix H).
Amphibian	Litoria littlejohnii	Littlejohn's Tree Frog	V	V	PMST	Species	Littlejohn's Tree Frog occurs along permanent rocky streams with thick fringing vegetation associated with eucalypt woodlands and heaths among sandstone outcrops. It appears to be restricted to sandstone woodland and heath communities at mid to high altitude (OEH 2015d).	No	No suitable habitat present	No
Amphibian	Litoria raniformis	Southern Bell Frog	E	V	PMST	Not listed in Bionet	Relatively still or slow-flowing sites such as billabongs, ponds, lakes or farm dams, especially where Typha sp., Eleocharis sp. and Phragmites sp. (Bulrushes) are present. This species is common in lignum shrublands, black box and River Red Gum woodlands, irrigation channels and at the periphery of rivers in the southern parts of NSW. This species occurs in vegetation types such as open grassland, open forest and ephemeral and permanent non-saline marshes and swamps. Open grassland and ephemeral permanent non-saline marshes and swamps have also been associated with this species (OEH 2015d).	No	No suitable habitat present	No
Amphibian	Pseudophryne australis	Red-crowned Toadlet	V		Atlas	Species	Occurs in open forests, mostly on Hawkesbury and Narrabeen Sandstones. Inhabits periodically wet drainage lines below sandstone ridges that often have shale lenses or cappings (OEH 2015d).	No	No suitable habitat present	No

Group	Scientific name	Common name	TSC Act	EPBC Act	Data Source	BCAM credit	Habitat association	Likelihood	Justification	Additional survey required
Reptile	Hoplocephalus bungaroides	Broad- headed Snake	E	V	Atlas, PMST	Species	Typical sites consist of exposed sandstone outcrops and benching where the vegetation is predominantly woodland, open woodland and/or heath on Triassic sandstone of the Sydney Basin. They utilise rock crevices and exfoliating sheets of weathered sandstone during the cooler months and tree hollows during summer (OEH 2015d).	No	No suitable habitat present	No
Reptile	Varanus rosenbergi	Rosenberg's Goanna	V	-	BCAM, Atlas	Species	Associated with Sydney sandstone woodland and heath land. Rocks, hollow logs and burrows are utilised for shelter (OEH 2015d).	No	No suitable habitat present	No. Already surveyed for by ELA (2014)
Birds	Anthochaera phrygia	Regent Honeyeater	E	Ε&Μ	BCAM, PMST	Species	Associated with temperate eucalypt woodland and open forest including forest edges, wooded farmland and urban areas with mature eucalypts, and riparian forests of River Oak (<i>Casuarina cunninghamiana</i>). Areas containing Swamp Mahogany (<i>Eucalyptus robusta</i>) in coastal areas have been observed to be utilised. The Regent Honeyeater primarily feeds on nectar from box and ironbark eucalypts and occasionally from banksias and mistletoes. As such it is reliant on locally abundant nectar sources with different flowering times to provide reliable supply of nectar (OEH 2015d).	Unlikely	Marginal habitat present	No. Bird surveys already undertaken by ELA (2014)
Birds	Botaurus poiciloptilus	Australasian Bittern	V	-	PMST	Species	Terrestrial wetlands with tall dense vegetation, occasionally estuarine habitats. Reedbeds, swamps, streams, estuaries (OEH 2015d).	No	No suitable habitat present	No. Bird surveys already undertaken by ELA (2014)
Birds	Burhinus grallarius	Bush Stone- curlew	E	-	BCAM	Ecosystem	Associated with dry open woodland with grassy areas, dune scrubs, in savanna areas, the fringes of mangroves, golf courses and open forest / farmland. Forages in areas with fallen timber, leaf litter, little undergrowth and where the grass is short and patchy. Is thought to require large tracts of habitat to support breeding, in which there is a preference for relatively undisturbed in lightly disturbed (OEH 2015d).	No	No suitable habitat present	No. Bird surveys already undertaken by ELA (2014)
Birds	Callocephalon fimbriatum	Gang-gang Cockatoo	V	-	BCAM, Atlas	Ecosystem	During summer in dense, tall, wet forests of mountains and gullies, alpine woodlands. In winter they occur at lower altitudes in drier more open forests and woodlands, particularly box-ironbark assemblages. They sometimes inhabit woodland, farms and suburbs in autumn/winter (OEH 2015d).	No	No suitable habitat present	No. Bird surveys already undertaken by ELA (2014)
Birds	Calyptorhynchus lathami	Glossy Black- Cockatoo	V	-	Atlas	Ecosystem	Associated with a variety of forest types containing Allocasuarina species, usually reflecting the poor nutrient status of underlying soils. Intact drier forest types with less rugged landscapes are preferred. Nests in large trees with large hollows (OEH 2015d).	No	No suitable habitat present	No. Bird surveys already undertaken by ELA (2014)
Birds	Climacteris picumnus victoriae	Brown Treecreeper (eastern subspecies)	V	-	BCAM, Atlas	Ecosystem	Distributed through central NSW on the western side of the Great Dividing Range and sparsely scattered to the east of the Divide in drier areas such as the Cumberland Plain of Western Sydney, and in parts of the Hunter, Clarence, Richmond and Snowy River valleys. The Brown Treecreeper occupies eucalypt woodlands, particularly open woodland lacking a dense understorey. It is sedentary and nests in tree hollows within permanent territories (OEH 2015d).	Unlikely	Marginal habitat present	No. Bird surveys already undertaken by ELA (2014)

Group	Scientific name	Common name	TSC Act	EPBC Act	Data Source	BCAM credit	Habitat association	Likelihood	Justification	Additional survey required
Birds	Daphoenositta chrysoptera	Varied Sittella	V	-	BCAM, Atlas	Ecosystem	Distribution includes most of mainland Australia except deserts and open grasslands. Prefers eucalypt forests and woodlands with rough-barked species, or mature smooth-barked gums with dead branches, mallee and Acacia woodland. Feeds on arthropods from bark, dead branches, or small branches and twigs (OEH 2015d).	Unlikely	Marginal habitat present	No. Bird surveys already undertaken by ELA (2014)
Birds	Dasyornis brachypterus	Eastern Bristlebird	E	E	PMST	Species	Habitat is characterised by dense, low vegetation and includes sedgeland, heathland, swampland, shrubland, sclerophyll forest and woodland, and rainforest, as well as open woodland with a heathy understorey. In northern NSW occurs in open forest with tussocky grass understorey. All of these vegetation types are fire prone, aside from the rainforest habitatas utilised by the northern population as fire refuge. Age of habitat since fires (fire-age) is of paramount importance to this species; Illawarra and southern populations reach maximum densities in habitat that has not been burnt for at least 15 years; however, in the northern NSW population a lack of fire in grassy forest may be detrimental as grassy tussock nesting habitat becomes unsuitable after long periods without fire; northern NSW birds are usually found in habitats burnt five to 10 years previously (OEH 2015d).	No	No suitable habitat present	No. Bird surveys already undertaken by ELA (2014)
Birds	Ephippiorhynchus asiaticus	Black-necked Stork	E	-	Atlas	Species	Associated with tropical and warm temperate terrestrial wetlands, estuarine and littoral habitats, and occasionally woodlands and grasslands floodplains. Forages in fresh or saline waters up to 0.5m deep, mainly in open fresh waters, extensive sheets of shallow water over grasslands or sedgeland, mangroves, mudflats, shallow swamps with short emergent vegetation and permanent billabongs and pools on floodplains (OEH 2015d).	No	No suitable habitat present	No. Bird surveys already undertaken by ELA (2014)
Birds	Glossopsitta pusilla	Little Lorikeet	V	-	BCAM, Atlas	Ecosystem	In New South Wales Little Lorikeets are distributed in forests and woodlands from the coast to the western slopes of the Great Dividing Range, extending westwards to the vicinity of Albury, Parkes, Dubbo and Narrabri. Little Lorikeets mostly occur in dry, open eucalypt forests and woodlands. They have been recorded from both old-growth and logged forests in the eastern part of their range, and in remnant woodland patches and roadside vegetation on the western slopes. They feed primarily on nectar and pollen in the tree canopy, particularly on profusely-flowering eucalypts, but also on a variety of other species including melaleucas and mistletoes (OEH 2015d).	Recorded	Recorded by ELA (2014)	No as already recorded and an ecosystem species
Birds	Hieraaetus morphnoides	Little Eagle	V	-	BCAM, Atlas	Ecosystem	Utilises open eucalypt, sheoak and acacia forest, woodland or open woodland. Uses tall trees for nesting, with a large stick nest being built. Lays eggs in spring, and young fledge in early summer. Preys on birds, reptiles and mammals, and occasionally feeds on large insects or carrion (OEH 2015d).	Potential	Suitable habitat present	No. Bird surveys already undertaken by ELA (2014) and species is an ecosystem species
Birds	Lathamus discolor	Swift Parrot	E	E	BCAM, Atlas, PMST	Ecosystem	Breeds in Tasmania between September and January. Migrates to mainland in autumn, where it forages on profuse flowering Eucalypts. Hence, in this region, autumn and winter flowering eucalypts are	Potential	Suitable habitat present	No. Bird surveys already undertaken by ELA (2014) and

Group	Scientific name	Common name	TSC Act	EPBC Act	Data Source	BCAM credit	Habitat association	Likelihood	Justification	Additional survey required
							important for this species. Favoured feed trees include winter flowering species such as Swamp Mahogany (<i>Eucalyptus robusta</i>), Spotted Gum (<i>Corymbia maculata</i>), Red Bloodwood (<i>C. gummifera</i>), Mugga Ironbark (<i>E. sideroxylon</i>), and White Box (<i>E. albens</i>) (OEH 2015d).			species is an ecosystem species
Birds	Lophoictinia isura	Square-tailed Kite	V	-	BCAM, Atlas	Ecosystem	Found in a variety of timbered habitats including dry woodlands and open forests. Shows a particular preference for timbered watercourses (OEH 2015d).	Potential	Suitable habitat present	No. Bird surveys already undertaken by ELA (2014) and species is an ecosystem species
Birds	Melanodryas cucullata cucullata	Hooded Robin (south- eastern form)	V	-	BCAM	Ecosystem	Prefers lightly wooded country, usually open eucalypt woodland, acacia scrub and mallee, often in or near clearings or open areas (OEH 2015d)	Potential	Suitable habitat present	No. Bird surveys already undertaken by ELA (2014) and species is an ecosystem species
Birds	Melithreptus gularis gularis	Black- chinned Honeyeater (eastern subspecies)	V	-	BCAM	Ecosystem	Occupies mostly upper levels of drier open forests or woodlands dominated by box and ironbark eucalypts, especially Mugga Ironbark (<i>Eucalyptus sideroxylon</i>), White Box (<i>E. albens</i>), Inland Grey Box (<i>E. microcarpa</i>), Yellow Box (<i>E. melliodora</i>), Blakely's Red Gum (<i>E. blakelyi</i>) and Forest Red Gum (<i>E. tereticornis</i>) (OEH 2015d).	Unlikely	Prefers other habitats	No. Bird surveys already undertaken by ELA (2014)
Birds	Neophema pulchella	Turquoise Parrot	V	-	BCAM	Ecosystem	Lives on the edges of eucalypt woodland adjoining clearings, timbered ridges and creeks in farmland (OEH 2015d).	Unlikely	Prefers other habitats	No. Bird surveys already undertaken by ELA (2014)
Birds	Ninox connivens	Barking Owl	V	-	BCAM	Ecosystem	Inhabits woodland and open forest, including fragmented remnants and partly cleared farmland. It is flexible in its habitat use, and hunting can extend in to closed forest and more open areas (OEH 2015d).	Potential	Suitable habitat present	No. Species is an ecosystem species
Birds	Ninox strenua	Powerful Owl	V	-	BCAM, Atlas	Ecosystem	The Powerful Owl is associated with a wide range of wet and dry forest types with a high density of prey, such as arboreal mammals, large birds and flying foxes. Large trees with hollows at least 0.5m deep are required for shelter and breeding (OEH 2015d).	Potential	Suitable habitat present	No. Species is an ecosystem species
Birds	Petroica boodang	Scarlet Robin	V	-	BCAM, Atlas	Ecosystem	Occurs from the coast to the inland slopes in NSW. After breeding (July- Jan), some disperse to the lower valleys and plains of the tablelands and slopes. Primarily resides in dry eucalypt forests and woodlands, with usually open and grassy understorey, with scattered shrubs. Abundant logs and fallen timber are important habitat components. In autumn and winter many Scarlet Robins live in open grassy woodlands, and grasslands or grazed paddocks with scattered trees, and may join mixed flocks of other small insectivorous birds (OEH 2015d).	Unlikely	Prefers other habitats	No. Bird surveys already undertaken by ELA (2014)
Birds	Rostratula australis	Painted Snipe (Australian subspecies)	E	V	PMST	Ecosystem	Prefers fringes of swamps, dams and nearby marshy areas where there is a cover of grasses, lignum, low scrub or open timber. Nests on the ground amongst tall vegetation, such as grasses, tussocks or reeds. Breeding is often in response to local conditions; generally occurs from September to December. Forages nocturnally on mud-flats and in	No	No suitable habitat present	No. Bird surveys already undertaken by ELA (2014)

Group	Scientific name	Common name	TSC Act	EPBC Act	Data Source	BCAM credit	Habitat association	Likelihood	Justification	Additional survey required
							shallow water. Feeds on worms, molluscs, insects and some plant-matter (OEH 2015d).			
Birds	Stagonopleura guttata	Diamond Firetail	V	-	BCAM, Atlas	Ecosystem	Typically found in grassy eucalypt woodlands, but also occurs in open forest, mallee, Natural Temperate Grassland, and in secondary grassland derived from other communities. It is often found in riparian areas and sometimes in lightly wooded farmland. Appears to be sedentary, though some populations move locally, especially those in the south (OEH 2015d).	Unlikely	Prefers other habitats	No. Bird surveys already undertaken by ELA (2014)
Birds	Stictonetta naevosa	Freckled Duck	V	-	Atlas	Ecosystem	Associated with a variety of plankton-rich wetlands, such as heavily vegetated, large open lakes and their shores, creeks, farm dams, sewerage ponds and floodwaters (OEH 2015d).	Unlikely	Marginal habitat present	No. Bird surveys already undertaken by ELA (2014)
Birds	Tyto novaehollandiae	Masked Owl	V	-	BCAM, Atlas	Ecosystem	Lives in dry eucalypt forests and woodlands from sea level to 1100 m (OEH 2015d).	Potential	Suitable habitat present	No as ecosystem species
Mammal	Cercartetus nanus	Eastern Pygmy- possum	V	-	Atlas	Species	Found in wet and dry eucalypt forest, subalpine woodland, coastal banksia woodland and wet heath. Pygmy-Possums feed mostly on the pollen and nectar from banksias, eucalypts and understorey plants and will also eat insects, seeds and fruit. Small tree hollows are favoured as day nesting sites, but nests have also been found under bark, in old birds nests and in the branch forks of tea-trees (OEH 2015d).	No	No suitable habitat present	No
Mammal	Dasyurus maculatus Dasyurus maculatus maculatus	Spotted-tailed Quoll Spotted-tailed Quoll (SE mainland population)	V -	- E	BCAM, Atlas, PMST	Ecosystem	The Spotted-tailed Quoll inhabits a range of forest communities including wet and dry sclerophyll forests, coastal heathlands and rainforests, more frequently recorded near the ecotones of closed and open forest. Individual animals use hollow-bearing trees, fallen logs, small caves, rock crevices, boulder fields and rocky-cliff faces as den sites. Maternal den sites are logs with cryptic entrances; rock outcrops; windrows; burrows (OEH 2015d).	No	Marginal habitat present	No. Already surveyed for by ELA (2014)
Mammal	Isoodon obesulus	Southern Brown Bandicoot	E	E	PMST	Species	This species is associated with heath, coastal scrub, heathy forests, shrubland and woodland on well drained soils. This species is thought to display a preference for newly regenerating heathland and other areas prone to fire (OEH 2015d).	No	No suitable habitat present	No
Mammal	Petaurus norfolcensis	Squirrel Glider	V	-	Atlas	Species	Associated with dry hardwood forest and woodlands. Habitats typically include gum barked and high nectar producing species, including winter flower species. The presence of hollow bearing eucalypts is a critical habitat value (OEH 2015d).	Potential	Recorded in Woodhouse Creek, 2016	No
Mammal	Petrogale penicillata	Brush-tailed Rock-wallaby	E	V	PMST	Species	Rocky areas in a variety of habitats, typically north facing sites with numerous ledges, caves and crevices (OEH 2015d).	No	No suitable habitat present	No
Mammal	Phascolarctos cinereus	Koala	V	V	BCAM, Atlas, PMST	Species	Associated with both wet and dry Eucalypt forest and woodland that contains a canopy cover of approximately 10 to 70%, with acceptable Eucalypt food trees. Some preferred Eucalyptus species are: <i>Eucalyptus tereticornis, E. punctata, E. cypellocarpa, E. viminalis</i> (OEH 2015d)	Potential	Marginal habitat present	No additional survey required. Species has been assumed

Group	Scientific name	Common name	TSC Act	EPBC Act	Data Source	BCAM credit	Habitat association	Likelihood	Justification	Additional survey required
										to be present in study area
Mammal	Pseudomys novaehollandiae	New Holland Mouse	-	V	PMST	Ecosystem	A small burrowing native rodent with a fragmented distribution across Tasmania, Victoria, New South Wales and Queensland. Inhabits open heathlands, open woodlands with a heathland understorey and vegetated sand dunes. A social animal, living predominantly in burrows shared with other individuals. The home range of the New Holland Mouse ranges from 0.44 ha to 1.4 ha and the species peaks in abundance during early to mid stages of vegetation succession typically induced by fire (OEH 2015d).	No	No suitable habitat present	No
Mammal- bat	Chalinolobus dwyeri	Large-eared Pied Bat	V	V	BCAM, Atlas, PMST	Species credit (Breeding habitat)	The Large-eared Pied Bat has been recorded in a variety of habitats, including dry sclerophyll forests, woodland, sub-alpine woodland, edges of rainforests and wet sclerophyll forests. This species roosts in caves, rock overhangs and disused mine shafts and as such is usually associated with rock outcrops and cliff faces. Found in well-timbered areas containing gullies (OEH 2015d).	Recorded	Marginal habitat present	No breeding habitat present within BCAA
Mammal- bat	Falsistrellus tasmaniensis	Eastern False Pipistrelle	V	-	BCAM, Atlas	Ecosystem	Prefers moist habitats with trees taller than 20m. Roosts in tree hollows but has also been found roosting in buildings or under loose bark (OEH 2015d).	Recorded	Recorded by ELA (2014)	No as already recorded and species is an ecosystem species
Mammal- bat	Miniopterus australis	Little Bentwing Bat	V	-	BCAM, Atlas	Ecosystem and Species (breeding)	East coast and ranges of Australia from Cape York in Queensland to Wollongong in NSW. Moist eucalypt forest, rainforest, vine thicket, wet and dry sclerophyll forest, Melaleuca swamps, dense coastal forests and banksia scrub (OEH 2015d).	Potential	Suitable habitat present	No as ecosystem species and no suitable breeding habitat
Mammal- bat	Miniopterus schreibersii oceanensis	Eastern Bent- wing Bat	V	-	BCAM, Atlas	Ecosystem and Species (breeding	Associated with a range of habitats such as rainforest, wet and dry sclerophyll forest, monsoon forest, open woodland, paperbark forests and open grassland. It forages above and below the tree canopy on small insects. Will utilise caves, old mines, and stormwater channels, under bridges and occasionally buildings for shelter (OEH 2015d).	Recorded	Recorded by ELA (2014)	No as already recorded and species is an ecosystem species. There is no suitable breeding habitat present
Mammal- bat	Mormopterus norfolkensis	Eastern Freetail Bat	V	-	BCAM, Atlas	Ecosystem	Most records of this species are from dry eucalypt forest and woodland east of the Great Dividing Range. Individuals have, however, been recorded flying low over a rocky river in rainforest and wet sclerophyll forest and foraging in clearings at forest edges. Primarily roosts in hollows or behind loose bark in mature eucalypts, but have been observed roosting in the roof of a hut (OEH 2015d).	Recorded	Recorded by ELA (2014)	No as already recorded and species is an ecosystem species
Mammal- bat	Myotis macropus	Southern Myotis	V	-	BCAM, Atlas	Ecosystem and Species (breeding	The Large-footed Myotis is found in the coastal band from the north-west of Australia, across the top-end and south to western Victoria. Will occupy most habitat types such as mangroves, paperbark swamps, riverine monsoon forest, rainforest, wet and dry sclerophyll forest, open woodland and River Red Gum woodland, close to water. While roosting (in groups of 10-15) is most commonly associated with caves, this	Recorded	Recorded by ELA (2014)	Potential breeding habitat (hollow bearing trees within 200m of permanent water) searched during breeding

Group	Scientific name	Common name	TSC Act	EPBC Act	Data Source	BCAM credit	Habitat association	Likelihood	Justification	Additional survey required
							species has been observed to roost in tree hollows, amongst vegetation, in clumps of Pandanus, under bridges, in mines, tunnels and stormwater drains, however with specific roost requirements. Forages over streams and pools catching insects and small fish. In NSW females have one young each year usually in November or December (OEH 2015d)			season (Appendix H).
Mammal- bat	Pteropus poliocephalus	Grey-headed Flying-Fox	V		BCAM, Atlas, PMST	Ecosystem and Species (breeding	Inhabits a wide range of habitats including rainforest, mangroves, paperbark forests, wet and dry sclerophyll forests and cultivated areas. Camps are often located in gullies, typically close to water, in vegetation with a dense canopy (OEH 2015d).	Potential	Suitable habitat present	No as ecosystem species and no suitable breeding habitat
Mammal- bat	Saccolaimus flaviventris	Yellow-bellied Sheathtail Bat	V		Atlas	Ecosystem	Found in almost all habitats, from wet and dry sclerophyll forest, open woodland, open country, mallee, rainforests, heathland and waterbodies. Roosts in tree hollows; may also use caves; has also been recorded in a tree hollow in a paddock and in abandoned sugar glider nests. The Yellow-bellied Sheathtail-bat is dependent on suitable hollow-bearing trees to provide roost sites, which may be a limiting factor on populations in cleared or fragmented habitats (OEH 2015d).	Recorded	Recorded by ELA (2014)	No as already recorded and species is an ecosystem species
Mammal- bat	Scoteanax rueppellii	Greater Broad-nosed Bat	V		BCAM, Atlas	Ecosystem	Associated with moist gullies in mature coastal forest, or rainforest, east of the Great Dividing Range, tending to be more frequently located in more productive forests. Within denser vegetation types use is made of natural and man-made openings such as roads, creeks and small rivers, where it hawks backwards and forwards for prey (OEH 2015d).	Recorded	Recorded by ELA (2014)	No as already recorded and species is an ecosystem species
Migratory	Apus pacificus	Fork-tailed Swift		М	PMST	Ecosystem	Sometimes travels with Needletails. Varied habitat with a possible tendency to more arid areas but also over coasts and urban areas.	Potential	Species may use site on occasion	No as ecosystem species
Migratory	Ardea alba	Great Egret		М	PMST	Ecosystem	The Great Egret is common and widespread in Australia. It forages in a wide range of wet and dry habitats including permanent and ephemeral freshwaters, wet pasture and estuarine mangroves and mudflats.	Potential	Suitable wetland areas present	No as ecosystem species
Migratory	Ardea ibis	Cattle Egret		Μ	PMST	Ecosystem	Cattle Egrets forage on pasture, marsh, grassy road verges, rain puddles and croplands, but not usually in the open water of streams or lakes and they avoid marine environments. Some individuals stay close to the natal heronry from one nesting season to the next, but the majority leave the district in autumn and return the next spring. Cattle Egrets are likely to spend the winter dispersed along the coastal plain and only a small number have been recovered west of the Great Dividing Range.	Recorded	Recorded by ELA (2014)	No as already recorded and species is an ecosystem species
Migratory	Gallinago hardwickii	Latham's Snipe		М	PMST	Ecosystem	A variety of permanent and ephemeral wetlands, preferring open fresh water wetlands with nearby cover. Occupies a variety of vegetation around wetlands including wetland grasses and open wooded swamps.	No	No suitable habitat present	No
Migratory	Haliaeetus leucogaster	White-bellied Sea Eagle		М	PMST	Ecosystem	Forages over large open fresh or saline waterbodies, coastal seas and open terrestrial areas. Breeding habitat consists of tall trees, mangroves, cliffs, rocky outcrops, silts, caves and crevices and is located along the	No	No suitable habitat present	No

Group	Scientific name	Common name	TSC Act	EPBC Act	Data Source	BCAM credit	Habitat association	Likelihood	Justification	Additional survey required
							coast or major rivers. Breeding habitat is usually in or close to water, but may occur up to a kilometre away.			
Migratory	Hirundapus caudacutus	White throated Needletail		М	PMST	Ecosystem	Forages aerially over a variety of habitats usually over coastal and mountain areas, most likely with a preference for wooded areas. Has been observed roosting in dense foliage of canopy trees, and may seek refuge in tree hollows in inclement weather.	Potential	Species may use site on occasion	No as this is an ecosystem species
Migratory	Merops ornatus	Rainbow Bee-eater		М	PMST	Ecosystem	Resident in coastal and subcoastal northern Australia; regular breeding migrant in southern Australia, arriving September to October, departing February to March, some occasionally present April to May. Occurs in open country, chiefly at suitable breeding places in areas of sandy or loamy soil: sand-ridges, riverbanks, road-cuttings, sand-pits, occasionally coastal cliffs. Nest is a chamber a the end of a burrow, up to 1.6 m long, tunnelled in flat or sloping ground, sandy back or cutting.	Likely	Suitable open and wetland habitats available	No as this is an ecosystem species
Migratory	Monarcha melanopsis	Black-faced Monarch		М	PMST	Ecosystem	Rainforest and eucalypt forests, feeding in tangled understorey.	No	No suitable habitat present	No
Migratory	Myiagra cyanoleuca	Satin Flycatcher		М	PMST	Ecosystem	Wetter dense forest.	No	No suitable habitat present	No
Migratory	Pandion cristatus	Eastern Osprey	V	М	PMST	Ecosystem	Favour coastal areas, especially the mouths of large rivers, lagoons and lakes.	No	No suitable habitat present	No
Migratory	Rhipidura rufifrons	Rufous Fantail	-	М	PMST	Ecosystem	The Rufous Fantail is a summer breeding migrant to southeastern Australia. The Rufous Fantail is found in rainforest, dense wet eucalypt and monsoon forests, paperbark and mangrove swamps and riverside vegetation. Open country may be used by the Rufous Fantail during migration.	No	No suitable habitat present	No

Appendix E: Supplementary Green and Golden Bell Frog and Myotis breeding habitat surveys

Provided as a separate Pdf report.

Appendix F: Vegetation type profiles

Biometric Vegetation	HN526 -Forest Red Gum – Rough-barked Apple grassy woodland on alluvial flats of the					
Туре	Cumberland Plain, Sydney Basin Bioregion					
Description	This community mostly had a woodland structure. The mid stratum was uniformly present within this vegetation type and was quite dense. The ground stratum was extremely sparse and there was a fair amount of leaf litter build up and fallen logs present.					
Location and habitat	This community occurred in the north of the BCAA along a second/ third order stream, which is an intermittent tributary that flows into Menangle Creek. The creek banks varied from steep banks with active erosion to areas of gentle slope.					
Ancillary codes	One ancillary codes was identified for this vegetation type: sparse					
Sampling locations	Sparse – A01					
Upper stratum	The canopy of this vegetation type was comprised of <i>Eucalyptus moluccana</i> (Grey Box) and <i>E. tereticornis</i> (Forest Red Gum).					
Midstorey	This was dominated by exotic species, mostly <i>Ligustrum lucidum</i> (Large-leaved Privet), <i>Ligustrum sinense</i> (Small-leaved Privet), and <i>Olea europaea</i> var. <i>cuspidata</i> (African Olive).					
Groundcovers	The under-storey was extremely sparse having been shaded by the shrub layer, and species richness was low. It included a mix of native and introduced species: <i>Oplismenus aemulus</i> (Australian Basket Grass) and <i>Einadia hastata</i> (Berry Saltbush), and <i>Rubus fruiticosus</i> sp. aggregate (Blackberry), <i>Cirsium vulgare</i> (Spear Thistle), and <i>Conyza bonariensis</i> (Fleabane).					
Corresponding vegetation type	River-Flat Eucalypt Forest					
Threatened Species	No threatened flora or fauna were recorded within this BVT, although it is likely that threatened bat species use the community.					

Biometric Vegetation Type	HN528 - Grey Box - Forest Red Gum grassy woodland on flats of the southern Cumberland Plain, Sydney Basin Bioregion					
Description	This community had a woodland structure. The mid stratum was present in some areas and absent in others. The ground stratum included a combination of grasses and herbs. The community has been subject to a long history of disturbance; it was degraded in areas, with erosion and compaction of soils evident.					
Location and habitat	The community occurred in the northern half of the BCAA and was contiguous with native vegetation of the same type as well as other vegetation types (River-Flat Eucaypt Forest). The patches occurred on gentle slopes at low topography on clay soils.					
Ancillary codes	 Three different ancillary codes were identified for this vegetation types as follows: Olive – applied to the north western patch which was in moderate to good condition due to the presence of fallen logs and trees with hollows, and had a mid-storey dominated by <i>Olea europaea</i> var. <i>cuspidata</i>. Native - applied to the north eastern patch which lacked a mid-storey layer and had a ground layer dominated by native grasses. Scattered Paddock Trees – applied to remaining areas where the community occurred. These areas were comprised of canopy species with an exotic groundcover. No mid-storey was present in these areas. 					
Sampling locations	Olive – B01, B02 Native – D01, D02 Scattered Paddock Trees – B1_2013, C2_2013 (undertaken by ELA 2014)					
Upper stratum	The canopy of this vegetation type was dominated by <i>Eucalyptus tereticornis</i> (Forest Red Gum), although <i>E. creber</i> (Narrow-leaved Ironbark) and <i>E. moluccana</i> were also present.					
Midstorey	A shrub layer was absent through most of the BCAA. Where present, it was largely composed of the introduced species <i>Olea europaea</i> var. <i>cuspidata</i> (African Olive), with a small amount of native <i>Bursaria spinosa</i> (Blackthorn) present.					
Groundcovers	The ground cover diversity was generally very poor. It was composed of native and exotic grasses: Austrostipa elegantissima (Feather Speargrass), Aristida ramosa (Purple Wiregrass), Microlaena stipoides (Weeping Grass), Bothriochloa macra (Redleg Grass), Rytidosperma sp., Eragrostis brownii (Brown's Lovegrass), Ehrharta erecta (Panic Veldtgrass), Pennisetum clandestinum (Kikuyu), Paspalum dilatatum (Paspalum), with common native sedges, herbs and scramblers, including Cyperus gracilis (Slender Flat-sedge), Glycine clandestina, Dichondra repens (Kidney Weed), Einadia spp., and Oxalis perennans, also present.					
Corresponding vegetation type	Cumberland Plain Woodland					
Threatened Species	No threatened flora or fauna were recorded within this BVT but a number of threatened bat species were recorded.					

Biometric Vegetation Type	Hn556 - Narrow-leaved Ironbark – Broad-leaved Ironbark – Grey Gum open forest of the edges of the Cumberland Plain, Sydney Basin Bioregion						
Description	This community had a woodland structure. The mid stratum was absent across much of the community, but was present within Dzwonniks land, which contains land proposed for conservation. The ground stratum included a combination of grasses and herbs. The community has been subject to a long history of disturbance, through clearing, prolonged grazing, and fertilizer application, although Dzwonniks land, which contains land proposed for conservation, has been subject to lower levels of disturbance.						
Location and habitat	The community occurred in the southern portions of the BCAA and was contiguous with native vegetation of the same type in some areas, or occurred as scattered patches. The community occurred on gentle slopes at low topography on transitional soils. Sandstone outcrops were evident in the community.						
Ancillary codes	 Eight different ancillary codes were identified for this vegetation types as follows: Good North – applied to approximately three quarters of the northern patch (eastern side) within Dzwonniks land. This was in moderate to good condition and had a native mid-storey and low incidence of weeds. It also contained trees with hollows, and had all canopy species regenerating. Thinned South - applied to a small portion of the southern patch (western side) within Dzwonniks land. This was in moderate to good condition but had a thinned canopy and mid-storey and a moderate incidence of weeds. Thinned North - applied to approximately one quarter of the northern patch (western side) within Dzwonniks land. This was in moderate to good condition but had a thinned canopy and mid-storey and a higher incidence of weeds. Good South – applied to the majority of the southern patch (eastern side) within Dzwonniks land. This was in low condition and had a sparse native mid-storey and moderate incidence of weeds. Good South – applied to a small patch along the western boundary of the BCAA, and a strip along the eastern boundary of the BCAA. This patch was in low condition, had a native dominated ground layer and was less subject to disturbance through grazing. Exotic - applied to a larger patch along the western boundary of the BCAA which was in low condition and had a ground layer dominated by exotic species, although some native species were nevertheless present. Scattered Paddock Trees – applied to remaining areas where the community occurred. These areas were in low condition and comprised of canopy species within Dzwonniks land that will be revegetated. These areas were in low condition, lacked a canopy and mid-storey, and had a high incidence of weeds. 						
Sampling locations	Good North – D1_2013 (undertaken by ELA 2014) Thinned South – F3_2013 (undertaken by ELA 2014) Thinned North – F2_2013 (undertaken by ELA 2014) Good South – F1_2013 (undertaken by ELA 2014) Native – G01, H01, H02 Exotic – E01, E02, E03 Scattered Paddock Trees – A1_2013 (undertaken by ELA 2014), A5 2016, A6 2016						

	Cleared – D2_2013 (undertaken by ELA 2014)
Upper stratum	The canopy of this vegetation type was dominated by <i>Eucalyptus creber</i> (Narrow-leaved Ironbark), <i>E. tereticornis</i> (Forest Red Gum), <i>E. punctata</i> (Grey Gum), and <i>E. moluccana</i> (Grey Box).
Midstorey	A shrub layer was absent due to the grazing across the BCAA.
Groundcovers	The ground cover diversity was generally very poor. It was composed of native and exotic grasses: <i>Microlaena stipoides</i> (Weeping Grass), <i>Eragrostis brownii</i> (Brown's Lovegrass), Cynodon dactylon (Couch), Sporobolus creber (Western Rat-tail Grass), <i>Pennisetum clandestinum</i> (Kikuyu), <i>Setaria parviflora</i> , and <i>Paspalum dilatatum</i> (Paspalum), although the majority was composed of the exotic grass, <i>Pennisetum clandestinum</i> . Besides grasses, there were a few herbs/low shrubs present, including <i>Dichondra repens</i> (Kidney Weed) and the introduced <i>Sida rhombifolia</i> (Paddy's Lucerne).
Corresponding vegetation type (Biolink 2013)	Shale Sandstone Transition Forest
Threatened Species	No threatened flora or fauna were recorded within this BVT but a number of threatened bat species were recorded.

Appendix G: Flora species recorded in Biometric plots

Provided as a separate xls file.

Appendix H: Fauna species recorded in BCAA

Fauna group	Scientific name	Common name		
Frogs	Crinia signifera	Clicking Froglet		
Frogs	Litoria dentata	Bleating Frog		
Frogs	Litoria fallax	Eastern Sedge Frog		
Frogs	Litoria peronii	Peron's Tree Frog		
Frogs	Uperoleia laevigata	Smooth Toadlet		
Reptiles	Eulamprus quoyii	Eastern Water Skink		
Fish	Cyprinus carpio*	Common Carp		
Fish	Gambusia holbrooki*	Eastern Gambusia		
Birds	Alisterus scapularis	King Parrot		
Birds	Anas gracilis	Grey Teal		
Birds	Anas superciliosa	Pacific Black Duck		
Birds	Anthochaera carunculata	Red Wattlebird		
Birds	Anthus novaeseelandiae	Australasian Pipit		
Birds	Ardea ibis ^	Cattle Egret		
Birds	Ardea pacifica	White-necked Heron		
Birds	Aythya australis	Hardhead		
Birds	Cacatua galerita	Sulphur-crested Cockatoo		
Birds	Cacatua sanguinea	Little Corella		
Birds	Calyptorhynchus funereus	Yellow-tailed Black Cockatoos		
Birds	Carduelis carduelis *	European Goldfinch		
Birds	Chenonetta jubata	Australian Wood Duck		
Birds	Cisticola exilis	Golden-headed Cisticola		
Birds	Colluricincla harmonica	Grey Shrike-thrush		
Birds	Coracina novaehollandiae	Black-faced Cuckoo-shrike		
Birds	Corcorax melanorhamphos	White-winged Chough		
Birds	Corvus coronoides	Australian Raven		
Birds	Cracticus tibicen	Australian Magpie		
Birds	Cracticus torquatus	Grey Butcherbird		
Birds	Cygnus atratus	Black Swan		
Birds	Egretta novaehollandiae	White-faced Heron		
Birds	Elseyornis melanops	Black-fronted Dotterel		

Fauna group	Scientific name	Common name	
Birds	Eolophus roseicapillus	Galah	
Birds	Falco cenchroides	Nankeen Kestrel	
Birds	Fulica atra	Eurasian Coot	
Birds	Geopelia humeralis	Bar-shouldered Dove	
Birds	Glossopsitta concinna	Musk Lorikeet	
Birds	Glossopsitta pusilla	Little Lorikeet	
Birds	Grallina cyanoleuca	Magpie-lark	
Birds	Hirundo neoxena	Welcome Swallow	
Birds	Leucosarcia picata	Wonga Pigeon	
Birds	Lichenostomus chrysops	Yellow-faced Honeyeater	
Birds	Malurus cyaneus	Superb Fairy-wren	
Birds	Manorina melanocephala	Noisy Miner	
Birds	Manorina melanophrys	Bell Miner	
Birds	Meliphaga lewinii	Lewin's Honeyeater	
Birds	Myiagra inquieta	Restless Flycatcher	
Birds	Neochmia temporalis	Red-browed Finch	
Birds	Ocyphaps lophotes	Crested Pigeon	
Birds	Pardalotus punctatus	Spotted Pardalote	
Birds	Pardalotus striatus	Striated Pardalote	
Birds	Philemon corniculatus	Noisy Friarbird	
Birds	Platycercus elegans	Crimson Rosella	
Birds	Platycercus eximius	Eastern Rosella	
Birds	Poliocephalus poliocephalus	Hoary-headed Grebe	
Birds	Porphyrio porphyrio	Purple Swamphen	
Birds	Psephotus haematonotus	Red-rumped Parrot	
Birds	Psophodes olivaceus	Eastern Whipbird	
Birds	Ptilonorhynchus violaceus	Satin Bowerbird	
Birds	Rhipidura albiscapa	Grey Fantail	
Birds	Rhipidura leucophrys	Willie Wagtail	
Birds	Strepera graculina	Pied Currawong	
Birds	Sturnus tristis *	Common Myna	
Birds	Sturnus vulgaris *	Common Starling	
Birds	Tachybaptus novaehollandiae	Australasian Grebe	
	•	· · · · · · · · · · · · · · · · · · ·	

Fauna group	Scientific name	Common name
Birds	Threskiornis molucca	Australian White Ibis
Birds	Threskiornis spinicollis	Straw-necked Ibis
Birds	Todiramphus sanctus	Sacred Kingfisher
Birds	Trichoglossus haematodus	Rainbow Lorikeet
Birds	Vanellus miles	Masked Lapwing
Mammals (excluding bats)	Bos taurus *	Domestic Cattle
Mammals (excluding bats)	Equus ferus caballus *	Domestic Horse
Mammals (excluding bats)	Oryctolagus cuniculus *	European Rabbit
Mammals (excluding bats)	Vulpes vulpes *	European Red Fox
Mammals (excluding bats)	Wallabia bicolor	Swamp Wallaby
Mammals - bats	Chalinolobus dwyeri#	Large-eared Pied Bat
Mammals - bats	Chalinolobus gouldii	Gould's Wattled Bat
Mammals - bats	Chalinolobus morio	Chocolate Wattled Bat
Mammals - bats	Falsistrellus tasmaniensis #	Eastern False Pipistrelle
Mammals - bats	Miniopterus schreibersii oceanensis #	Eastern Bentwing Bat
Mammals - bats	Mormopterus norfolkensis #	East-coast Freetail Bat
Mammals - bats	Mormopterus sp2	Eastern Freetail Bat
Mammals - bats	Myotis macropus #	Large-footed Myotis
Mammals - bats	Nyctophilus spp.	Long-eared Bat
Mammals - bats	Saccolaimus flaviventris #	Yellow-bellied Sheathtail Bat
Mammals - bats	Scoteanax orion	Eastern Broad-nosed Bat
Mammals - bats	Scoteanax rueppellii #	Greater Broad-nosed Bat
Mammals - bats	Tadarida australis	White-striped Freetail Bat
Mammals - bats	Vespadelus regulus	Eastern forest Bat
Mammals - bats	Vespadelus vulturnus	Little Forest Bat

* Denotes introduced species, * Denotes threatened species, ^ Denotes migratory species.

Appendix I: 2013 Anabat results

Mt Gilead.

4 Anabat nights 10-11 April 2013.

Bat calls were analysed using the program AnalookW (Version 3.8 25 October 2012, written by Chris Corben, <u>www.hoarybat.com</u>). Call identifications were made using regional based guides to the echolocation calls of microbats in New South Wales (Pennay et al. 2004); and south-east Queensland and north-east New South Wales (Reinhold et al. 2001) and the accompanying reference library of over 200 calls from north-eastern NSW. Available: (<u>http://www.forest.nsw.gov.au/research/bats/default.asp</u>).

Bat calls are analysed using species-specific parameters of the call profile such as call shape, characteristic frequency, initial slope and time between calls (Rinehold et al. 2001). To ensure reliable and accurate results the following protocols (adapted from Lloyd et. al. 2006) were followed:

- Search phase calls were used in the analysis, rather than cruise phase calls or feeding buzzes (McKenzie et al. 2002)
- Recordings containing less than three pulses were not analysed and these sequences were labeled as short (Law et al. 1999)
- Four categories of confidence in species identification were used (Mills et al. 1996):
 - o definite identity not in doubt
 - o probable low probability of confusion with species of similar calls
 - o possible medium to high probability of confusion with species with similar calls
 - unidentifiable calls made by bats which cannot be identified to even a species group.
- Nyctophilus spp. are difficult to identify confidently from their calls and no attempt was made to identify this genus to species level (Pennay et al. 2004)
- Sequences not attributed to microbat echolocation calls were labeled as junk or non-bat calls and don't represent microbat activity at the site
- Sequences labelled as low were of poor quality and therefore not able to be identified to any microbat species, they can however be used as an indicator of microbat activity at the site

Over 320 sequences were recorded from Anabat detectors placed at four separate locations on 10 and 11 April 2013 within the study area at Mt Gilead. Approximately 64% of sequences submitted were able to be identified to species with the remainder being too short or of low quality preventing positive identification of species. General microbat activity was moderate with calls recorded more often than every ten minutes but less often than every two minutes. Feeding buzzes and foraging activity were occasionally recorded.

There were a minimum of 13 species identified including **six vulnerable** species listed under the NSW TSC Act 1987 (Tables 1 - 4). The most commonly recorded species were the threatened **Mormopterus norfolkensis (East-coast Freetail Bat)** and **Chalinolobus gouldii** (Goulds Wattled Bat), accounting for over 66% of positively identified sequences. Only **M. norfolkensis** was found at every Anabat location surveyed. In addition **M. norfolkensis** was commonly one of the first species to be recorded at each Anabat location and on three out of four evenings, also the last species to be recorded. These results are indicative of a nearby roost for **M. norfolkensis**.

Calls of the threatened *Miniopterus schreibersii oceanensis* (Eastern Bentwing Bat) overlap in frequency with those of *Vespadelus darlingtoni* (Large forest bat) and *V. regulus* (Southern Forest Bat) in the Sydney region. Calls were identified as *M.s.oceanensis* when there was a down-sweeping tail, drop of more than 2kHz in the pre-characteristic section, and the pulse shape and time between calls was variable.

The calls of *C. gouldii, Mormopterus sp 2* (Eastern Freetail Bat) and *M. norfolkensis* can be difficult to separate if *C. gouldii* and *M. norfolkensis* are not alternating. Calls were identified as *M. sp 2* when the call shape was flat and the frequency was between 28.5 – 30 kHz. *C. gouldii* and *M. norfolkensis* were distinguished by alternation in call frequency between pulses and differences in their characteristic frequencies.

Calls of the threatened *Myotis macropus* (Large-footed Myotis) are very similar to all Nyctophilus species and it is often difficult to separate these species. Calls were identified as Nyctophilus spp. when the time between calls (TBC) was higher than 95ms and the initial slope (OPS) was lower than 300. Calls were identified as *M. macropus* when the TBC was lower than 75ms and the OPS was greater than 400.

Calls of the threatened **Eastern falsistrelle** (*Falsistrellus tasmaniensis*), are very similar to those of the threatened **Greater broad-nosed bat** (*Scoteanax rueppellii*) and Eastern broad-nosed bat (*Scotorepens orion*). Calls were identified as *F. tasmaniensis* when characteristics of the call sequence eliminated the other two species and /or based upon the down sweeping tail of the calls and on the length of the pre-characteristic section.

Scientific name	Common name	Number of calls	Definite	Probable	Possible
Chalinolobus gouldii / Mormopterus spp.	Gould's Wattled Bat / a Freetail Bat	1			
Chalinolobus gouldii	Gould's Wattled Bat	10	8	2	
Miniopterus schreibersii oceanensis*	Eastern Bentwing Bat	4	1	2	1
Mormopterus norfolkensis*	East-coast Freetail Bat	37	35	2	
Mormopterus species 2 / norfolkensis*	Eastern Freetail Bat / East-coast Freetail Bat	2			
Mormopterus species 2	Eastern Freetail Bat	3	3		
Myotis macropus* / Nyctophilus spp.	Large-footed Myotis / A long eared bat	4			
Myotis macropus*	Large-footed Myotis	7	6		1

Table 1: Species recorded within the study area at Mt Gilead, Anabat 1 on 10 March 2013.

Scientific name	Common name	Number of calls	Definite	Probable	Possible
	Greater Broad-nosed				
Scoteanax rueppellii*	Bat	1	1		
	White-striped Freetail				
Tadarida australis	Bat	1	1		
Vespadelus regulus	Eastern Forest Bat	2		1	1
Vespadelus regulus /					
Miniopterus schreibersii	Eastern Forest Bat /				
oceanensis*	Eastern Bentwing Bat	2			
Low		4			
Short		56			
Total sequences		134			

*Threatened species

Table 2: Species recorded within the study area at Mt Gilead, Anabat 1 on 11 March 2013.

Scientific name	Common name	Number of calls	Definite	Probable	Possible
Miniopterus schreibersii oceanensis*	Eastern Bentwing Bat	4	3	1	
Mormopterus norfolkensis*	East-coast Freetail Bat	17	17		
Mormopterus spp.	a Freetail bat	1			
Vespadelus regulus / Miniopterus schreibersii oceanensis*	Eastern Forest Bat / Eastern Bentwing Bat	1			
Myotis macropus* / Nyctophilus spp.	Large-footed Myotis / A long eared bat	8			
Myotis macropus*	Large-footed Myotis	1	1		
Vespadelus vulturnus	Little Forest Bat	2	2		
Low		8			
Short		29			
Total sequences		71			

*Threatened species

Table 3: List of species recorded within the study area at Mt Gilead, Anabat 2 on 10 March 2013.

Scientific name	Common name	Number of calls	Definite	Probable	Possible
Chalinolobus gouldii / Mormopterus spp.	Gould's Wattled Bat /a Freetail Bat	3			
Chalinolobus gouldii	Gould's Wattled Bat	31	31	1	2
Chalinolobus morio	Chocolate Wattled Bat	1	1		
Falsistrellus tasmaniensis*	Eastern falsistrelle	1	1		
Falsistrellus tasmaniensis* / Scoteanax rueppellii* / Scotorepens orion	Eastern falsistrelle / Greater Broad-nosed Bat / Eastern Broad- nosed Bat	1			
Mormopterus norfolkensis*	East-coast Freetail Bat	5	3		2
Mormopterus species 2	Eastern Freetail Bat	1	1		
Myotis macropus*	Large-footed Myotis	3	2		1
Saccolaimus flaviventrus*	Yellow-bellied Sheathtail Bat	2	2		
Vespadelus vulturnus	Little Forest Bat	1	1		
Low		1			
Short		37			
Total sequences		87			

*Threatened species

Scientific name	Common name	Number of calls	Definite	Probable	Possible
Chalinolobus gouldii	Gould's Wattled Bat	25	25		
Mormopterus norfolkensis*	East-coast Freetail Bat	17	14	1	2
Mormopterus spp.	a Freetail bat	7			
Myotis macropus* / Nyctophilus spp.	Large-footed Myotis / A long eared bat	5			
Nyctophilus spp.	A long eared bat	1	1		
Scoteanax rueppellii*	Greater Broad-nosed Bat	1	1		
Tadarida australis	White-striped Freetail Bat	2	2		
Vespadelus regulus / Miniopterus schreibersii oceanensis*	Eastern Forest Bat / Eastern Bentwing Bat	1			
Low		11			
Short		37			
Total sequences		107			

*Threatened species

G Ht/Synergy/Projects/12W0LEC0/12W0LEC00037 Mt Gilead/Mt Gilead/Anabat 1/20130410/ - [Ht/Synergy/Projects/12W0LEC0/12W0LEC00037 Mt Gilead/Anabat 1/201]		_ 8 ×
C Ele Edit View Filter Iools Regord Window Help		_ 8 ×
闘 職 肺 肺, F1 F2 F3 F4 F5 F6 F7 F8 F9 10 All 🔟 ಛ ಛ @ ← → M (
Soch Myote Nycho Myo.pr Myo.pr Myo.pr Dhal.dwy Dhal.gou Dha.nig Fal.tas Under Species back Replace Save Bulli-		
sco_rue Ves_dari sco_gre sco_ori Min_aust Min_ocea lad_aust sac_tiav Hin_mega Junk Edit Save B012P		
short low Ves_vult Vesp Mrn_a_pr Nyto_po min_o_po Sco_bals Ves_trou VeCm Load Save B009-		
Chal_mor Mor_nor Mor_sp4 Sacc_Ba Chal_pic Morm_sp3 Ves_regu Morm_sp2 Ves_puni MormApp Ves_regu SaveAs Save Bull-		
95k-	Param Mode	Value Units legacy
90k	- Mode	
95k	Ν	17
80k	Fo	31.34 kHz
75k	Sc Dur	33.52 OPS 4.32 ms
708	Dur	4.32 MS
	Fmax	40.37 kHz
655	- Fmin Fmean	31.07 kHz 33.28 kHz
60		
55k	Ntbc TBC	16 113.74 ms
	Fknee	32.91 kHz
	Tknee	1.80 ms
	Qk	6.68 %
	S1	361.88 OPS
304	To Qual	3.98 ms 0.35 %
	Qua	0.55 %
206-		
15k		
10		
5k-		
secs 0.00 0.02 0.04 0.06 0.08 0.10 0.12 0.14 0.16 0.18 0.20 0.22 0.24 0.26 0.28	Scan	Choose File Save
Tape CF 10938 Date Loc Datua		
Species Chalgou Spec 6500000615185704 Lat Lon		
Notes [V3013g Alt n		
Div: 8 Filetime: 20130410 2101 33 N points displayed: 628 Drawtime: 0.000 s Filter: H1/Personal1V/Rer E5.abf 0.		.1kHz st= 0

Figure 1: Call profile for *Chalinolobus gouldii* recorded at Mt Gilead at 21:01 on 10 April 2013.

Ht/Synergy/Projects/12W0LEC0/12W0LEC00037 Mt Gilead/Anabat 2/20130410/ - [Ht/Synergy/Projects/12W0LEC0/12W0LEC00037 Mt Gilead/Anabat 2/201]		_ 6 2
Fee Eak Year Filter Tools Regard Window Help		_6)
離時時 HV F1 F2 F3 F4 F5 F6 F7 F8 F9 10 All (4) 年 ② ← → M ↔ →		
Soct Myotis Nyoto MyoNyoto Myo_pr Myo_po Chal_dwy Chal_gou Cha.nig Fal_tas // A Bruns Species_back Replace Save Buffi-		
ico_rue Ves_dari Sco_gre Sco_on Min_aust Min_ocea lad_aust Sac_flav Hin_mega Junk Edit Save But24		
short low Ves_vult Vesp Min_a-pr Nyto_po min_o_po Sco_bals Ves_trou VeCm Load Save 8/#3- hal_mort Mor_nor Morm_sp4 Sacc_fla Chal_pic Morm_sp3 Ves_regu Morm_sp2 Ves_puni Morm4po Clear SaveAs Save 8/#4-		
artina meter munichel and han benefier munichel technin munichel i and han benefieren.	Param	Value Units
5k	Mode	legacy
0k	M	
5k	- ["]	
0k	Fo	50.77 kHz 41.92 OPS
\$k	Dur	
0k	Fmax	
5k	Emin	50.03 kHz 52.54 kHz
	Fmean	
	Ntbc TBC	8 92.99 ms
0k- ' % % % % %	_	
5k	Fknee Tknee	53.97 kHz 0.64 ms
08	Qk	2.21 %
5k	S1	151.30 OPS
0k	To	
5k	Qual	
52		
5k		
$c_{0,00}^{cs}$ 0.02 0.04 0.06 0.08 0.10 0.12 0.14 0.16 0.18 0.20 0.22 0.24 0.26 0.22	Scan	Choose File Save
pe 50 82243 Date Loc Datus		
secied Chalmorpo Spec SD1 Hod1 Lon		
tes V4056g Loni		
18 Fletime: 20130411 0311 45 N points displayed: 414 Drawtime: 0.016 s		
	0.000 000s 48.	7l.Lin et 0

Figure 2: Call profile for *Chalinolobus morio* recorded at Mt Gilead at 03:11 on 11 April 2013.

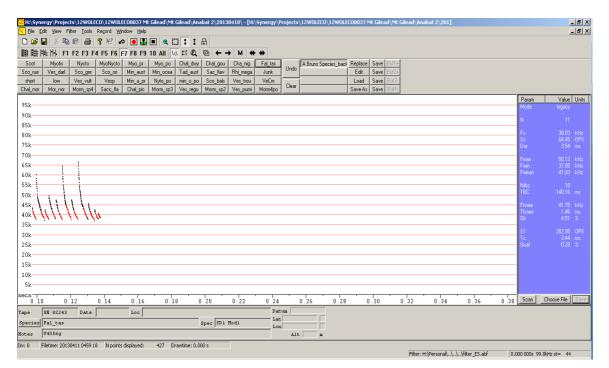


Figure 3: Possible call profile for Falsistrellus tasmaniensis recorded at Mt Gilead at 04:59 on 11 April 2013.

🚾 Ht/Synergy/Projects/12WOLECO/12WOLECO0037 Mt Gileadi/Mt Gileadi/Anabat 1/20130410/ - [Ht/Synergy/Projects/12WOLECO/12WOLECO0037 Mt Gileadi/Mt Gileadi/Mnabat 1/201]	<u>_8×</u>
<u> </u>	_ 8 ×
闘 職 肺; 竹, F1 F2 F3 F4 F5 F6 F7 F8 F9 10 All 🕡 共 🖏 🐵 ← → M 🗰	
Scot Myotis Nyoto Myoty Myoty Myoty Myoto Myoty Myoto Challowy Challogu Challow Challogu Challow Chall	
Sco_rue Ves_dari Sco_gre Sco_ori Min_aust Min_ocea Tad_aust Sac_flav Hih_mega Junk Edit Save But24	
short low Ves.vult Ves.p. Min.a.gr. Nyto_po min_o_po Socials Ves.tou VeCm Load Save 90/3-	
Chal_mor Mor_nor Morm_sp4 Sacc_Ra Chal_pic Morm_sp3 Ves_regu Morm_sp2 Ves_puni Morm_sp2 Sacc_Ra Save Bul4-	
95k	Param Value Units Mode legacy
902	
852	N 8
802	Fc 45.15 kHz
754	Sc 19.69 OPS Dur 4.46 ms
708-	
652	Fmax 48.84 kHz Fmin 44.96 kHz
608-	Fmean 46.01 kHz
556	Ntbc 7
	TBC 161.11 ms
	Fknee 46.28 kHz
	Tknee 1.08 ms
35k	Qk 1.80 %
	S1 113.60 OPS
256	Tc 3.85 ms Qual 0.37 %
208	
Sk-	
secsi	0.28 Scan Choose File Save
Tape CF 10938 Date Loc Datus	
Species Hin_ocea Spec 650000068585970 Lon	
Notes V3019g Alt n	
Div: 8 Filetime: 20130410 1842 40 N points displayed: 416 Drawtime: 0.000 s	
Filter: H:\Personal \\./http://ES.a	bf 0.000 000s 99.8kHz st= 0

Figure 4: Possible call profile for *Miniopterus schreibersii oceanensis* recorded at Mt Gilead at 18:42 on 10 April 2013.

🥰 Ht/Synergy/Projects/12W0LEC0/12W0LEC00037 Mt Gilead/Mt Gilead/Anabat 1/20130410/ - [Ht/Synergy/Projects/12W0LEC0/12W0LEC00037 Mt Gilead/Mt Gilead/Anabat 1/201]		_ 8 ×
🔽 Elle Edit View Filter Tools Regord Window Help		_ 8 ×
		1
III 腓 腓 胩 F1 F2 F3 F4 F5 F6 F7 F8 F9 10 All આ 共 & 😨 ← → M 🗰		
Scot Myotis Nycto MyoNycto Myo_pr Myo_po Chal_dwy Chal_gou Cha_nig Fal_tas A Bruns Species_back Replace Save Bufly		
Sco_tue Ves_dal Sco_gre Sco_ori Min_eut Min_ocea Tad_aut Sao_flav Rhi_mega Junk Undo Edit Save Bullz-		
short low Ves. wit Ves. Min.a.g. Nyto.po min.o.po Sco.bal Ves. tou Vec. Load Save BUS		
Chal_mor Mor_nor Morm_sp4 Sacc_fla Chal_pic Morm_sp3 Ves_repu Morm_sp2 Ves_puni Morm4po Char Save As Save Buf4-		
95k-	Param	Value Units
90k	mode	
55k 	N	10
80k	Fo	28.90 kHz
75k	Sc Dur	8.59 OPS 3.71 ms
70k		
	Fmax Emin	29.55 kHz 28.78 kHz
50x 50k	Fmean	29.16 kHz
55k	Ntbc	9
Sok	TBC	97.79 ms
45k	Fknee	29.27 kHz
40k	Tknee Ok	0.51 ms 0.17 %
35k		25.88 OPS
30k	S1 To	3.48 ms
25k	Qual	0.22 %
20k		
15X		
10x 5k		
secs	0.28 Scan	Choose File Save
Tape C7 10938 Date Loc Datus		
Species Horm_sp2pr Spec 650000006ESEBF04 Lon		
Notes V3019g Alt n		
Div: 8 Filetime: 20130410 1830 02 N points displayed: 280 Drawtime: 0.016 s Filter: Ht/Personall1Vitker E5	يابغ	

Figure 5: Probable call profile for *Mormopterus species 2* recorded at Mt Gilead at 18:30 on 10 April 2013.

kt/Synergy/Projects/12W0LEC0/12W0LEC00037 Mt Gilead/Anabat 1/20130410/ - [lt/Synergy/Projects/12W0LEC0/12W0LEC0037 Mt Gilead/Mt Gilead/Anabat 1/201]		_ 6 >
Ele Edit View Filter Iools Regord Window Help		_ 5 >
🗅 🖨 🖩 🖇 ங 🗐 🤌 😥 🖉 🗶 📵 🌒 🛄 其 🙏		
圖 睢 枏 H F1 F2 F3 F4 F5 F6 F7 F8 F9 10 All 👊 \$\$ 爻 🐵 ← → M ◆ ↔		
Soct Myots Nyoto Myotyeto Myo_pr Myo_po Chal_dwy Chal_gou Cha_nig Fal_tas Undo		
sco_rue Ves_dari Sco_gre Sco_ri Min_aust Min_ocea lad_aust Sac_tlav Hin_mega Junk Edit Save Bur2/		
short low Ves_vult Vesp Min_a_pr Nyto_po min_o_po Sco_bals Ves_trou VeCm Load Save Bull3- 2hal.mor Morr.mor Morm.sp4 Sacc fla Chal.pic Morm.sp3 Ves.regu Morm.sp2 Ves.puni Morm4po Clear Save As Save Bull4-		
hal_mor Morm_pr4 Sacc_Ra Chal_pic Morm_sp3 Ves_regu Morm_sp2 Ves_pumi Morm4po Cocc Save As Save Buld-		
95k	Param	Value Units legacy
90k		
35k	N	
30k	Fo	33.19 kHz
75k	Sc Dur	
70	_	
55k	Fmax Fmin	33.98 kHz 32.73 kHz
50k-	Fmean	
55k	Ntbo	
50k	TBC	
15k	Fknee	
10k	Tknee Ok	0.59 ms 0.63 %
35k	QK	
and the second of the second o	S1 To	
25k	Qual	0.25 %
20k-		
15k-		
10k		
5k		
<u>0.00 0.02 0.04 0.06 0.08 0.10 0.12 0.14 0.16 0.18 0.20 0.22 0.24 0.26 0.</u>	28 Scan Ch	noose File Save
ape CF 10938 Date Loc Detun		
pecial Mor_nor Spec 650000006353BF04 Lac Lac		
tes V3019g bin Alt a		
7:8 Filetime: 20130410 1933 18 N points dsplayed: 1038 Drawtime: 0.000 s		

Figure 6: Call profile for *Mormopterus norfolkensis* recorded at Mt Gilead at 19:33 on 10 April 2013.

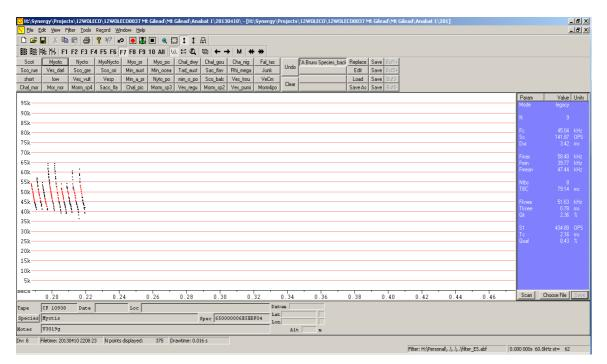


Figure 7: Call profile for *Myotis macropus* recorded at Mt Gilead at 22:08 on 10 April 2013.

🔀 H>Synergy\Projects\12W0LEC0\12W0LEC0037 Mt Gilead\Mt Gilead\Anabat 2\20130411\ - [Ht\Synergy\Projects\12W0LEC0017 Mt Gilead\Mt Gilead\Mt Gilead\Anabat 2\201]	_ <u>8</u> ×
<u>S</u> Elle Edit View Filter Icols Regord Window Help	_ 8 ×
離 腓 ḥ 뉴 F1 F2 F3 F4 F5 F6 F7 F8 F9 10 All W # ② ← → M ◆ →	
Scot Myolis Nyolo MyoNyoto MyoLyr MyoLyo Chal,dwy Chal.gou Chal,rig Fal.te Urde ABrurs Species, back Replace Save Buffy	
Sco_rue Ves_dari Sco_gre Sco_on Min_aust Min_ocea lad_aust Sac_itav Hhi_mega Junk Edit Save Bot2+	
short low Ves_vult Vesp Min_a_pr Nyo_po min_o_po Soo_bals Ves_trou VeCm Load Save Bur3-	
Chal_mor Mor_nor Mor_sp4 Sacc_Ba Chal_pic Morm_sp3 Ve_regu Morm_sp2 Ves_puni Morm4po Ves Save As Save Bul4	
95k	Param Value Units Mode legacy
90k	
854	N 8
80k	Fc 41.26 kHz
75k	Sc 111.02 OPS Dur 3.49 ms
70k	Fmax 53.58 kHz
652	Fmin 39.65 kHz
60k	Fmean 45.46 kHz
55k	Ntbc 7
Sok ii i i	TBC 122.10 ms
45k \$ 11 1 1 1 1 1 1 1 1 1 1 1 1 1 1 1 1 1	Fknee 48.86 kHz
40k 4 4 4 4 4 4	Tknee 0.69 ms Ok 2.01 %
35k	
30k	S1 283.78 OPS To 2.90 ms
25k	Qual 0.30 %
20k	
15k	—
10k	_
5k	_
secsi	8 Scan Choose File Save
	8 orgin choose life 2846
Tape of other and and	
Species Hycto Spec SD1 Mod1 Lon	
Notes V4056g Alt n	
Div: 8 Filetime: 20130412 0526 42 N points displayed: 325 Drawtime: 0.015 s	
Filter: H:\Personal(..\)filter_ES.abf	0.459 560s 100.0kHz st= 0

Figure 8: Call profile for Nyctophilus spp. recorded at Mt Gilead at 05:26 on 12 April 2013.

🔀 Ht/Synergy/Projects/12W0LEC0/12W0LEC00037 Mt Gilead/Mt Gilead/Anabat 2/20130410/ - [Ht/Synergy/Projects/12W0LEC0/12W0LEC00037 Mt Gilead/Mt Gilead/Anabat 2/201]		_ 8 ×
🔽 Ejle Ejdit Vjew Fjiter Ijodis Regord Window Help		_ 8 ×
離離時/H, F1 F2 F3 F4 F5 F6 F7 F8 F9 10 AII 🔍 # CQ 🐵 ← → M 🗰 ↔		
Scot Myotis Nycto MyoLycto Myo_pr Myo_po Chal_dwy Chal_gou Chal_rig Fal_tes TA Bruns Species back Replace Save Buff+		
Sco_rue Ve_darl Sco_gre Sco_ori Min_aunt Min_ocea Tad_aunt Sac_llav Rhi_mega Junk Undo Edit Save Bull2-		
short low Ves_vult Ves_ Min_a_pr Nyo_po min_o_po Sco_bals Ves_trou VeCm Clear Load Save Burg		
Chal_mor Mor_nor Morm_sp4 Sacc_Ba Chal_pic Morm_sp3 Ves_regu Morm_sp2 Ves_puni Morm4po SaveAs Save As Save Bur4-		<u> </u>
95k	Param Mode	Value Units legacy
90k	-	
85k	- N	3
80k	Fo So	19.75 kHz 115.17 OPS
75k	Dur	2.34 ms
70k	Fmax	22.40 kHz
65k	Emin	18.94 kHz
60k	Fmean	20.20 kHz
55k	Ntbc	2
50k	TBC	303.17 ms
45k	Fknee	21.40 kHz
40k	Tknee Qk	0.43 ms 1.28 %
35k	S1	183.44 OPS
30k	To	1.72 ms
25k	Qual	0.47 %
20k1	-	
15k	-	
10k	-	
5k	-	
secs 0.00 0.02 0.04 0.06 0.08 0.10 0.12 0.14 0.16 0.18 0.20 0.22 0.24 0.26 0.28	Scan	Choose File Save
Tape SN 82243 Date Loc Datum		
Sneries Sacrifa Sner SDI Modi		
Notes V4056g Alt n		
Dv: 8 Filetime: 20130410 2240 59 N points displayed: 39 Drawtime: 0.000 s		
Filter: H/VPersonall		

Figure 9: Call profile for Saccolaimus flaviventrus recorded at Mt Gilead at 22:40 on 10 April 2013.

G Ht Synergy Projects 12WOLECO 12WOLECO0037 Mt Gilead (Mt Gilead (Anabat 2)20130411) - [Ht Synergy Projects 12WOLECO 12WOLECO0037 Mt Gilead (Mt Gilead (Anabat 2)201]		<u>_8×</u>
S Ele Edit Yew Filter Iools Regord Window Help		_181 ×
離離離 F1 F2 F3 F4 F5 F6 F7 F8 F9 10 AII ↓ # & 🕲 ← → M (
Scot Myote Nycto MyoChycto Myo.pr Myo.pr Chal_dwy Chal_gou Cha_nig Fal_tas Under ABruna Species_back Replace Save Suff #		
sco_rue ves_dari sco_gre sco_ori Min_aust Min_ocea i ad_aust sac_nav Hin_mega junk Edit Save Burize		
short low Ves_vult Vesp Min_a.pr Nyto_po min_o.po Sco_bals Ves_trou VeCm Load Save Bul?- Chal_mon Mor_nor Morm_sp4 Sacc_fla Chal_pic Morm_sp3 Ves_repu Morm_sp2 Ves_puni MormApo		
custing working working accine custor working working custor working accine working accine working accine and	Param	Value Units
95k	Mode	legacy
90k	N	
85k	ľ	
80k	Fc Sc	35.44 kHz 47.52 OPS
75k	Dur	5.03 ms
70k	Fmax	49.25 kHz
65k	Emin	35.35 kHz
60k	Fmean	
55k	Ntbc TBC	
50k		
45k	Fknee Tknee	38.48 kHz 2.14 ms
40k 1 1 1 1	Qk	
35k × V + × ×	S1	304.39 OPS
30k	To	
25k	Qual	
20k		
15k		
10k		
5k		
eecs	16 5.0 Scan	Choose File Save
ape SN 82243 Date Loc Datua		
Species Sco_rue Spec SD1 Mod1 Lat Lon		
lotes V4056g Alt a		
Wr: 8 Filetime: 201304111812 52 N points displayed: 250 Drawtome: 0.000 s		
Filter: H:VPersonal), (Vitter_ES.e	abf 0.000 000s 51	1.1kHz st= 63

Figure 10: Call profile for Scoteanax rueppellii recorded at Mt Gilead at 18:12 on 11 April 2013.

🔍 H:\Syr	ergy\Projec	ts\12W0LECO\1	2WOLECO0037 M	t Gilead\Mt (5ilead\Anab	at 2\20130	411\ - [H:'	\Synergy\F	rojects	12WOLECO\12WOL	ECO0037	Mt Gilead\Mt (jilead\Anab	at 2\201]				_ 8 ×
N Eile I	Edit ⊻iew F	lter <u>T</u> ools Rega	rd <u>W</u> indow <u>H</u> elp															_ 8 ×
🗋 😂	🖬 X 🖻	6 8 ?	🖗 🖍 💽 🕹	🔳 🍳 🖸	1116	4												
間間	F1	F2 F3 F4 F5	F6 F7 F8 F9	10 All 😡	t: 🔍 🖣	⊴ + →	M 🕊	*										
Scot	Myotis		Nycto Myo_pr				Cha_nig	Fal_tas	Undo	A Bruns Species_bac								
Sco_rue	Ves_darl		o_ori Min_aust	Min_ocea			Rhi_mega	Junk	Unuu		Edit	Save Buf2+						
short Chalance	low		esp Min_a_pr				Ves_trou	VeCm Morm4po	Clear		Load	Save Buf3- Save Buf4-						
Chal_mor	Mor_nor	Morm_sp4 Sa	cc_fla Chal_pic	Morm_sp3	ves_regu	Morm_sp2	Ves_pumi	Morm4pb]	5 ave As	Dave Duiter					Param	Value Units
95k-																	Mode	legacy
90k-																		
85k-																		
80k-																		14.67 kHz 82.87 DPS
75k-																		
70k-																		
65k																	Emin	14.01 kHz 15.55 kHz
60k-																		
55k-																	Ntbc TBC	15 234.23 ms
50k-																		
45k																	Fknee Tknee	15.90 kHz 1.86 ms
40k-																		
35k-																		229.08 OPS
30k-		:		:													To Qual	4.04 ms 0.30 %
25k-			11	111														
15k		1//																
10k				v ·														
5k																		
secs 0.00	0.0	2 0.04	0.06	0.08	0.1	<u> </u>	12	0.14	. 0	.16 0.18	0.	20 0.	22	0.24	0.26	0.28	Scan	Choose File Save
Tape	SN 82243	Date	Loc					Dat										
Species	Tad_aust				sı	Dec SD1 M	odl	Lat										
Notes	V4056g								Alt	n								
Div: 8	Filetime: 2013	0412 0148 34	I points displayed:	345 Dra	awtime: 0.000	s												
													Filter: H:\	Personal\\	\\filter_ES.abf	2.3	93 159s 100.	0kHz st= 0

Figure 11: Call profile for *Tadarida australis* recorded at Mt Gilead at 01:48 on 12 April 2013.

🕄 H: Synergy' Projects\12W0LEC0\12W0LEC00037 Mt Gilead\Mt Gilead\Anabat 1\20130410\ - [H:\Synergy'Projects\12W0LEC0\12W0LEC00137 Mt Gilead\Mt Gilead\Anabat 1\201]	_ 8 ×
🔽 Efe Edit Yew Filter Iools Regard Window Help	_ 5 ×
IIII	
Scot Myotis Nycto MyoNycto Myo_pr Myo_po Chal_dwy Chal_gou Cha_nig Fal_tas	
Sco_rue Ves_dail Sco_gre Sco_ori Min_auxt Min_ocea Tad_auxt Sac_Bav Rhi_mega Junk Undo Edit Save Bul2-	
short low Ves_vul Ves_vul Vesp Min_a_pr Nyto_po min_o_po Sco_bals Ves_trou VeCm Load Save But29	
Chalmor Morinor Mormisp4 Saccita Chalmor Mormisp3 Vesiegu Mormisp2 Vesigumi MormApo Lead Save Burk-	
95k	Param Value Units Mode legacy
85k-	N 32
	Fc 45.16 kHz
75k	Sc 12.86 OPS Dur 5.37 ms
70k	
65k-	Fmax 49.77 kHz Fmin 44.75 kHz
	Fmean 45.95 kHz
	Ntbc 31
	TBC 81.43 ms
Son un liter and the first the	Fknee 46.00 kHz
	Tknee 1.64 ms
35k-	Qk 2.95 %
30k-	\$1 210.05 OPS
25k	Tc 4.95 ms Qual 0.29 %
20k	
15k	_
10k-	_
5k-	_
secentrica de la companya de la company	Scan Choose File Save
Tape CF 10938 Date Loc Datum	
Species Ve_regupo Spec 650000006151BF04 Lat Lon	
Notes V3019g Alt n	
Div: 8 Filetime: 20130410 1935 57 N points displayed: 2003 Drawtime: 0.016 s	
Filter: H:\Personal\\.ifiter_ES.abf 2	.242 614s 20.7kHz st= 0

Figure 12: Call profile for Vespadelus regulus recorded at Mt Gilead at 19:35 on 10 April 2013.

G Ht Synergy Projects 12W0LEC0 12W0LEC00037 Mt Gilead Mt Gilead Anabat 1 20130411 \- [Ht/Synergy Projects 12W0LEC0 12W0LEC00037 Mt Gilead Mabat 1 201]	X
C Ele Edit View Fijter Iools Regord Window Help	_8_X
鵬 睢 腓 批 F1 F2 F3 F4 F5 F6 F7 F8 F9 10 All 👊 ♯ 🕲 ← → M 🗮 ↔	
Scot Myotis Nycto Myotip Myotip Myotip Open Challdwy Challgou Challning Falltas Undo A Bruns Species_back Replace Save Buffre	
Sco_rue Ves_dari Sco_gre Sco_ori Min_aust Min_ocea Tad_aust Sac_hav Hni_mega Junk Edit Save Burb2+	
short low <u>Ves_vult</u> Vesp Min_a_pr Nyto_po min_o_po Sco_bals Ves_trou VeCm Load Save 8/072 Chal_mor Mor_nor Morm_sp4 Sacc_fla Chal_pic Morm_sp3 Ves_regu Morm_sp2 Ves_puni Morm4po Clear SaveAs Save 8/074-	
Chal_mor Mor_nor Morm_sp4 Sacc_fia Chal_pic Morm_sp3 Ves_regu Morm_sp2 Ves_pumi Morm4po Ceca Save As Save As Save Butl+	Param Value Units
95k	Mode legacy
90k	
85k	N 5
80k	Fc 52.99 kHz Sc 66.47 OPS
75k	Dur 2.62 ms
70k	Fmax 67.29 kHz
55k	Fmin 52.71 kHz
sox, i i i	Fmean 56.25 kHz
ssk { { { { { { { { { { { { { { { } } } }	Ntbc 4
50k	TBC 77.82 ms
45k	Fknee 56.78 kHz
10k-	Tknee 0.88 ms 0k 6.00 %
35k	
30k	S1 698.30 OPS To 2.42 ms
254	Qual 0.32 %
20k	
15k	
10k	
5k	
BCSF	0.26 0.28 Scan Choose File Save
	0.20 0.20 1001 01000110 0010
pecies Ves_vultpr Spec 650000006ESEBF04 Lon	
otes V3019g Alt a	
iv: 8 Filetime: 20130412 0404 47 N points displayed: 189 Drawtime: 0.015 s	
Fiter: Hti/Personal()	(hiter_ES.ab)

Figure 13: Call profile for Vespadelus vulturnus recorded at Mt Gilead at 04:04 on 12 April 2013.

References

Law, B. S., Anderson, J., and Chidel, M. (1999). 'Bat communities in a fragmented forest landscape on the south-west slopes of New South Wales, Australia.' *Biological Conservation 88, 333-345*.

Lloyd, A.M., Law, B.S., and Goldingay, R. (2006) 'Bat activity on riparian zones and upper slopes in Australian timber production forests and the effectiveness of riparian buffers.' *Biological Conservation 129, 207-220*.

McKenzie, N. L., Stuart, A. N., and Bullen, R. D. (2002). 'Foraging ecology and organisation of a desert bat fauna.' *Australian Journal of Zoology 50, 529-548.*

Mills, D. J., Norton, T. W., Parnaby, H. E., Cunningham, R. B., and Nix, H. A. (1996). 'Designing surveys for microchiropteran bats in complex forest landscapes - a pilot study from south-east Australia.' Special issue: *Conservation of biological diversity in temperate and boreal forest ecosystems 85, 149-161.*

Parnaby, H. (1992). An interim guide to identification of insectivorous bats of south-eastern Australia. Technical Reports of the Australian Museum Number 8.

Pennay, M., Law, B., and Rhinhold, L. (2004). *Bat calls of New South Wales: Region based guide to echolocation calls of Microchiropteran bats.* NSW Department of Environment and Conservation, Hurstville.

Reinhold, L., Law, B., Ford, G., and Pennay, M. *Key to the bat calls of south-east Queensland and north-east New South Wales. 2001.* Queensland, DNR.

Appendix J: Transect/plot data

Vegetation Zone 1: Forest Red Gum – Rough-barked Apple grassy woodland on alluvial flats of the Cumberland Plain, Sydney Basin Bioregion - Low (Sparse)

Plot Name	NPS	NOS	NMS	NGCG	NGCS	NGCO	EPC	NTH	OR	FL	Easting	Northing	Zone
A01	5	2	0	2	0	0	60	0	0	61	295459	6222898	56

Vegetation Zone 2: Grey Box - Forest Red Gum grassy woodland on flats of the Cumberland Plain, Sydney Basin Bioregion – Moderate to good (Olive)

Plot Name	NPS	NOS	NMS	NGCG	NGCS	NGCO	EPC	NTH	OR	FL	Easting	Northing	Zone
B01	18	9.5	0	16	0	14	55.5	1	0	25	295526	6222778	56
B02	17	5.5	0	26	0	12	62.5	1	0	35	295646	6222853	56

Vegetation Zone 3: Grey Box - Forest Red Gum grassy woodland on flats of the Cumberland Plain, Sydney Basin Bioregion - Low (Native)

Plot Name	NPS	NOS	NMS	NGCG	NGCS	NGCO	EPC	NTH	OR	FL	Easting	Northing	Zone
D01	18	8	0	74	0	2	4	0	0.67	4	296243	6222510	56
D02	15	7	0	50	0	12	8	0	0.67	0	296373	6222494	56

Vegetation Zone 4: Grey Box - Forest Red Gum grassy woodland on flats of the Cumberland Plain, Sydney Basin Bioregion - Low (Scattered paddock trees)

Plot Name	NPS	NOS	NMS	NGCG	NGCS	NGCO	EPC	NTH	OR	FL	Easting	Northing	Zone
B1_2013	10	9	0	2	0	2	100	1	0	1	295607	6222033	56
C2_2013	4	0	0	22	0	2	98	1	0	8	296265	6222382	56

Vegetation Zone 5: Narrow-leaved Ironbark - Broad-leaved Ironbark - Grey Gum open forest of the edges of the Cumberland Plain, Sydney Basin Bioregion – Moderate to good (Good North)

Plot Name	NPS	NOS	NMS	NGCG	NGCS	NGCO	EPC	NTH	OR	FL	Easting	Northing	Zone
D1_2013	27	20.5	7	89	14	40	4	4	1	5	295999	6221958	56

Vegetation Zone 6: Narrow-leaved Ironbark - Broad-leaved Ironbark - Grey Gum open forest of the edges of the Cumberland Plain, Sydney Basin Bioregion - Moderate to good (Thinned South)

Plot Name	NPS	NOS	NMS	NGCG	NGCS	NGCO	EPC	NTH	OR	FL	Easting	Northing	Zone
F3_2013	37	6.6	0.7	84	0	4	18	0	0.5	9	295888	6222040	56

Vegetation Zone 7: Narrow-leaved Ironbark - Broad-leaved Ironbark - Grey Gum open forest of the edges of the Cumberland Plain, Sydney Basin Bioregion - Moderate to good (Thinned North)

Plot Name	NPS	NOS	NMS	NGCG	NGCS	NGCO	EPC	NTH	OR	FL	Easting	Northing	Zone
F2_2013	32	10.4	8.9	84	4	12	40	0	0.67	1	295863	6221847	56

Vegetation Zone 8: Narrow-leaved Ironbark - Broad-leaved Ironbark - Grey Gum open forest of the edges of the Cumberland Plain, Sydney Basin Bioregion - Low (Good South)

Plot Name	NPS	NOS	NMS	NGCG	NGCS	NGCO	EPC	NTH	OR	FL	Easting	Northing	Zone
F1_2013	29	20.2	1	74	0	12	28	0	0	3	295988	6221720	56

Vegetation Zone 9: Narrow-leaved Ironbark - Broad-leaved Ironbark - Grey Gum open forest of the edges of the Cumberland Plain, Sydney Basin Bioregion - Low (Native)

Plot Name	NPS	NOS	NMS	NGCG	NGCS	NGCO	EPC	NTH	OR	FL	Easting	Northing	Zone
G01	17	6	0	46	0	6	24	0	1	0	295495	6221652	56
H01 2016	21	0.3	0	32	0	6	64	0	1	0	296294	6200532	56
H02 2016	25	9.7	0	46	0	10	32	0	1	0	296309	6221057	56

Vegetation Zone 10: Narrow-leaved Ironbark - Broad-leaved Ironbark - Grey Gum open forest of the edges of the Cumberland Plain, Sydney Basin Bioregion - Low (Exotic)

Plot Name	NPS	NOS	NMS	NGCG	NGCS	NGCO	EPC	NTH	OR	FL	Easting	Northing	Zone
E01	14	19	0.5	0	0	2	66	1	0	32	295824	6221042	56
E02	17	7	0	10	0	0	68	1	0	25	295767	6221229	56
E03	13	4	0	42	0	0	44	0	0	6	295604	6221477	56

Vegetation Zone 11: Narrow-leaved Ironbark - Broad-leaved Ironbark - Grey Gum open forest of the edges of the Cumberland Plain, Sydney Basin Bioregion - Low (Scattered paddock trees)

Plot Name	NPS	NOS	NMS	NGCG	NGCS	NGCO	EPC	NTH	OR	FL	Easting	Northing	Zone
A1_2013	5	13	0	0	0	2	100	1	0	0	296126	6220624	56
A5 2016	4	17.5	0	0	0	6	68	1	0	0	296220	6220382	56
A6 2016	5	0.1	0	4	0	8	88	0	0	0	296183	6222165	56

Appendix K: Macarthur Onslow – Mt Gilead Biobank Site Credit Assessment Report

BioBanking credit report



Office of Environment & Heritage

This report identifies the number and	type of credits required at a BIOBANK SITE	
Date of report: 16/01/2018	Time: 2:53:20PM	Calculator version: v4.0
Biobank details		
Proposal ID:	0156/2015/1813B	
Proposal name:	Macarthur-Onslow Mt Gilead Biobank Site	
Proposal address:	901 Appin Road Gilead NSW 2560	
Proponent name:	Mt Gilead Pty Ltd	
Proponent address:	C/- Nexia Australia Level 16, 1 Market Street Syd	Iney NSW 2000
Proponent phone:	0400 483 141	
Assessor name:	Enhua Lee	
Assessor address:	Greater Sydney Branch Parramatta NSW 2150	
Assessor phone:	9585 6302	
Assessor accreditation:	176	

Additional information required for approval:

Use of local benchmark

- Narrow-leaved Ironbark Broad-leaved Ironbark Grey Gum open forest of the edges of the Cumberland Plain, Sydney Basin Bioregion
- Narrow-leaved Ironbark Broad-leaved Ironbark Grey Gum open forest of the edges of the Cumberland Plain, Sydney Basin Bioregion
- Narrow-leaved Ironbark Broad-leaved Ironbark Grey Gum open forest of the edges of the Cumberland Plain, Sydney Basin Bioregion



Expert report...

Request for additional gain in site value

Ecosystem credits summary

Plant Community type	Area (ha)	Credits created
Narrow-leaved Ironbark - Broad-leaved Ironbark - Grey Gum open forest of the edges of the Cumberland Plain, Sydney Basin Bioregion	11.98	120.00
Total	11.98	120

Credit profiles

1. Narrow-leaved Ironbark - Broad-leaved Ironbark - Grey Gum open forest of the edges of the
Cumberland Plain, Sydney Basin Bioregion, (HN556)

Number of ecosystem credits created	89
IBRA sub-region	Cumberland - Hawkesbury/Nepean

2. Narrow-leaved Ironbark - Broad-leaved Ironbark - Grey Gum open forest of the edges of the Cumberland Plain, Sydney Basin Bioregion, (HN556)

Number of ecosystem credits created	31
IBRA sub-region	Cumberland - Hawkesbury/Nepean

Species credits summary

Common name	Scientific name	Extent of impact Ha or individuals	Number of species credits created
Koala	Phascolarctos cinereus	11.98	85

Additional management actions

Additional management actions are required for:

Vegetation type or threatened species	Management action details
Koala	Exclude miscellaneous feral species
Koala	Slashing
Narrow-leaved Ironbark - Broad-leaved Ironbark - Grey Gum open forest of the edges of the Cumberland Plain, Sydney Basin Bioregion	Exclude commercial apiaries
Narrow-leaved Ironbark - Broad-leaved Ironbark - Grey Gum open forest of the edges of the Cumberland Plain, Sydney Basin Bioregion	Exclude miscellaneous feral species
Narrow-leaved Ironbark - Broad-leaved Ironbark - Grey Gum open forest of the edges of the Cumberland Plain, Sydney Basin Bioregion	Feral and/or over-abundant native herbivore control
Narrow-leaved Ironbark - Broad-leaved Ironbark - Grey Gum open forest of the edges of the Cumberland Plain, Sydney Basin Bioregion	Fox control
Narrow-leaved Ironbark - Broad-leaved Ironbark - Grey Gum open forest of the edges of the Cumberland Plain, Sydney Basin Bioregion	Slashing

Appendix L: Noorumba – Mt Gilead Biobank Site Credit Assessment Report

BioBanking credit report



Office of Environment & Heritage

This report identifies the number and type of credits required at a BIOBANK SITE Date of report: 20/04/2018 Time: 11:45:26AM Calculator version: v4.0 **Biobank details** 0156/2015/1820B Proposal ID: Proposal name: Noorumba-Mt Gilead Biobank Site 901 Appin Road Gilead NSW 2560 Proposal address: Proponent name: Mt Gilead Pty Ltd Proponent address: C/- Nexia Australia Level 16, 1 Market Street Sydney NSW 2000 0400 483 141 **Proponent phone:** Assessor name: Enhua Lee Greater Sydney Branch Parramatta NSW 2150 Assessor address: 9585 6302 Assessor phone:

176

Additional information required for approval:

Use of local benchmark

Assessor accreditation:

- Grey Box Forest Red Gum grassy woodland on flats of the Cumberland Plain, Sydney Basin Bioregion
- Grey Box Forest Red Gum grassy woodland on flats of the Cumberland Plain, Sydney Basin Bioregion
- Grey Box Forest Red Gum grassy woodland on flats of the Cumberland Plain, Sydney Basin Bioregion

Expert report...

Request for additional gain in site value

Ecosystem credits summary

Plant Community type	Area (ha)	Credits created
Forest Red Gum - Rough-barked Apple grassy woodland on alluvial flats of the Cumberland Plain, Sydney Basin Bioregion	0.44	4.00
Grey Box - Forest Red Gum grassy woodland on flats of the Cumberland Plain, Sydney Basin Bioregion	6.27	74.00
Total	6.71	78

Credit profiles

1. Forest Red Gum - Rough-barked Apple grassy woodland on alluvial flats of the Cumberland Plain, Sydney Basin Bioregion, (HN526)

Number of ecosystem credits created	4
IBRA sub-region	Cumberland - Hawkesbury/Nepean
2. Grey Box - Forest Red Gum grassy woodlan Bloregion, (HN528)	d on flats of the Cumberland Plain, Sydney Basin
Number of ecosystem credits created	57
IBRA sub-region	Cumberland - Hawkesbury/Nepean
3. Grey Box - Forest Red Gum grassy woodlan Bioregion, (HN528)	d on flats of the Cumberland Plain, Sydney Basin
Number of ecosystem credits created	17
IBRA sub-region	Cumberland - Hawkesbury/Nepean

Species credits summary

Common name	Scientific name	Extent of impact Ha or individuals	Number of species credits created
Koala	Phascolarctos cinereus	6.71	48

Additional management actions

Additional management actions are required for:

Vegetation type or threatened species	Management action details
Forest Red Gum - Rough-barked Apple grassy woodland on alluvial flats of the Cumberland Plain, Sydney Basin Bioregion	Exclude commercial apiaries
Forest Red Gum - Rough-barked Apple grassy woodland on alluvial flats of the Cumberland Plain, Sydney Basin Bioregion	Exclude miscellaneous feral species
Forest Red Gum - Rough-barked Apple grassy woodland on alluvial flats of the Cumberland Plain, Sydney Basin Bioregion	Feral and/or over-abundant native herbivore control
Forest Red Gum - Rough-barked Apple grassy woodland on alluvial flats of the Cumberland Plain, Sydney Basin Bioregion	Fox control
Forest Red Gum - Rough-barked Apple grassy woodland on alluvial flats of the Cumberland Plain, Sydney Basin Bioregion	Slashing
Grey Box - Forest Red Gum grassy woodland on flats of the Cumberland Plain, Sydney Basin Bioregion	Exclude commercial apiaries
Grey Box - Forest Red Gum grassy woodland on flats of the Cumberland Plain, Sydney Basin Bioregion	Exclude miscellaneous feral species
Grey Box - Forest Red Gum grassy woodland on flats of the Cumberland Plain, Sydney Basin Bioregion	Feral and/or over-abundant native herbivore control
Grey Box - Forest Red Gum grassy woodland on flats of the Cumberland Plain, Sydney Basin Bioregion	Fox control
Grey Box - Forest Red Gum grassy woodland on flats of the Cumberland Plain, Sydney Basin Bioregion	Slashing
Koala	Exclude miscellaneous feral species
Koala	Slashing



HEAD OFFICE

Suite 4, Level 1 2-4 Merton Street Sutherland NSW 2232 T 02 8536 8600 F 02 9542 5622

CANBERRA

Level 2 11 London Circuit Canberra ACT 2601 T 02 6103 0145 F 02 6103 0148

COFFS HARBOUR

35 Orlando Street Coffs Harbour Jetty NSW 2450 T 02 6651 5484 F 02 6651 6890

PERTH

Suite 1 & 2 49 Ord Street West Perth WA 6005 T 08 9227 1070 F 08 9322 1358

DARWIN

16/56 Marina Boulevard Cullen Bay NT 0820 T 08 8989 5601

SYDNEY

Level 6 299 Sussex Street Sydney NSW 2000 T 02 8536 8650 F 02 9264 0717

NEWCASTLE

Suites 28 & 29, Level 7 19 Bolton Street Newcastle NSW 2300 T 02 4910 0125 F 02 4910 0126

ARMIDALE

92 Taylor Street Armidale NSW 2350 T 02 8081 2681 F 02 6772 1279

WOLLONGONG

Suite 204, Level 2 62 Moore Street Austinmer NSW 2515 T 02 4201 2200 F 02 4268 4361

BRISBANE PO Box 1422 Fortitude Valley QLD 4006 T 0400 494 366

ST GEORGES BASIN

8/128 Island Point Road St Georges Basin NSW 2540 T 02 4443 5555 F 02 4443 6655

NAROOMA

5/20 Canty Street Narooma NSW 2546 T 02 4476 1151 F 02 4476 1161

MUDGEE

Unit 1, Level 1 79 Market Street Mudgee NSW 2850 T 02 4302 1230 F 02 6372 9230

GOSFORD

Suite 5, Baker One 1-5 Baker Street Gosford NSW 2250 T 02 4302 1220 F 02 4322 2897

1300 646 131 www.ecoaus.com.au